Integrated Development Plan 2022/2023



Office of the Municipal Manager

|319Stateway

Strategic Support

Services

P O Box 708

Welkom

9460

Tel: 057 391 3100

Email: mm@matjhabeng.co.za

Contents

Executive Mayor's Foreword1			
Municipal Manager's Overview2			
1. Section A-Executive Summary			
1.1 Intro	duction3		
1.2 Key F	Performance Areas		
1.3 Strat	egic Objectives		
1.3.1	Constitution of the Republic of South Africa, Act No. 108 of 1996		
1.3.2	Local Government: Municipal Finance Management Act, No. 56 of 2003, and Regulations 4		
1.3.3	Local Government: Municipal Systems Act, No. 32 of 2000		
1.3.4	Local Government: Municipal Planning and Performance Management Regulations, 20015		
1.3.5 dired	Local Government: Municipal Performance Regulations for Municipal Managers and Managers tlyaccountable to Municipal Managers, 2006		
1.3.6	Local Government: Municipal Structures Amended Act, No. 3 of 20215		
1.3.7.	Intergovernmental Relations Framework Act, No. 13 of 20055		
1.3.8.	White Paper on Service Delivery5		
1.3.9 Mu	ınicipal Property Rates Act 6 of 20046		
	ntegrated Development Plan within Context of Global, Regional, National Provincial and District ning6		
1.4.1.1	Global Perspective6		
1.4.1.2	Sustainable Development Goals 6		
1.5 Regio	onal Perspective7		
1.5.1 Afr	rica Strategy 20637		
1.5.2	National Perspective		
1.5.2.1. S	State of the Nation Address 20227		
1.5.2.2	National Development Plan, Vision 20307		
1.5.2.3	Government Outcomes		
1.5.2.4 N	National Spatial Development Perspective8		
1.5.2.5	Local Government Back to Basics Principles8		
1.5.3	1.5.3 Provincial Perspective9		
1.5.3.1 State of the Province Address			
1.5.3.2	Free State Growth and Development Strategy9		
2. Section B-Research, Information Collection and Analysis			
2.1 Intro	2.1 Introduction		
2.1 Demographics			
2.1.1	2.1.1 Population, household, household size, area, and population density11		
2.1.2	Population Composition		

2.1.3	Population Groups	13
2.1.4	Functional Age Groups	13
2.2 Labo	ur Market	15
2.3 Level	s of Education	17
2.4 Level	s of Service	18
2.5 Sanit	ation	19
2.6 Road	and Transportation	26
2.7 Electi	ricity and Energy	26
2.8.1	Household Energy/ Fuel Sources	27
2.9 Wast	e Management	27
2.9.1	Refuse Removal	28
2.10 Hou	sing and Human Settlements	28
2.11 Reci	reational Services	29
2.12 Cem	netery and Memorials	29
2.13 Ed	conomy structure and performance	30
2.13.1	Sectoral composition of the economy	31
2.13.2	Tress Index	31
2.13.3	Location Quotient	32
2.13.4	Economic Performance	32
2.13.5	Gross Domestic Product	33
2.13.6	Gross Value Add per Region per capita	34
2.14 Ed	ducational facilities	35
2.15 Le	evel of Governance	35
2.15.1	The Speaker of Council	38
2.15.2	The Chief Whip of Council	38
2.15.3	Chairperson of Chairpersons	39
2.15.4	Chairpersons of Section 80 Portfolio Committees	39
2.15.5	Multi-party Whipery	39
2.15.6	Administrative Structure	40
2.16.6.1	Powers and Functions	40
2.16.6.2	Employment Equity Plans	40
2.16.6.3	Skills Development Plan	40
2.16.6.4	Stakeholders Consultations	40
2.16.6.5	Cosolidated Community Priorities	43
2.16.6.6	Community priorities for 2022/2023 financial year per Ward	44
3 Section	on C-Vision, Objectives and Strategies	73
3.1 Our \	/ision	73
3.3 May	oral Strategic Priorities	73

3.4 SWOT Analysis	74
3.6 Back to Basics	76
3.7 Integrated Development Plan Development Process Plan	76
3.8 Integrated Development Plan and Budget Timetable	77
3.9 Key Performance Areas, Objectives, Strategies and Key Performance Indicators	79
3.11 Medium-Term Revenue and Expenditure Framework	. 101
4.1 Introduction	. 102
4.2 Infrastructure Investment/ Capital 2022-2025	. 103
4.6 Mining Houses Projects	. 160
4.7 Lejweleputswa District Municipality Projects	. 162
5.1 Matjhabeng In Spatial Context	. 163
5.2 Policy Alignment	. 163
5.3 Situation Analysis	. 163
5.3.1 Socio Economic	. 163
5.3.2 Built Environment	. 164
5.3.3 Bio-Physical	. 164
5.4 Key Issues	. 164
5.5 Spatial Development Strategy	. 165
5.6 Spatial Development Framework	. 166
5.6.1 Bio Physical Framework	. 166
5.6.2 Built Environment Framework	. 167
5.6.3 Socio Economic Framework	. 167
5.7 Land Use Management Guidelines	. 168
5.8 Implementation Plan	. 168
6. Section F-Financial Strategy	. 169
6.1 Introduction	. 169
6.2. Medium-Term Revenue and Expenditure Framework (Mtref)	. 169
6.3 Budget Assumptions	. 169
6.4 Operating Revenue Framework	. 170
6.4.1 Property Rates	. 171
6.4.2 Service charges	. 171
6.4.3 Operational Transfers and Grant receipts	. 172
6.4.4 Other Revenue Sources	. 172
6.4.5 Gains on disposal of PPE	. 172
6.5 Proposed Tariff Increases	. 172
6.6 Operating Expenditure Framework	. 173
6.6.1Employee Related Cost & Councillor Remuneration	. 174
6.6.2 Bulk Purchases	. 174

6.6.3Water Inventory	. 174	
6.6.4 Contracted Services	. 174	
6.6.5 Other Expenditure	. 174	
6.6.7 Repairs and Maintenance	. 175	
6.7 Capital Budget	. 175	
6.8 Financial Resources for Capital Projects and Operating Expenditure	. 175	
6.9 Financial Strategy	. 175	
6.10 Budget Funding Plan	. 175	
6.11 Revenue Raising Strategy	. 176	
6.12 Asset Management Strategy	. 176	
6.13 Financial Management Strategy	. 176	
7 Section G- Institutional Capacity and Performance Management System	. 177	
7.2 Legislative Framework for Performance Management	.178	
7.2.1 Municipal Systems Act, 2000 (Act 32 of 2000)	.178	
7.2.2 Municipal Planning and Performance Management Regulations, 2001(MPPMR)	.178	
7.2.3 Municipal Finance Management Act, 2003 (Act 56 of 2003)	.178	
7.2.4 Local Government: Municipal Performance Regulations for Municipal Managers and Managers Directly Accountable to Municipal Managers, 2006	. 178	
7.2.5 Implementation and Reporting on the Organisational PerformanceManagement		
System		
7.2.6 Provincial Monitoring and Evaluation Framework		
7.2.7 National Evaluation Policy Framework: November 2011		
7.3 Role Players In The Management Of Performance Management	.179	
7.3.1 Internal Audit	. 179	
7.3.2 Performance Audit Committee	.179	
7.3.3 Evaluation Panel	. 180	
7.3.4 Executive Mayor and Members of the Mayoral Committee	. 180	
7.3.5 Council and Section 79 Committees	. 180	
7.3.6 Community	.180	
7.4 REPORTS		
7.5 CONCLUSION	. 182	
8.1 Integrated Sector Involvement	. 183	
8.2 Sector Plans providing for overall development of the municipality	. 183	
8.4 Current Status of Internal Planning Programmes	. 184	
8.4.1 Current status of internal planning programmes	. 185	
8.5 External Policy Guidelines requirements185		
8.5.1 Current Status of External Policy Guidelines Programmes185		
9.1 Introduction	. 186	
9.2 Adoption		

9.3 Invitation for Comments	186
9.4 Approval	186
ANNEXURES	187
CONTACT DETAILS	188

Executive Mayor's Foreword

Integrated development planning has its roots in the legislated responsibilities of local government, walking hand in hand with — among others - the legislated provision of services to the community in a sustainable manner. An Integrated Development Plan enables a Municipality to focus on the most important needs of its citizens, taking into account the resources available.

The Municipal Systems Act 32 of 2000 says that an Integrated Development Plan is: "..the principal strategic planning instrument which guides and informs all planning and development, and all decisions with regard to planning, management and development in the municipality."

Local development is multi-dimensional. It is not only about service delivery issues such as water, sewer, housing, or employment creation, but also about economic, social, institutional, and environmental development. Issues such as HIV/AIDS, gender equity, poverty alleviation and urban and rural development also need to be taken into consideration. The Integrated Development Plan provides an all-inclusive framework for social, economic, environmental, spatial, and infrastructural development. It helps to develop realistic project proposals based on the availability of resources.

The benefit of an integrated development plan is that it assists council to formulate the best development strategies to ensure equitable service delivery across the Municipality, involves strategic planning, develops efficient organizational and inter-governmental coordination that speeds up delivery to focus areas, and promotes democracy through public participation.

Thank you to citizens that attended Integrated Development Planning public participation meetings to put the needs of their communities forward.

Matjhabeng Local Municipality did not escape the financial and economic devastation of the Covid-19 pandemic, a global phenomenon that had an adverse effect on our already vulnerable local economy. Our Integrated Development Plan provides cost-effective ways of providing services that will benefit the community in more ways than one.

Our integrated development plan for the next five years decides how we will best allocate scarce resources to achieve Council's development strategies and objectives.

- Our vision and conduct for the next five years will be guided by the principles of Batho Pele, honesty, transparency, integrity, inclusiveness, commitment, and professionalism.
- Our goals include improved efficiency and effectiveness of the municipal administration, improved provision
 of basic and environmental services in a sustainable way to our communities, increased economic growth,
 improve community confidence in the system of local government and enhanced financial viability and
 improved financial management.

Our Integrated Development Plan for Matjhabeng Local Municipality for the next five years is the building block to achieve our vision, conduct objectives and goals. In an attempt to bridge spatial injustices of the past, the municipality will implement economic corridor that drives integration of different towns, business sectors and create smart cities deemed to be safe and conducive for economic growth. We call on all social and business partners to come forth and work with us as we build better communities in our municipality.

Thank you	
CLLR TD KHALIPHA	_
EXECUTIVE MAYOR	

Municipal Manager's Overview

According to Section 25 of the Local Government: Municipal Systems Act 32 of 2000, each municipal council must, after the start of its elected term, adopt a single, inclusive and strategic plan (Integrated Development Plan or IDP) for the development of the municipality which links, integrates and coordinates plans and takes into account proposals for the development of the municipality and which aligns the resources and capacity of the municipality with the implementation of the said plan.

An Integrated Development Plan is a super plan for an area that gives an overall framework for development. It aims to coordinate the work of local and other spheres of government in a coherent plan to improve the quality of life for all the people living in an area. It takes into account the existing conditions and problems and resources available for development. It looks at economic and social development for the area as a whole. It is used by municipalities as a tool to plan short and long term future development.

This generation of the Integrated development Plans ought to distinctly work out the road map of the municipality towards the attainment and realization of its vision. It must be geared towards a shifting paradigm in how local government goes about its business. The Matjhabeng Communities, Political Leadership and the Administration are to relentless in their charge towards a city which prides itself in the service of its people and reclaim the essence of the Name Matjhabeng.

Our Long-term strategic focus is to be "a benchmark developmental municipality in service delivery excellence" and can be best attained through the following:

- Effective use of scare resources
- · Attraction of additional funds
- Improved and speedy service delivery
- Strengthening of democracy through public participation
- · Promotion of coordinated planning between the Local, Provincial and National Government
- Planning that works to dismantle the legacy of the past era of apartheid

Our commitment in this regard remains and we are working tirelessly to build internal capacity, depoliticize administration and improve on the local economic climate for increased investment opportunities. We urge all stakeholders to work with us in building a city that is a benchmark in the delivery of quality services to its people. Let us work together in building better communities through compact developmental planning and redress of spatial injustices of the past.

This is backed by our unwavering commitment to good governance which put emphases on transparency, accountability, participation, rule of law, effectiveness, efficiency, proportionality, consistency, and coherence. We are hopeful of a better Matjhabeng and relentless in improving the conditions of all its communities. Team Matjhabeng is a well-oiled workforce committed to change all the shortcoming we are confronted. It is our plea that you also stand be counted as we work out a future, we can all be proud of "Jwalo ka Matjhaba a Kopaneng motseng wa Matjhabeng."

Ms. ZINGISA TINDLENI MUNICIPAL MANAGER

1. Section A-Executive Summary

1.1 Introduction

The Local Government: Municipal Systems Act No. 32 of 2000 mandates municipalities to undertake developmental oriented planning, to ensure that they achieve their constitutional mandates (see Sections 152 and 153 of the Constitution). To this end, the Matjhabeng Municipality's Integrated Development Plan serves as a strategic framework that guides its five-year planning and budgeting. To provide democratic and accountable government for local communities, the Municipality consulted both internal and external stakeholders in the IDP development process.

The key projects identified for implementation in the Integrated Development Plan were sourced from communities and other stakeholders through various public participation platforms. This Integrated Development Plan is informed by national and provincial government development goals and priorities, emerging socio-economic trends, the ever-increasing demand and social cry of the people of Matjhabeng for better services and other related issues that provide a framework in which the Municipality can ensure developmental local government. Municipalities operate in an ever-changing environment, and the Matjhabeng Municipality, too, is not immune to such changes.

The dynamic nature of local, national, and global environments constantly presents local government with new challenges and new demands. Similarly, the needs and priorities of the communities within the Matjhabeng municipal area change from year to year. To ensure close co-ordination and integration amongst projects, programmes and activities, line function departments within the Municipality seek to work cohesively not only amongst themselves, but also with external stakeholders (such as the business community and civil society) and provincial and national government departments. This integration further seeks to promote integrated service delivery to communities.

The Integrated Development Plan seeks to achieve sustainable development within Matjhabeng. To this end, there is a balanced approach to economic, environmental, and social development: the overarching pillars of sustainable development. In pursuit of economic growth and the provision of services to its citizens, the Municipality cannot compromise its responsibility for protecting the natural and built environment. It is committed to adhere to good governance principles (participation, efficiency, effectiveness, accountability, transparency, equity, fairness, and the rule of law) and Batho Pele principles (courtesyand people first, consultation, service excellence, access, information, openness and transparency, redress, and value for money) in the provision of services to residents.

The Integrated Development Plan is implemented through an annual implementation framework-Service Delivery and Budget Implementation Plan, which links key performance indicators to the annual budget. Senior municipal managers conclude annual performance agreements, which serve as a monitoring tool for departmental performance. The Municipality monitors the implementation of its Service Delivery and Budget Implementation Plan and the performance of its senior managers through performance management system.

1.2 Key Performance Areas

The Municipality's vision and mission are translated into the following six municipal key performance areas, which are aligned to the Back to Basic principles and resourced as follows:

Key Performance Area	Predetermined Objective	Supporting Table SA4 Reconciliation of Integrated Development Plan Strategic Objectives and Budget(R'000)
Revenue		·
R thousand		
1. Basic Services	Supporting the delivery of municipal services to the right quality and standard	R2 008 328
2. Local Economic Development	Creating a conducive environment for economic Development	-
3. Institutional Capacity	Building institutional resilience and administrative capability	R 238
4. Financial Management	Ensuring sound financial management and Accounting	R 923 839
5. Good Governance, Transparency and Accountability	Promoting good governance, transparency, and Accountability	R 350 207
6. Public Participation	Putting people and their concerns first	R 350 207
Total	•	R 3 632 819

Source: Draft IDP 2022/2023-Supporting Table SA4-Reconciliation of Strategic Objectives and Budget-Revenue

Key Performance Area	Predetermined Objective	Supporting Table SA5 Reconciliation of Integrated Development Plan Strategic Objectives and Budget (R '000)
Expenditure		
R thousand		
1. Basic Services	Supporting the delivery of municipal services to the right quality and standard	R3 007 158
2. Local Economic Development	Creating a conducive environment for economic Development	R 27 184
3. Institutional Capacity	Building institutional resilience and administrative capability	R 223 799
4. Financial Management	Ensuring sound financial management and Accounting	R 260 720
5. Good Governance, Transparency and Accountability	Promoting good governance, transparency, and Accountability	R 83 361,50
6. Public Participation	Putting people and their concerns first	R83 361,50
Total	•	R 3 685 584

Source: Draft IDP 2022/2023-Supporting Table SA5-Reconciliation of Strategic Objectives and Budget-Expenditure

1.3 Strategic Objectives

This Integrated Development Plan is informed by the following legislation:

1.3.1 Constitution of the Republic of South Africa, Act No. 108 of 1996

South African local government is, in terms of Chapter 7, Section 152(1) of the Constitution Act 108 of 1996, required to be democratic and accountable, ensuring sustained service delivery, promoting socio-economic development and a safe and healthy environment, and encouraging the involvement of all communities and community organizations in its affairs. In terms of Section 152(2), these objectives should be achieved within the financial and administrative capacity of a Municipality, which implies that all its planning and performance management processes must be geared towards the achievement of these objectives. Chapter 10, Section 195(1) of the Constitution of the Republic of South Africa outlines the basic values and principles governing public administration. The Municipality's IDP is informed by these principles.

1.3.2 L o c a l Government: Municipal Finance Management Act, No. 56 of 2003, and Regulations

The Municipal Finance Management Act, 56 of 2003 seeks to ensure sound and sustainable financial management within South African municipalities. Section 21 of the Act makes provision for alignment between the Integrated Development Plan and the municipal budget. The Service Delivery and Budget Implementation Plan is an annual contract between the Municipality's administration, Council, and the community, which ensures that the Integrated Development Plan and the Budget are aligned. The Act makes provision for quarterly and annual financial and non-financial performance assessments and reporting by municipalities and the entities under their control.

The Municipal Finance Management Act promotes the application of valid and reliable fiscal norms and standards, to maximize service delivery. To this end, National Treasury established minimum competencies for municipal officials, accounting officers, chief financial officers, senior managers, other financial officers, and supply chain management managers, in line with Section 168 of the Municipal Finance Management Act. The Municipal Finance Management Act also provides for the discharge of certain functions and powers by political representatives in municipalities and for contract management and reporting on the performance of external service providers appointed by municipalities.

1.3.3 L o c a l Government: Municipal Systems Act, No. 32 of 2000

The Municipal Systems Act (MSA) requires municipalities to develop an Integrated Development Plan and an integral Performance Management System and to, in this process, set performance indicators and targets, in consultation with the communities they serve. Its further mandates municipalities to monitor and review performance against the set indicators and targets, conduct internal reviews, assessments, and audits, and publish an annual report on their performance over a specific period.

The Municipal Systems Act underpins the notion of developmental government, since it recognizes local government as an integral agent in connecting the three spheres of government with the communities it serves. It strives to bring about the social and economic upliftment of communities through improved service delivery, by crafting a framework for the establishment of mechanisms and processes to enhance performance planning and management, resource mobilization and organizational change.

The Municipal Systems Act 32 of 2000 outlines the duties to be performed by political office-bearers, municipal officials, and the community. It converses on matters of human resources and public administration, whilst prescribing community participationthroughout, in support of a system of participatory government. The Municipal Systems Act 32 of 2000 also provides for the discharge of certain functions and powers by political representatives in municipalities and for the establishment of entities by municipalities to bring about effective and efficient service delivery. In terms of the Act, municipalities must ensure that performance objectives and indicators are set for the municipal entities under their control and that these form part of their multi-year business planning and budgeting, in line with the Municipal Finance ManagementAct.

1.3.4 L o c a l Government: Municipal Planning and Performance Management Regulations, 2001

The Local Government: Municipal Planning and Performance Management Regulations of 2001 seeks to enhance the implementation of performance management obligations imposed by legislation and cultivate uniformity in the application of performance management within the sphere of local government. The Regulations outline the details to be contained in municipalities' Integrated Development Plans, as well as the process of amendment.

They also provide for the nature of performance management systems, their adoption, processes for the setting of performance targets, monitoring, measurement, review, and the internal auditing of performance measurements. The Regulations conclude with a section on community participation in respect of integrated development planning and performance management.

1.3.5 Local Government: Municipal Performance Regulations for Municipal Managers and Managers directly accountable to Municipal Managers, 2006

In addition to the Local Government: Municipal Planning and Performance Management Regulations of 2001, the Local Government: Municipal Performance Regulations for Municipal Managers and Managers Directly Accountable to Municipal Managers of 2006 were promulgated to regulate the performance management of municipal managers and managers directly accountable to municipal managers. The Regulations cover the conclusion of performance agreements, performance evaluation and the management of performance outcomes.

1.3.6 Local Government: Municipal Structures Amended Act, No. 3 of 2021

The Local Government: Municipal Structures Amended Act No.3 of 2021 provides for the establishment of municipalities and defines the various types and categories of municipalities in South Africa. It also regulates the internal systems, structures, and office-bearers of municipalities. Chapter 4 of the Structures Act makes provision for the establishment of council structures and committees to exercise oversight over the performance of municipalities, as well as ensure their accountability.

1.3.7. Intergovernmental Relations Framework Act, No. 13 of 2005

The Intergovernmental Relations Framework Act 13 of 2005 regulates and facilitates the coordination and implementation of policy and legislation between the organs of state within the three spheres of government in South Africa. It promotes coordination and collaboration amongst the three spheres of government in planning and implementation.

1.3.8. White Paper on Service Delivery

Section 195 of the Constitution enshrines the basic democratic values and principles governing public administration. In 1997, The White Paper on Transforming Service Delivery translated these constitutional principles and values into what is known today as the Batho Pele Principles, to achieve improved service delivery in government. These principles are illustrated below.

Principle	Description	
Consultation	A Municipality's citizens shall be consulted on service delivery levels and quality and be allowed to participate in decisions that affect	
	the nature, type, and quality of services to be delivered to them.	
Service Standards	Service standards should be set and communicated to citizens.	
Access	All citizens should have access to basic services.	
Courtesy	All citizens shall be treated with courtesy and consideration. Where service standards have not been met, an apology, explanation and remedial action shall be tendered.	
Capacity	As a developmentally oriented local government, municipalities must seek to enhance the skills, competencies and knowledge of their administration, political office-bearers, entities, and communities to achieve greater efficiency and effectiveness when delivering services.	
Information	Full and accurate information regarding services shall be provided to citizens.	
Openness and transparent	Full and accurate information regarding municipal performance matters shall be provided to citizens, using appropriate, channels of communication.	
Redress	In implementing municipal projects and programmes, the eradication of the inequalities of the past shall take priority. An apology, explanation and remedial action shall be tendered in instances where promised service delivery levels and standards are not being met.	
Value for Money	Services shall be provided economically a n d efficiently, without compromising standards.	

1.3.9 Municipal Property Rates Act 6 of 2004

The Municipal Property Rates Act 6 of 2004 seeks to regulate the powers of municipalities to levy rates on property. Rates represent a critical source of own revenue for municipalities to achieve their constitutional development objectives.

1.4 The Integrated Development Plan within Context of Global, Regional, National Provincial and District Planning

The IDP should reflect the integrated planning and development intent of all spheres of government relevant to a municipal geographic space. The effective implementation of the Integrated Development Plan can be attained only if government across all spheres is committed to the common goal of rendering quality services; hence the Inter-Governmental Relations Act seeks to enhance alignment between the spheres of government. This section reflects the alignment of intergovernmental strategic objectives and highlights key priority projects and programmes that will be implemented within the municipal space during the five-year cycle of this Integrated Development Plan.

1.4.1.1 Global Perspective

1.4.1.2 Sustainable Development Goals

The following are the sustainable development goals, as set by the United Nations (UNDP, 2015):

Goal Number	Objective
1	End poverty in all its forms everywhere
2	End hunger achieve food security and improved nutrition and promote sustainable agriculture
3	Ensure healthy lives and promote well-being for all at all ages
4	Ensure inclusive and equitable quality education and promote lifelong learning opportunities for all
5	Achieve gender equality and empower all women and girls
6	Ensure availability and sustainable management of water and sanitation for all
7	Ensure access to affordable, reliable, sustainable, and modern energy for all
8	Promote sustained, inclusive, and sustainable economic growth, full and productive employment, and decent work for all
9	Build resilient infrastructure, promote inclusive and sustainable industrialization and foster innovation
10	Reduce inequality within and among countries
11	Make cities and human settlements inclusive, safe, resilient, and sustainable
12	Ensure sustainable consumption and production patterns
13	Take urgent action to combat climate change and its impacts
14	Conserve and sustainably use the oceans, seas, and marine resources for sustainable development
15	Protect, restore, and promote sustainable use of terrestrial ecosystems, sustainably manage forests, combat desertification, and halt and reverse land degradation and halt biodiversity loss
16	Promote peaceful and inclusive societies for sustainable development, provide access to justice for all and build effective, accountable, and inclusive institutions at all levels
17	Strengthen the means of implementation and revitalize the global partnership for sustainable development

1.5 Regional Perspective

1.5.1 Africa Strategy 2063

The Africa Strategy 2063 seeks to achieve a prosperous Africa, based on inclusive growth and sustainable development. It seeks to achieve an integrated continent, politically united and based on the ideals of Pan Africanism and the vision of an African Renaissance. An Africa with a strong cultural identity, common heritage, values and ethics, and a continent where development is people-driven, unleashing the potential of its women and youth, among others, are the key focus areas of the Africa Strategy 2063.

1.5.2 National Perspective

1.5.2.1. State of the Nation Address 2022

The following table indicates a summary of the state of the nation address action plan:

Summary of Actions/Commitments from the President's State of the Nation Address 2022

Creating Conditions for Private Sector Investment

Government has to create the environment for businesses to invest, grow and employ more people

Public and Social Employment

A revitalised National Youth Service will recruit its first cohort of 50,000 young people during the next year, creating opportunities for young people to contribute to their communities, develop their skills and grow their employability.

Expropriation of Land

Government to move ahead with land reform in accordance with the constitution

Immigration

Government to streamline immigration laws to attract scare skills

Water Infrastructure

Government to prioritize institutional reforms to ensure future water security, investment in water resources and maintenance of existing assets

Infrastructure

Energy, road, water management projects to be prioritised under the R100 billion Infrastructure Fund, focusing on water, sanitation, and student accommodation among other projects

Mining Sector

To attract investors into the mining minerals needed in the new global economy, government to finalise the mining exploration strategy.

1.5.2.2 National Development Plan, Vision 2030

The National Development Plan is a government-initiated plan aimed at eliminating poverty and reducing inequality by 2030. The Plan presents a long-term strategy to increase employment through faster economic growth, improvement in the quality of education, skills development, and innovation, and building the capability of the state to play a developmental and transformative role. The Plan also focuses on upgrading public health facilities and producing more health professionals, as well as infrastructure development, financed through tariffs, public-private partnerships, taxes, and loans, amongst other things.

1.5.2.3 Government Outcomes

The Integrated Development Plan is developed in line with the 12 Government Outcomes. Each of the Outcomes is implemented through a delivery agreement, cutting across the three spheres of government. The achievement of the Outcomes depends on concerted efforts from all key stakeholders and spheres of government. The Medium-term Strategic Framework Outcomes for the 2014 - 2019 period is indicated as follows:

Outcome Number	Objective	
1	Improved quality of basic education.	
2	A long and healthy life for all South Africans	
3	All people in South Africa are and feel safe.	
4	Decent employment through inclusive economic growth.	
5	A skilled and capable workforce to support an inclusive growth path.	
6	An efficient, competitive, and responsive economic infrastructure	
7	Vibrant, equitable and sustainable rural communities with food security for all	
8	Sustainable human settlements and improved quality of household life.	
9	A responsive, accountable, effective, and efficient local government	
10	Environmental assets and natural resources that are well protected and continually enhanced.	
11	Create a better South Africa and contribute to a better and safer Africa and World	
12	An efficient, effective and development oriented public service and an empowered, fair, and inclusive citizenship.	

1.5.2.4 National Spatial Development Perspective

The objective of the National Spatial Development Perspective is to promote informed economic investment profiling to guide regional growth and development planning within a socio-economic framework. It therefore acts as an indicative planning tool for the three spheres of government. The National Spatial Development Perspective also informs the Spatial Development Framework of the Municipality.

1.5.2.5 Local Government Back to Basics Principles

The Back-to-Basics Strategy is a national initiative aimed at ensuring that municipalities perform their core mandate of delivering basic services to local communities, as enshrined in Chapter 7 of the Constitution. The Back-to-Basics approach is based on six principles, which are:

Key Performance Area	Predetermined Objective
1. Basic Services	Supporting the delivery of municipal services to the right quality and standard
2. Local Economic Development	Creating a conducive environment for economic development
3. Institutional Capacity	3. Building institutional resilience and administrative
4. Financial Management	4. Ensuring sound financial management and accounting
5.Good Governance, Transparency and Accountancy	Promoting good governance, transparency, and accountability
6. Public Participation	6. Putting people and their concerns first

1.5.2.6 Climate Change Bill (B9-2022)

To enable the development of an effective climate change response and a long-term, just translation to low-carbon and climate-resilient economy and society for South Africa in the context of sustainable development; and to provide for matters connected therewith.

1.5.2.7. National Climate Change Response White Paper

White Paper presents the South African Governments vision for an effective climate change response and long term, just transition to climate -resilient and lower-carbon economy and society

1.5.2.8. National Climate Change adaptation strategy

The NCCAS outlines a set of objectives, interventions and outcomes to enable the country to give expression to its commitment to the Paris Agreement. Developed in consultation with all relevant stakeholders and approved by the cabinet, it aims to reduce the vulnerability of society, economy and the environment to the effects of climate change.

The municipality has made a significant progress in infusing and integrating the strategic thrust of the important programmes.

1.5.3 Provincial Perspective

1.5.3.1 State of the Province Address

The Premier of the Free State Provincial government presented her address with the following commitments:

Conducive Private sector investment environment

Gender Equality through 40% public procurement programme

Finalization of Early Childhood Development Centres moving to Department of Basic Education

increase our basket of services and reach to fight gender-based violence,

Create a service delivery technical team made up of civil and electrical engineers, quantity surveyors, town planners and ICT specialists to support municipalities

SMME support with tax compliance matters, funding, business plans, completion of bid documents and tender opportunities.

building the green economy through environmental support and training in the energy and waste management sectors.

1.5.3.2 Free State Growth and Development Strategy

The provincial government of Free State has developed a Free State Provincial Growth and Development Strategy (PGDS) Free Sate Vision 2030. The Provincial Growth and Development Strategies is the fundamental policy framework for the Free State Provincial Government. It is the embodiment of the broad strategic policy goals and objectives of the province in line with national policy objectives. The Strategy addresses the key and most fundamental issues of development, spanning the social, economic, and political environment. It constantly considers annual provincial priorities and sets broad targets in terms of provincial economic growth and development, service delivery and public service transformation. The strategy has identified six priority areas of intervention by the province, namely;

- Inclusive Economic growth and sustainable job creation.
- Education innovation and skills development
- Improved quality of life
- Sustainable Rural Development
- Efficient Administration and Good Governance
- Building social cohesion

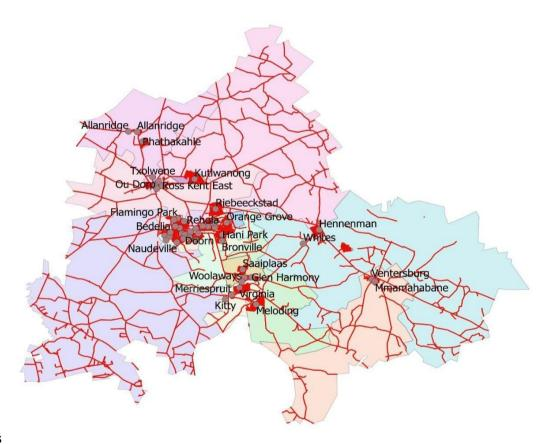
The Free State Growth and Development Strategy plays an important role in shaping the Municipality's Integrated Development Plan. A sustainable future for the Free State rests on a people-centered development to achieve five related goals. The FSGDS recognises that inclusive growth and development are essential to address the challenges of unemployment, poverty and inequality in their various dimensions.

2. Section B-Research, Information Collection and Analysis

2.1 Introduction

This chapter presents the *status quo* analysis of the Matjhabeng Local Municipality. The situational analysis and statistics presented in this chapter reveal the developmental challenges (such as poverty, unemployment, and service delivery backlogs) facing the Municipality. This analysis is crucial in providing the Municipality and its social partners with informationin respect of local socio-economic trends and patterns.

The programmes and projects captured in the Integrated Development Plan seek to address the developmental challenges identified through the situational analysis. Matjhabeng Local Municipality is situated in the Lejweleputswa District Municipality in the Free State. It is bound by the Nala Local Municipality to the north, Masilonyana Local Municipality to the south, Tswelopele Local Municipality to the east and Moqhaka Local Municipality to the west. Matjhabeng represents the hub of mining activity in the Free State province.



2.1 Demographics

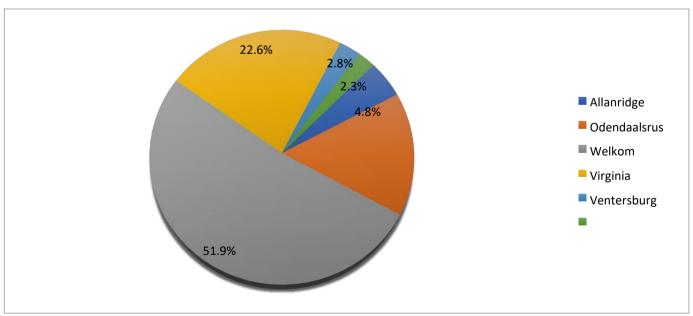
In this section, information on population size, composition and structure of Matjhabeng Local Municipality will be provided. A caution had to be provided upfront that while the information for Statistics South African 2016 Community Survey estimates is used much focus is still on 2011 Census for well-known reason.

2.1.1 Population, household, household size, area, and population density

Ward	Population	Households	Household size	Area in km²	Population density
41804001: Ward 1	12 638	3 901	3,2	1 468,1	8,6
41804002: Ward 2	12 591	3 434	3,7	2,1	6 077,1
41804003: Ward 3	15 393	5 010	3,1	869,2	17,7
41804004: Ward 4	11 602	3 495	3,3	185,2	62,6
41804005: Ward 5	8 155	2 859	2,9	8,4	975,9
41804006: Ward 6	10 907	3 181	3,4	1,4	7 957,9
41804007: Ward 7	13 883	4 288	3,2	2,3	6 077,0
41804008: Ward 8	10 292	3 608	2,9	76,5	134,5
41804009: Ward 9	12 994	3 730	3,5	162,0	80,2
41804010: Ward 10	12 672	3 657	3,5	720,0	17,6
41804011: Ward 11	12 630	3 603	3,5	23,4	540,3
41804012: Ward 12	9 130	2 701	3,4	2,9	3 156,1
41804013: Ward 13	6 541	2 268	2,9	28,1	232,5
41804014: Ward 14	12 376	3 714	3,3	1,3	9 614,8
41804015: Ward 15	12 693	3 930	3,2	4,8	2 647,2
41804016: Ward 16	12 044	3 495	3,4	2,2	5 449,6
41804017: Ward 17	14 573	4 570	3,2	2,2	6 604,6
41804018: Ward 18	9 695	2 894	3,4	2,7	3 556,9
41804019: Ward 19	14 259	3 961	3,6	2,2	6 546,9
41804020: Ward 20	11 058	3 448	3,2	1,4	8 090,3
41804021: Ward 21	12 823	3 499	3,7	1,5	8 811,5
41804022: Ward 22	11 836	3 429	3,5	6,0	1 975,8
41804023: Ward 23	15 503	5 658	2,7	3,6	4 361,7
41804024: Ward 24	8 260	2 640	3,1	881,8	9,4
41804025: Ward 25	13 212	4 522	2,9	10,2	1 290,5
41804026: Ward 26	8 875	2 646	3,4	1,3	6 878,9
41804027: Ward 27	10 144	3 450	2,9	17,0	596,1
41804028: Ward 28	10 038	3 350	3,0	5,0	2 009,5
41804029: Ward 29	8 860	2 731	3,2	0,9	9 507,0
41804030: Ward 30	6 164	2 383	2,6	1,2	5 117,9
41804031: Ward 31	9 207	3100	3,0	1,9	4 797,0
41804032: Ward 32	9 963	3738	2,7	17,4	572,1
41804033: Ward 33	11 612	4072	2,9	14,0	831,8
41804034: Ward 34	12 915	4233	3,1	9,7	1 331,1
41804035: Ward 35	11 878	2980	4,0	376,3	31,6
41804036: Ward 36	9 604	3373	2,8	308,4	31,1

Source: Community Survey 2016-Population, household, household size, area, and population density—Community Survey 2016

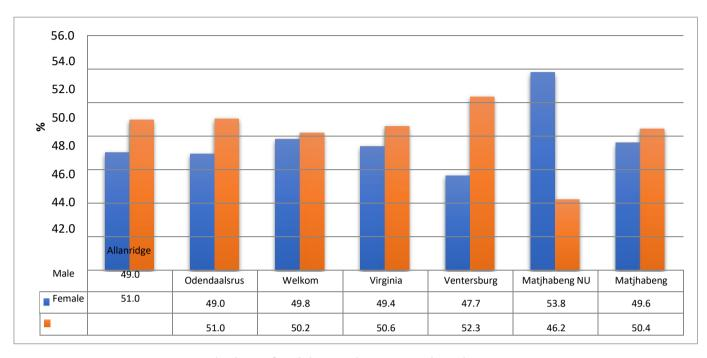
The above indicates total population, household, household size, area and population density of Matjhabeng local municipalities' 36 wards as per the 2016 Community Survey.



Percentage distribution of Matjhabeng population per region – Community Survey 2016

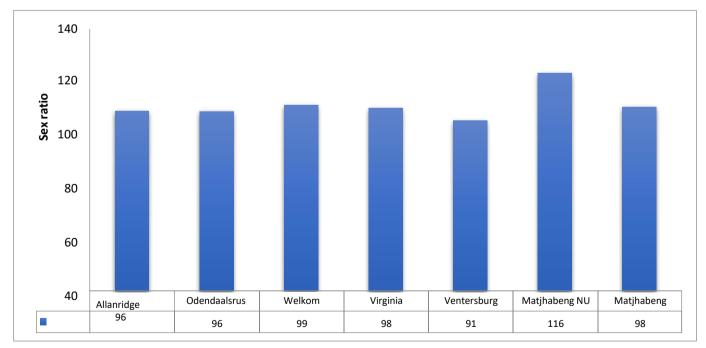
The figure above shows percentage distribution of Matjhabeng population and households per region. Same as population percentage share, households in Matjhabeng contribute more than 50% of total number of households with 53.5% and its more than population percentage share by 2.4% i.e., household's contribution is more than population contribution.

2.1.2 Population Composition



Source: Community Survey 2016-Percentage distribution of Matjhabeng population per region by gender

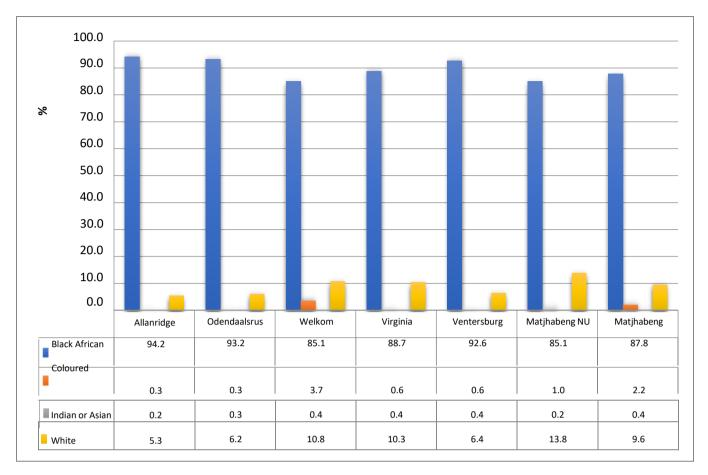
The above indicates Matjhabeng population distribution per region by gender wherein in all regions except Matjhabeng NU, the population comprised of more females than males. On average, Matjhabeng local municipality had 50.4% of females and 49.6% of males. In Matjhabeng NU, there found to be more males than females with 53.8% and 46.2% respectively.



Source: Community Survey 2016-Sex ratio in Matjhabeng local municipality per region

The above displays sex ratio of the municipality per region which supplement information provided on figure 2.2.1 above. Onlyin Matjhabeng NU, there found to be predominance of males over females i.e., for every 100 females there found to be 116 males.

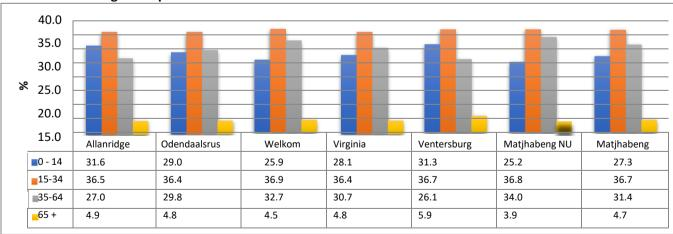
2.1.3 Population Groups



Source: Community Survey 2016-Percentage distribution of Matjhabeng population per region by population groups

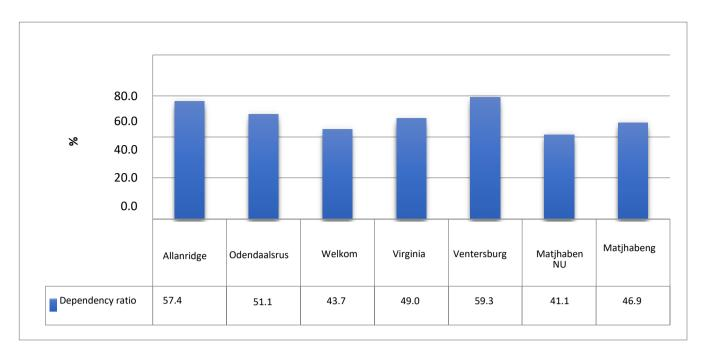
The figure above indicates percentage distribution of Matjhabeng population by population groups wherein in all regions including Matjhabeng, black African population contributes more than 85% of the population followed by white population. Moreover, Matjhabeng NU has the highest proportion of white population with 13.8% followed by Welkom and Virginia with 10.8% and 10.3% respectively.

2.1.4 Functional Age Groups



Source: Community Survey 2016-Percentage distribution of Matjhabeng population per region by functional age groups

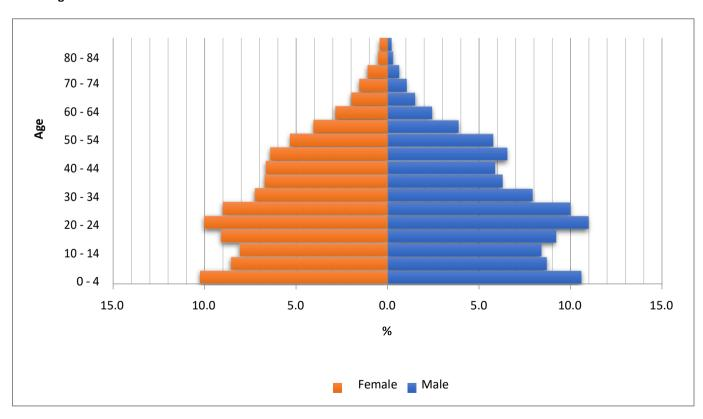
The above indicates population distribution of Matjhabeng local municipality per region by functional age groups. The information is sourced from Census 2011 wherein in all regions including Matjhabeng local municipality, proportion of population aged between 15 and 34 years (Youth) is more than that of 0 - 14 (children), (35 - 64) elderly and (65 +) older persons.



Source: Community Survey 2016-Dependency ratio in Matjhabeng Local municipality per region

The figure above indicates dependency ratios of regions within Matjhabeng local municipality. Population in Matjhabeng NU has a larger working age group i.e., 15-64 years as compared to Allanridge, Odendaalsrus and Ventersburg with the lowest dependency ratio of 41.1%. Matjhabeng local municipality has a low dependency ratio of 46.9% which implies that the municipality has a large portion of working age group (15-64 years).

2.1.5 Age Structure

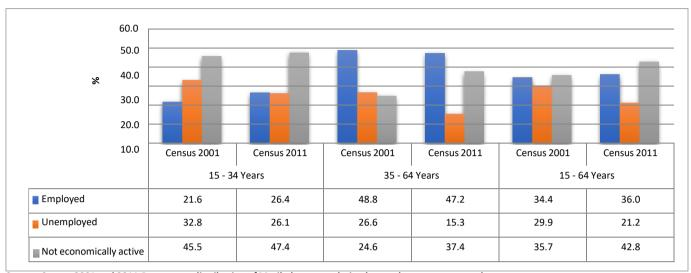


Source: Community Survey 2016-Age structure of Matjhabeng local municipality

The above indicates population pyramid of Matjhabeng local municipality. From the pyramid above, Matjhabeng municipality has a young population and most of this young population is youth age group 20 - 24

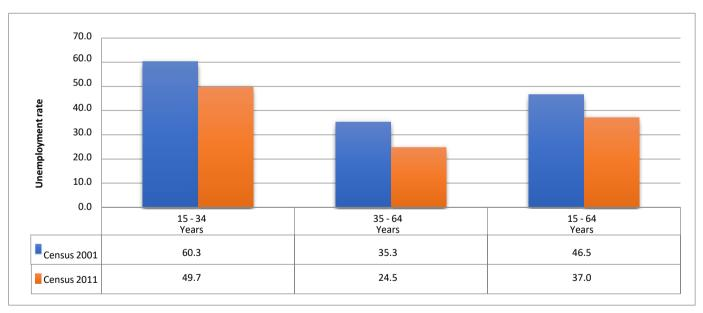
2.2 Labour Market

In this section, in-depth analysis of employment status of Matjhabeng local municipality population aged between 15 and 64 years will be highlighted.



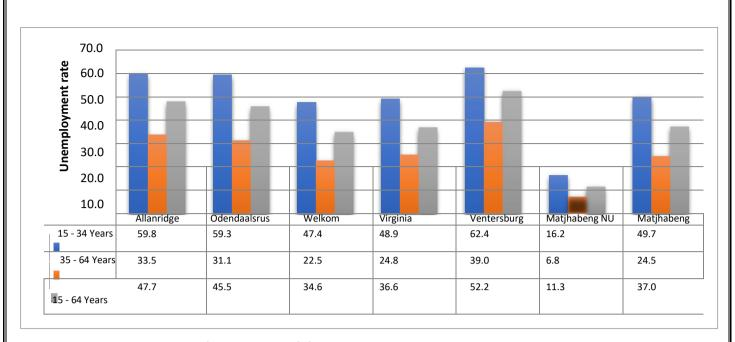
Source: Census 2001 and 2011-Percentage distribution of Matjhabeng population by employment status and age groups

From the figure above, employed youth population increased from 21.6% in 2001 to 26.4% in 2011 whereas the unemployed youth decreased from 32.8% in 2001 to 26.1% in 2011. As for adults (35-64 years) the employed and unemployed population decreased respectively from 48.8% and 26.6% in 2001 to 47.2% and 15.3% in 2011. On average (15-64 years) the employed population increased from 34.4% in 2001 to 36.0% in 2011 whereas the unemployed population decreased from 29.9% to 21.2%. Not economically active population increased in all age groups between 2001 and 2011.



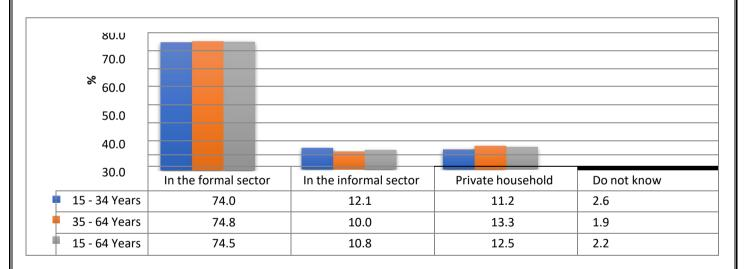
Source: Census 2001 and 2011-Unemployment rate in Matjhabeng

The above shows, on average the unemployment rate in Matjhabeng decreased from 46.5% in 2001 to 37.0% in 2011 whereas for youth and adult's population respectively decreased from 60.3% in 2001 to 49.7% in 2011 and 35.3% in 2001 to 24.5% in 2011.



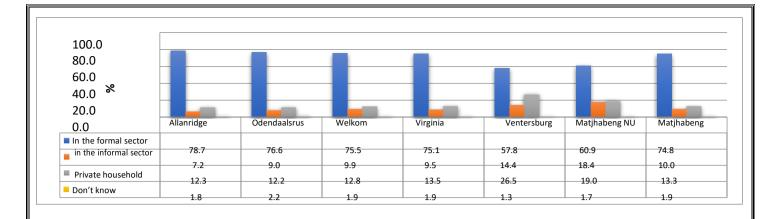
Source: Community Survey 2016-Unemployment rate in Matjhabeng per region

The above indicates municipal unemployment rate per region according to census 2011 results. From the figure above, the region with the highest youth unemployment rate is Ventersburg with 62.4% and the lowest was found to be of Matjhabeng NU with 16.2%. Adult unemployment rate was the highest in Ventersburg at 39.0% followed by Allanridge and Odendaalsrus with 33.5% and 31.1% respectively. On average, Ventersburg had the highest unemployment rate of 52.2% followed by Allanridge with 47.7%. Again, Matjhabeng NU had the lowest unemployment rate of 11.3%.



Source: Community Survey 2016-Percentage distribution of employed population by sector and age groups in Matjhabeng local municipality

The above, highest employed population in informal sectors in Matjhabeng is youth with 12.1% and the highest employed population in private households are adults aged between 35 and 64 years with 13.3%.



Source: Community Survey 2016-Percentage distribution of employed population by sector and age groups per region in Matjhabeng local municipality

The above indicates employed population in Matjhabeng local municipality per region and type of sector. From the figure above, all the regions have more than 50% of employed population in formal sector and Ventersburg has the lowest proportion with 57.8%. Allanridge has the lowest proportion of population working in informal sector and Ventersburg has the highest proportion of population working in private household.

2.3 Levels of Education

Education, unemployment levels, household incomes and the over-reliance of communities on social grants and free government services are among the key indicators used to measure poverty and inequality in the municipality area. Access to education in the Municipality is illustrated in the following table, in terms of education levels and categories. Table 4.1. indicates the number per educational levels in the municipality.

Highest level of education		Geograph	ıy
gevi evi evi evi evi evi evi evi evi evi	Free State	DC18: Lejweleputswa	FS184: Matjhabeng
No schooling	124 092	23 818	11 366
Grade 0	82 660	18 422	10 284
Grade 1/Sub A/Class 1	77 179	16 804	9 603
Grade 2/Sub B/Class 2	65 319	14 407	8 672
Grade 3/Standard 1/ABET 1	106 668	23 853	14 223
Grade 4/Standard 2	105 582	24 088	14 177
Grade 5/Standard 3/ABET 2	106 609	23 127	14 119
Grade 6/Standard 4	132 475	30 321	17 345
Grade 7/Standard 5/ABET 3	131 450	33 312	19 809
Grade 8/Standard 6/Form 1	176 496	47 303	30 826
Grade 9/Standard 7/Form 2/ABET 4/Occupational certificate NQF Level 1	188 195	47 972	30 472
Grade 10/Standard 8/Form 3/Occupational certificate NQF Level 2	252 624	61 149	43 325
Grade 11/Standard 9/Form 4/NCV Level 3/ Occupational certificate NQF Level 3	229 960	53 028	38 589

Source: Statistic South Africa-Community Survey 2016

Highest level of education		Lejweleputswa Matjhabeng 13 0175 98 431 524 483 773 678 1 686 1 411 2 225 1 740 1 312 1 036 1 886 1 509 262 220	
-	Free State		
Grade 12/Standard 10/Form 5/Matric/NCV Level 4/ Occupational certificate NQF Level 3	565 842	13 0175	98 431
NTC I/N1	1 815	524	483
NTCII/N2	2 365	773	678
NTCIII/N3	5 583	1 686	1 411
N4/NTC 4/Occupational certificate NQF Level 5	9 722	2 225	1 740
N5/NTC 5/Occupational certificate NQF Level 5	6 475	1 312	1 036
N6/NTC 6/Occupational certificate NQF Level 5	10 067	1 886	1 509
Certificate with less than Grade 12/Std 10	1 540	262	220
Diploma with less than Grade 12/Std 10	4 104	1 071	682
Higher/National/Advanced Certificate with Grade 12/Occupational certificate NQF	15 532	3 004	2 280
Diploma with Grade 12/Std 10/Occupational certificate NQF Level 6	38 554	6 691	4 689
Higher Diploma/Occupational certificate NQF Level 7	17 518	3 733	2 575
Post-Higher Diploma (Master's	11 807	2 720	2 098
Bachelor's degree/Occupational certificate NQF Level 7	31 348	5 449	3 778
Honours degree/post-graduate diploma/Occupational certificate NQF Level 8	15 423	3457	2 582
Master's/Professional Master's at NQF Level 9 degree	4 932	621	409
PHD (Doctoral degree/Professional doctoral degree at NQF Level 10)	3 198	350	295
Other	8 822	1 626	898

Source: Statistic South Africa-Community Survey 2016

2.4 Levels of Service

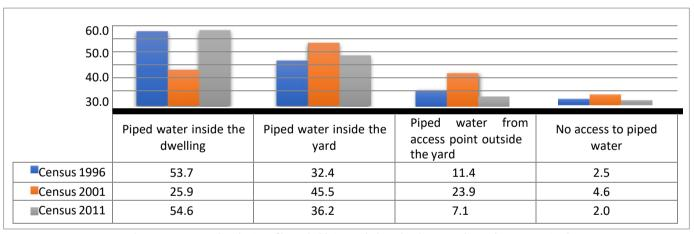
2.4.1 Potable Water

Matjhabeng local Municipality is a water services authority in terms of Water Services Act, No: 108 of 1997. Sedibeng Water is water services provider in terms of the same Act. Matjhabeng has a well-established water infrastructure with 3 reservoirs (Allanridge, Meloding and Ventersburg) and two water pressure towers with pump stations in Allanridge and Riebeeckstad. (Allanridge Reservoir and pressure tower/pump station is not in operation and make use of a bypass, 99 kilometers of bulk pipelines of Sedibeng and 1,701,317 meters of reticulation pipeline. In case of pump stations, the Municipality has 2 pressure tower pumpstations. More than one-third of the reticulation system is more than fourty years old and 36% of water reticulation consists of AC pipe which is prone to damage

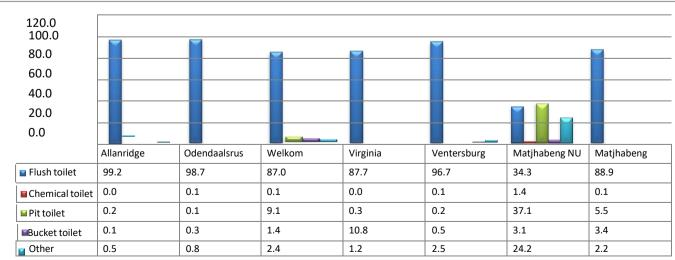
Sedibeng Water is the Water Service Provider in terms of Water Service Act and supply mainly the Goldfields region and the mines with water from the Vaal River, Balkfontein Water Treatment Plant near Bothaville and Virginia Water Treatment Plant in Virginia, receiving water from the Allemanskraal Dam. Main reservoirs are east of Allanridge, in Welkom, north and south of Virginia. Pump stations are east of Allanridge and at Virginia where purification plant exist. Other water infrastructure resources were constructed by the Department of Water Affairs including dams in Allemanskraal and canals serving the Sand

 Vet irrigation scheme. Matjhabeng Local Municipality is confronted by numerous challenges that relates to the provision of this services.

They range from planning, coordination, financing, execution, and reporting. The absence of a comprehensive Water Services Development Plan in the municipality is an indictment. The table below illustrate that Matjhabeng has over the years incrementally reduced the level of no access to water and at the same time expanded household access to both RDP water standard and higher level of water access (piped tap water inside yard and dwelling). Since the Blue drop Incentive based program from the Department of Water and Sanitation started the management of drinking water quality has improved. This reflects in the Blue Drop report certification ratings. Matjhabeng scored 79.91% in 2011, 94.72% in 2012 with 5 Blue Drops out of 6 Water Supply systems and 93.6% with 3 Blue Drops out of 6 Water supply systems.



Source: Census 1996, 2001 and 2011-Percentage distribution of households in Matjhabeng local municipality with access to piped water



The figures above indicate households with access to piped water inside dwelling/yard by type of toilet facility. Highest proportion of households with flush toilets is 99.2% in Allanridge followed by Odendaalsrus and Ventersburg with 98.7% and 96.7% respectively. Matjhabeng NU has the highest proportion of 37.1% households with pit toilet usage followed by Welkomwith 9.1%. As for bucket toilets, Virginia has the highest proportion of 10.8% followed by Matjhabeng NU with 3.1%. On average, Matjhabeng local municipality has a proportion of 88.9% of households with flush toilets.

People steal the steel pipe sections of water supply system to the detriment of continued and sustained potable water supply to these areas. In the plans to respond to Covid-19 interventions, the Municipality has developed intervention mechanisms to alleviate the challenges of interruption to water supply and these include working with SANDF to ensure affected communities have access to water though water tanks. This is among the many Covid related interventions relating to water supply.

2.5 Sanitation

The second generation of integrated development planning in democratic local government was mandated among others to improve levels of sanitation and eradicate bucket system as form of sanitation. In this regard these mandates were fulfilled. However, challenges were identified, among others were poor project planning, execution, and reporting. This has led to a particular number of households still not able to use proper sanitation thus reverting to old system. Matjhabeng has 12 wastewater treatment works (1 Decommissioned), 49 pump stations (45 Sewer Pump stations, 2 Purified Effluent Pump station and 2 Storm water pump stations) and 1,501,637 meters reticulation infrastructure.

Summary Of Pump Stations / Wastewater Treatment Works Assessed (Updated March 2022)

	SUPPLY SYSTEM	SEWER PUMP STATIONS	COMPREHENSIVE ASSESSMENT SCORE % 2020	OPERATION	Interim measure	Action Pan
5	Allanridge and Nyakallong	Extension 3	17	Not in operation	Pump externally with mobile pump	Need to be refurbished
		Main	22	Not in operation	Pump externally with mobile pump	Need to be upgraded
		Shopping Centre	22	Not in operation	Pump externally with mobile pump	Need to be refurbished
		Nyakallong	46	Not in operation	Totally flooded due to heavy rain - Discharge into pan (Spillage report to DWS)	Building need to be refurbished and pumps replaced with Hidrostal
		Voëlpan	12	Not in operation	Totally flooded due to heavy rain, and vandalized - Discharge into pan (Spillage report to DWS)	Need to be upgraded

12	Odendaalsrus	Akasia	36	Yes	1 Pump in operation	Pumpstations to be upgraded to 3 X 5.5 kw Submersible pumps
		Althea	23	Yes	One sump pump in operation Orders to repair	Pumpstation to be refurbished
		Ben Regal	33	Yes	In operation	In operation
		Bothaville	18	Not in operation Total Collapsed	Totally collapsed	Goudrif 1, Goudrif 2 and Bothaville will be combined with new upgrade
		Eldorie	23	Vandalized	Pump externally with mobile pump	Need to be refurbished
		Goudrif 1	25	No	Out of operation - Order for stolen sump pump and motor – waiting for material	Need to be refurbished
		Goudrif 2	31	Yes	In operation – cables stolen	In operation
		Groot Frank	18	Vandalized	Orders for stolen equipment done	Pump station need to refurbished
		Hospital Road	31	No	Orders for stolen equipment done – wait for material	Pump station need to refurbished
		Klein Frank	13	Vandalized	Orders for stolen equipment done	Pump station need to refurbished
		Mimosa	Not assessed	Vandalized	Not in operation	Part of new swimming pool upgrade
		Workshop	Not assessed	Vandalized	Not in operation	Electrical and mechanical need to be replaced

13	Riebeeckstad, Welkom	Western Pump station	30	Yes	3 out of 3 pumps in operation	Upgrade with 3 submersible pumps
	Bronville and Thabong	Bronville North	38	Yes	Recently refurbished, 1 out of 3 pumps working, pump station flooded due to sump pump	Sump pumps need to be replaced
		Bronville South	59	Yes	3 out of 3 pumps	In operation
		Major	44	Yes	In operation – Upgrade Sibanya Water	In operation
		Hani Park	Not assessed	Not in operation	Vandalized	Progress of Upgrade
		Old Thabong	34	Yes	1 out of 3 Pumps	Need to be upgraded MIG/FS/1385/S/ 20/21
		Phomolong village	39	Yes	1 out of 3 Pumps	Orders to repair pumps
		Power Road	34	In operation but not in use	3 Pumps in operation	Bypass water to Witpan due to the Theronia Refurbishment
		Rheederpark	54	Yes	1 out of 3 Pumps – sump blocked	Orders to repair pumps
		T8 OLD	70	Yes	2 out of 3 pumps	used until new is in operation
		T8 NEW	Not assessed	Yes	Screw pumps off – I pump in operation	MIG/FS1254/S/1 8/19 (MIS270369)
		Traffic	46	Yes	1 out of 3 pumps	Orders, pups need to be replaced
		Vida	44	yes	1 out of 3 pumps in operation	Orders to repair pumps
		T16	Not assessed	Not in operation	2 pumps	Still under construction connect to sewer line
		T16 / T8 Line	Not assessed	Not in operation	Wait for connection line	MIG/FS1379/S/2 0/20

1 0	Virginia	Duikboot	26	Yes	Submersible pumps	Pump station under refurbishment
		Gawie Theron	39	Yes	One pump in operation	Need to be refurbished
		Grysbok	46	Yes	One out of 3 pumps in operation	2 rotating assembly needs to be repaired
		Hoof Pomp Stasie	45	Yes	Motors need to be repaired,	Need Electrical and Mechanical upgrade
		Joel Park	36	Yes	One pump in operation	Need to be refurbished
		Argon	38	Yes	Make use of Flyght pump	Need to refurbish
		Birchway	27	Yes	One pump in operation	Need to replace pump and MMC panel need to be repaired
		Kitty	18	Vandalized	Not in operation	Need to be refurbished
		Meloding	27	Yes	2 out of 4 in operation	Upgrade MIG/FS1418/S/20/ 21 (MS383597)
		Northern	41	Yes	Partially in operation	Upgrade MIG/FS1418/S/20/ 21 (MS383597)
4	Hennenman/Phomolon	Bandediens	26	Yes	1 out of 2 working	Need to repair pumps
		Hennenman Main	46	yes	1 out of 2 working	Need to be refurbished
		Hertzog	44	Yes	In operation	In operation
		Sky Range/ Sky range	65	Yes	Partially – 1 pump in operation	MIGFS1182/S/17/1 9 (MIS253902)
1	Mmamahabane	Mmamahabane	41	Upgraded, but problems with constructio n make use of old P/S	Intervention needed, Inlet not on the correct level	Need to be upgraded

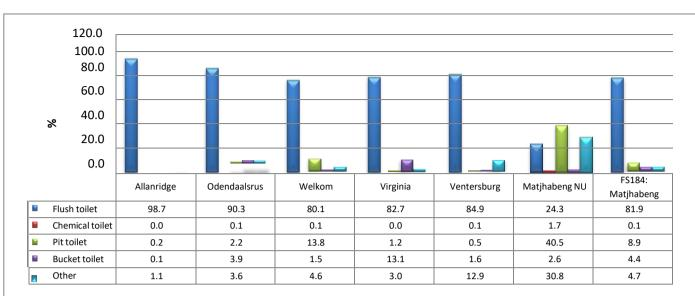
	SUPPLY SYSTEM	POTABLE WATER PUMP STATIONS / Pressure towers	COMPREHENSIVE ASSESSMENT SCORE %	IN OPERATION		
4	Welkom	Riebeeckstad Tower	33	Yes	the process to and back up received to fix i Critical Distribu	ition points - Sampled according to the SANS:
	Allanridge	Nyakalong Tower	-	Not in operation use Bypass	-	-
	Virginia	Meloding Reservoir	-	Not in operation use Bypass	Normal Maintenance schedule	-
	Ventersburg	Reservoir	-	Yes in operation	Normal maintenance schedule	-
4	Borehole	Virginia WWTW		Yes	In operation, sampled with t	Chlorinated and he blue drop program

	SUPPLY SYSTEM	PURIFIED EFFLUENT PUMP STATIONS	COMPREHENSIVE ASSESSMENT SCORE %	IN OPERATION		
8	Effluent water	Virginia Old Final	43	Yes	1 out of 3 Pumps	Pumps need to be refurbished
		Virginia Final WWTW	26	Yes	1 out of 3 in operation	Pumps need to be refurbished
		Theronia WWTW	Not assessed	No	WWTW under construction	
	Storm water	Duikweg	Not assessed	Busy with upgrade	In house Maintenance Contract	SCM
		Klippan	Harmony Mine	Yes	Harmony upgrades the Pump Station and will be monitoring it until it will be given over to the MLM	PMU and Harmony Mine

SUPPLY SYSTEM Allanridge	Allanridge	% CRR 2020 – 2021	Yes	Interim measure Partially – due to pump	Action Pan To be repaired
	wwtw	43%		stations no water is entering the Plant – Material received for in house repair- waiting for electrical cables	
Odendaalsrus	Odendaalsrus WWTW	78%	No	Totally vandalized	Need to be refurbished
	Kutlwanong WWTW	46%	No	Flooded busy with Phase 2 upgrade	Upgrade MIG/FS1226/S/18/21
Welkom	Theronia	57%	Yes	Partially – busy with upgrade to Class C Works	DWS (WSIG) Refurbishment of Theronia
	Witpan	61%	No	Harmony Mine to assist with refurbishment	Refurbishment
	Thabong	75%	No	Busy with refurbishment	Refurbishment and upgrade MIG/FS1436/S/21/22
Virginia	Virginia WWTW	43%	Yes	Partially – due to vandalism – procure material to put reactor back in operation	To be repaired
Hennenman	Hennenman WWTW	36%	No	Vandalised – need to be refurbished	Refurbishment
	Phomolong WWTW	36%	No	Vandalised – need refurbishment	Refurbishment MIG/FS1388/S/20/22
	Whites	100 %	No	Completely vandalized – busy with upgrade	Upgrade MIG/FS0927/S/12/13
Ventersburg	Ventersburg and Mmamahabane combined WWTW	37%	Yes	In operation but not sufficient	Need intervention

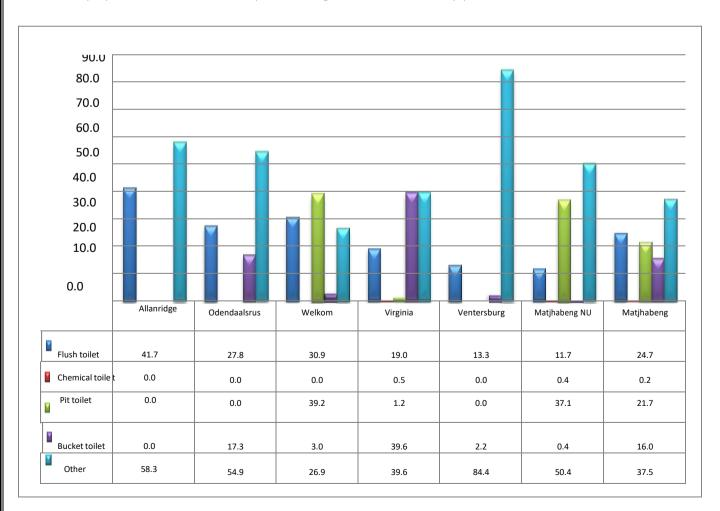
More than one-third of reticulation system is more than 40 years old. Reticulation consists mostly of vitrified clay pipes (proneto roots penetration and joint dislocation), old AC pipes used mainly on rising mains and frequent bursts have been reported. The other challenge that came with expansion of service has been the capacity of wastewater Treatment plants and pump stations. It is also important to note that one of the major challenges is a general decay of infrastructure due to its age, this ledto regular sewage spillage due to blockage and pipe brakeage. The municipality is working to have the area declared a national disaster to get assistance from nation on the issues of sanitation.

The Municipality must put in sanitation plans for this five-year Integrated development planning cycle for the refurbishment of wastewater treatment works to ensure that we provide clean environment for our people. Our Municipality has consistent challenges of collapsing sewer lines and sewer spillages due to ageing infrastructure. Expectation is that the Municipality plans around replacement of pump stations throughout the affected areas. Almost 11% of households still use buckets as a form of sanitation to the detriment of their livelihoods. These forms of sanitation have long been discarded and we need to implement fully project for total eradication of this system. There has been a programme to replace asbestos pipes with PVC pipes and expectation would be to continue replacing them depending on affordability and the acceleration of revenue enhancement strategy to get more resources to enable implementation of these programmes.



Source: Community Survey 2016-Percentage distribution of households in Matjhabeng local municipality by type of toilet facility per region

The figures above indicate that, proportion of 84.4% households in Ventersburg with no access to piped water use other forms of toilet facilities followed by Allanridge and Odendaalsrus with 58.3% and 54.9% respectively. On average, Matjhabeng local municipality has 37.5% proportion of households which uses other forms of toilet facilities followed by 24.7% proportion of households with flush toilets. Proportion of households with no access to piped water and use pit toilets is higher in Welkom with 39.2 followed by Matjhabeng NU with 37.1%. On average Matjhabeng local municipality is at 21.7% proportion of households with pit toilet usage and has no access to piped water.



Source: Community Survey 2016-Percentage distribution of households in Matjhabeng local municipality with no access to piped water by type of toilet facility per region

From the figure above, Welkom has the highest proportion of 65.8% households with pit toilet which access water from communal taps followed by Matjhabeng NU and Virginia with 50.3% and 23.7% respectively. On average Matjhabeng local municipality is at 47.1% of households with pit toilets and access water from communal taps. Proportion of households with bucket toilet usage is higher in Virginia with 47.0% followed by Odendaalsrus and Ventersburg with 34.1% and 9.1% respectively.

2.6 Road and Transportation

The municipality has well established road and transportation infrastructure. The main challenge for over the years has been maintenance of such infrastructure due to escalating cost because of its age. This has major implication to the budget of the municipality as whole. Our Municipality consist of the following types of roads, The breakdown of these roads is as follows:

Central (Welkom Area)

- Tarred roads 684 km
- · Brick paved roads 19 km
- Gravel roads 144 km
- Dirt roads ie. 210 km (no construction or blading) 83km

East (Virginia, Hennenman and Allanridge)

- Tarred roads 333 km
- Gravel roads 73 km
- Dirt roads 83 km ie (No construction or blading)

West (Odendaalsrus and Allanridge)

- Tarred roads 201 km
- Gravel roads 76 km
- Dirt roads 49 ie. (No construction or blading)

Mostly in our towns roads are surfaced and in township roads are dirt and graveled but gradually township roads are now being given attention by upgrading from gravel to surfaced road using internal and external resources (i.e., Municipal Infrastructure Grant and Public Works funds). The public transport system operating in Matjhabeng is privately owned taxis. The rail network that passes through Hennenman, and Virginia is mainline service linking the Municipality with Gauteng, KwaZulu Natal, Eastern Cape and the Western Cape. However, there is local railway network mainly servicing mines. The local railway network remains property of the municipality. Matjhabeng remains the main route of national bus services, however there are no bus service operating locally in Matjhabeng Municipality except mine workers' dedicated transport. Using recycled plastic paving bricks technology to pave our roads should be introduced to mitigate and combat plastic waste pollution.

The Municipality has an agreement with local mining using the road infrastructure to upgrade our specific road networks. Thisprocess started in the previous financial year, and we are looking to build on it for future developments. There are those inaccessible roads in townships that must also receive attention from the Municipality. In March 2019, the Municipality was hit by floods and communities were badly affected in the process. Reparations were done and it was once off. The Municipality must develop a plan to ensure that the situation is catered in case it recurs.

2.7 Electricity and Energy

The bulk electrical network is well established around the Matjhabeng area. Eskom serves all mines and all townships in the municipal area and thus there is sufficient bulk infrastructure available to serve the whole area. Main challenge however remains an aging electrical infrastructure in particular in towns where the municipality is provider.

However, a change in cost recovery and their subsidization policy has made it very expensive to electrify the rural areas, and these include farms and farming communities who need such basic power support. Matjhabeng Local Municipality will develop the Energy Resource Plan to guide and address energy needs and that will be aligned with the national plan. The Municipalityis trying level best to decrease its carbon footprint thus moving towards green economy. The municipality will into mixed energy efficient and energy generation technology to boost its capacity.

2.8.1 Household Energy/ Fuel Sources

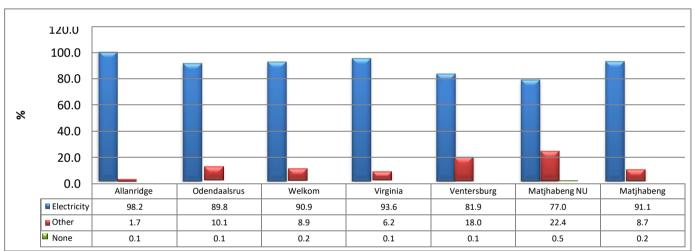
Province, District and Local municipality		Household access to electricity									
	In-house conventiona Imeter	In-house prepaid meter	Connected to other source which household pays for (e.g., con	Connected to other source which household is not paying for	Generator	Solar home system	Battery	Other	No access to electricity	Total	
Free State	108 973	76 1009	17 676	2 466	209	992	179	4 786	50 349	946 638	
DC18: Lejweleputswa	34 255	167 983	4 449	623	30	156	106	12 85	10 126	219 014	
FS181: Masilonyana	2 803	17 890	477	87	-	-	26	134	1 385	22 802	
FS182: Tokologo	1 533	7 342	203	75	-	39	-	79	561	9 831	
FS183: Tswelopele	1 147	10 864	923	118	-	-	-	33	621	13 705	
FS184: Matjhabeng	25 575	114 481	2 421	235	30	87	80	388	5 726	149 021	
FS185: Nala	3 198	17 407	425	109	-	30	-	652	1 833	23 653	

Source: Community Survey 2106-Percentage distribution of households in Matjhabeng local municipality with access to piped water on a community stand by type of toilet facility per region

The national electricity crises of 2010 and the resultant effects on South African residents and the economy has highlighted how highly reliant we are on electricity as a source of energy. Government has committed to developing measures to promoteenergy saving, reduce energy costs to the economy, and reduce the negative impact of energy use on the environment.

The tables below illustrate that as a locality we are overly dependent on electricity as a source of energy for lighting, cooking, and heating. In fact, the statistics reflect an increase of electricity as energy source in that the use electricity for lighting has since increased towards universal coverage.

In part this can be attributed to the fact that with the gradual eradication of electrification backlogs through the household electrification programme, the number of people in our electricity network has increased. On the other hand, this displays thelack of usage of alternative source of energy to fulfil our energy needs.



Source: Community Survey 2016-Percentage distribution of households in Matjhabeng local municipality by source of energy for lighting per region

We are expected to ensure that there are no electricity disruptions because of vandalism as much as is practically possible. We know as a Municipality that we are a target by zama-zama activities throughout the Municipal area. Worst hit areas we know of are Bronville, Rheederspark, Odendaalsrus, Thabong and some sections of Kutloanong. These are hotspot areas that need attention. In some areas, there is practical overloading of the transformers due to illegal connections and the Municipality is obliged to replace such equipment as and when the problem occurs.

2.9 Waste Management

The estimated population served by the Municipality is approximately 428 843 (2016 Statistic South Africa). Out of an estimated 131 626 households, 126 709 households currently receive refuse removal services, representing 96% of the current population; of these,19 884 households receive Free Basic Refuse Removal Service, representing 15.1 % of households served. All services are coordinated by the Municipal Solid Waste Management Division, with the main office in Welkom and complemented by Eastern and Western regional offices.

The service rendered extends to all the proclaimed townships, un-proclaimed townships and to some extent to the farms as the need arises. Currently there is four permitted municipal landfill sites in the municipal area. In addition to the landfill sites, the Matjhabeng Local Municipality has one transfer station in Virginia. The department is intending to close the

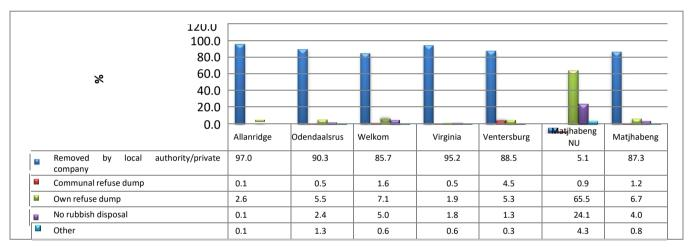
current relay station and establish new landfill site that will cater Virginia in entirety. The negotiations are underway with Harmony mine for provision of land for establishment of the new landfill site.

It should be noted that four additional privately owned landfill sites exist within the municipal boundaries mainly operated by the mines. These are not regulated by the municipality; however, it is required that the municipality, at a minimum, compile a registry of these sites and confirm that Industry Waste Management Plans are in place for all major industries within its area of jurisdiction. We need to investigate the use of waste for energy and gas in line with our adaptation and mitigation strategy to reduce the amount of waste in our landfill sites. It is also planned to use solar energy in replacement of conversional electricity at the Welkom Landfill site.

2.9.1 Refuse Removal

A similar positive trend can also be observed with the provision of refuse removal services to our residents. The number of residents with no basic refuse has significantly reduced and therefore confirming the progressive reduction of refuse removalservice backlog. The municipality makes effort to ensure that refuse removal is done at least once a week at every formalizedhousehold and from businesses and this is in-line with the national target

There are areas which do not receive the service, and these include farms and informal settlements. The reason for this is that the farms are too far from the main operational area and the quantities of waste produced are not substantial enough to warrant regular removal (cost - benefit analysis). Movement in informal settlements is a challenge in that plant and machinery cannot move freely between the dwellings. Mechanical breakdown of aged fleet often affects the weekly removal of waste.



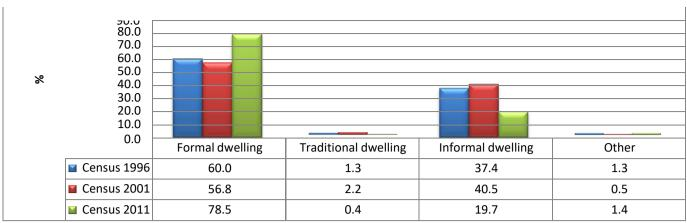
Source: Community Survey 2016-Percentage distribution of households in Matjhabeng local municipality by type of refuse disposal per region

The basic point of departure is to develop and approve an Integrated Waste Management Plan that complies with legislation. We need to know processes and systems to be followed by way of an approved integrated waste management plan. Refuse removal trucks must form part of the plan. For instance, council has already noted that we should procure needed equipment being the specialized Refuse Compactor trucks via the RT57 procurement system of the National Treasury. We need to have related equipment as part of the refuse removal plan for the 2021/2022 financial year and beyond.

The entire process is also going to augment the capacitation of the landfill sites whereby each of the four landfill sites shall have to be provided with required yellow fleet i.e Landfill compactor, Excavator, Footpad roller, Tlb, Tipper Truck and water tanker. Odendaalsrus landfill site phase one is completed and working towards phase two that will include installation of the weighbridge and vehicles storage facility. Welkom Landfill site is still being upgraded even though the upgrading thereof in abeyance due to funding.

2.10 Housing and Human Settlements

In this section, information on household composition and services will be analyzed to give an overall picture on services delivery in Matjhabeng local municipality.



Source: Census 1996, 2001 and 2011-Percentage distribution of households in Matihabeng local municipality by main type of dwelling

The above shows percentage distribution of households by main type of dwelling. In 1996, the proportion of formal dwellings was 60% followed by informal dwellings with 37.4%. Between 2001 and 2011, informal dwellings decreased from 40.5% to 19.7% whereas formal dwellings increased from 56.8% to 78.5%. With regard to traditional dwellings decreased from 2.2% to 0.4%. In respective years 1996, 2001 and 2011, the highest proportion of dwellings was found to be in formal dwellings followed informal dwellings.

The ever-increasing landgrabs is a serious problem that keeps escalating the number of informal settlements. It is therefore crucial that we cater for this specific needof providing land for human settlements in our plans. We would expect that provincial department of human settlements will consider this unique requirement of fighting the spread of the pandemic by providing decent housing. In our plans, it would be appreciated to cater for title deeds, land for residential purposes.

2.11 Recreational Services

The municipality has a well-established recreational and sports facilities. There have been a lot of investment made over the years on these facilities. This should be used as an opportunity to develop eco-friendly zones through partnerships with our sister departments and other stakeholders. This means that provincial structures shall have to be roped in to form satellites for their competencies like Free State Sport academy at Far East Multi-purpose facility in Thabong that will reach for the far east community in relation to the existing Kopano Indoor Sport Centre which housed the satellite Free State sport institute

2.12 Cemetery and Memorials

The cemeteries are currently having adequate burial space and remains with a challenge for innovate ways of managing it. The most challenging factor that the cemeteries are facing is high rate of vandalism; that almost all cemeteries does not have fence, ablution blocks and entrance gates being vandalized. The request for MIG have been put forth for repairs of such facilities.

Service Delivery Standards

Important Considerations Relating to Household Levels of Service are as outlined below

Water

- 93.7% of Households had access to piped water inside the dwelling or yard
- 1.3% used communal taps
- 1.5% used neighbor's tap
- Recorded backlogs amounted to 2503 units (2.6 % of Households)

Sanitation

- 15.0% used pits or bucket toilets or had no facility
- In 2011, most of the bucket toilets where in Virginia, followed by Hennenman and Welkom. Households without toilets occurred mostly in Welkom, as well as toilets without ventilation

Solid Waste

- 86.3% are serviced at least once a week
- 6.7% of households had their own refuse dump
- 4.0% had no rubbish disposal
- 1.2% used communal refuse dump
- Most households without Municipal Refuse Services lived in Welkom

Energy

- About 5000 urban households had no access to electricity or used another source of energy
- Very few households used alternative source of energy

Cemeteries

• The most challenging factor that the cemeteries are facing is a high rate of vandalism, that almost all cemeteries does not have fence, ablution blocks and the entrance gates are being vandalized

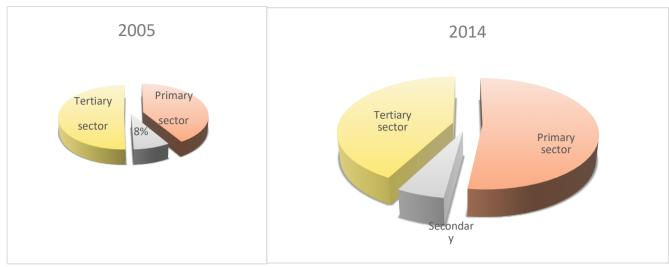
Free Basic Services

- Free basic Service were delivered to an estimated 19 537 households in 2015/2016
- 20% of household consumers received free basic water, basic electricity, basic sanitation and solid waste services

2.13 Economy structure and performance

The main economic activities in the Lejweleputswa District happened in the primary sector and the tertiary sector. The primary sector in Lejweleputswa is driven by agriculture and mining. Matjhabeng is the largest municipality in the district, and it contains most of the mining activities, especially gold mining, followed by Masilonyana with some of the gold mining and diamond mining. Recently the mining sector has been on a downward trend because of closure of many of the shafts because of high costs of production among others and the need for deep mining.

The recent decline in world commodity prices, has aggravated the situation in general with many businesses that have traditionally dependent on the mining sector either have closed or are in the process of closing. Other municipalities' primary sector relies heavily on agriculture. Alternative to the declining sector has to be explored ie Gas/renewable energy.



Source: IHS Global Insight Regional eXplorer, 2015 Sectoral composition of Lejweleputswa economy (%, current prices)

The composition of the district's economy is dominated by the primary sector at 52 percent in 2014 as shown by figure 4.4, up from 41 percent in 2005. The tertiary sector contributed 42 percent to the District's economy in 2014, decreasing by 9 percentage points from 51 percent in 2005. The secondary sector's share declined from 8 percent in 2005 to 6 percent in 2014, further indicating the difficulties that the sector is facing. Very little value adding is taking place in the region by using the vastprimary products the district has in abundance.

2.13.1 Sectoral composition of the economy

Sectoral composition is the contribution of the different sectors to total GDP of Lejweleputswa's economy. This includes all thenine sectors within an economy of a region as classified by the South African Standard Industrial Classification (SIC) of all economic activities (CSS fifth edition).

2014	Lejweleputswa	Masilonyana	Tokologo	Tswelopele	Matjhabeng	Nala
Agriculture	5.6%	6.2%	24.6%	36.9%	0.8%	17.7%
Mining	46.5%	50.3%	21.6%	1.2%	56.0%	4.7%
Manufacturing	2.5%	2.1%	2.9%	2.2%	2.1%	5.2%
Electricity	1.5%	1.2%	2.9%	2.8%	1.3%	2.3%
Construction	1.7%	2.2%	2.5%	15.4%	10.0%	17.6%
Trade	11.0%	8.3%	12.3%	15.4%	10.0%	17.6%
Transport	6.3%	5.2%	5.0%	7.8%	5.6%	11.8%
Finance	10.8%	8.4%	7.6%	10.6%	10.8%	13.9%
Community Services	41.2%	16.2%	20.7%	21.4%	11.9%	24.0%
Total Industries	100.0%	100.0%	100.0%	100.0%	100.0%	100.0%

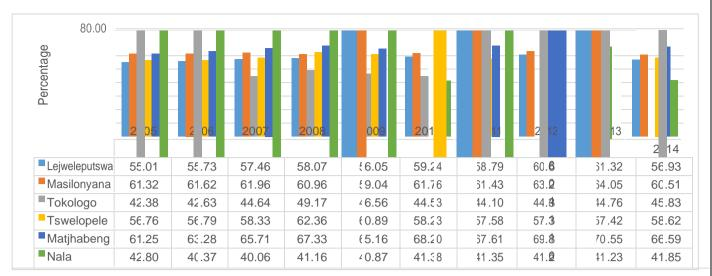
Source: IHS Global Insight Regional eXplorer, 2015-Sectoral composition of Lejweleputswa's economy by local municipalities, 2014.

The 2014 sectoral composition of Lejweleputswa as revealed by figure 4.5 points to the dominance of a few sectors in the economy of the district. According to table 5.1, the mining sector is the dominant sector with 46.5 percent of the economic activities of the district, followed by community services sector at 14.2 percent and then trade at 11 percent. The smaller municipalities of Nala, Tswelopele and Tokologo are the municipalities without mining as the dominant sector, instead Tswelopele has agriculture as the dominant sector at 36.9 percent in 2014.

Nala had government services as the dominant sector with 24 percent in 2014, whilst Tokologo had agriculture as the dominantsector with 24.6 percent in 2014. In recent years, the contribution of mining in Lejweleputswa's economy has been declining due to several reasons and recently the effect of lower world commodity prices has fueled the decline of the sector. Theshare of the primary sector in Lejweleputswa's Gross Value Add has also been on a decline, indicating a shift away from the primary sector to the tertiary sector. The community services sector is growing strongly in all of Lejweleputswa's municipalitiesand is also forecasted to grow further.

2.13.2 Tress Index

The tress index measures the level of diversification or concentration of a region's economy. The index ranges between zero and one. The closer to 0 the index is, the more diversified is the economy. The higher the index or closer to 1, the less diversified the economy, and the more vulnerable the region's economy to exogenous factors that can include things like adverse economic conditions due to natural disasters, like global warming (Wikipedia, 2015).

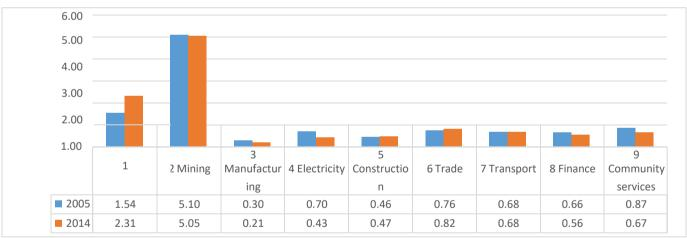


Source: IHS Global Insight Regional eXplorer, 2015-Tress index of Lejweleputswa and the Free State and its Districts

Lejweleputswa's economy has been leaning more to a less diversified economy due to its increase closer to 1 of its Tress Indexover a ten-year period as illustrated by figure 4.5. Even though Lejweleputswa's Tress Index has improved in 2014 (56.93 percent) as compared to (55.01 percent) 2005, the worst years of its less diversification were 2013 (61.32 percent) and 2012 (60.66percent).

This simply indicates fewer industries dominating the region's economy, thus the vulnerability of the region's economy to outside shocks becomes very easily. If compared to the rest of the province, Lejweleputswa is the second less diversified regional economy in the Free State after Mangaung Metro. The most diversified economy is that of Fezile Dabi among the Districts and the province is even better than all the districts.

2.13.3 Location Quotient



Source: IHS Global Insight Regional eXplorer, 2015-Lejweleputswa's Location Quotient

According to figure 4.6, above the dominant sector in Lejweleputswa is the mining sector with a location quotient of 5.05 in 2014, which has declined slightly from 5.10 in 2005. By its nature mining is more export orientated and brings into the economyof the region more money than any other sector in the region. Agriculture follows the mining sector though very small as compared to the mining sector with an increase in the location quotient of 2.31 in 2014 as compared to 1.54 location quotientin 2005. The other sectors are less concentrated in the region, all ranging less than 1 location quotient. Trade is one of a few sectors that have shown some positive growth in its location quotient from 0.76 in 2005 to 0.82 in 2014.

2.13.4 Economic Performance

The Gross Value Added by Region measures the difference between inputs into region's economy and the value of outputs (goods and services) in that region or sector.

	2005	2006	2007	2008	2009	2010	2011	2012	2013	2014
Agriculture	0.1%	-0.4%	0.0%	0.9%	-0.1%	0.0%	-05%	-01%	0.0%	0.2%
Mining	0.8%	-3.8%	-0.7%	-0.3%	-0.2%	0.9%	-1.3%	-2.2%	1.9%	- 0.3%
Manufacturing	-0.2%	-0.4%	-0.1%	0.2%	-0.2%	0.0%	-0.4%	-0.5%	-0.1%	- 0.1%
Electricity	0.0%	-0.2%	0.0%	0.0%	0.0%	-0.1%	-0.1%	-0.1%	0.0%	0.0%
Construction	0.0%	-0.1%	0.2%%	0.1%	0.2%	-0.2%	-0.1%	-0.1%	0.0%	0.0%
Trade	0.1%	-0.4%	0.2%	0.1%	-0.3%	-0.2%	-0.2%	-0.2%	-0.4%	0.0%
Transport	0.1%	-0.2%	0.2%	0.1%	-0.0%	-0.3%	-0.2%	-0.4%	-0.2%	0.0%
Finance	-0.2%	-0.5%	-0.3%	0.1%	0.2%	-0.5%	-0.1%	-0.4%	-0.2%	0.0%
Community Services	0.2%	-0.5%	0.3%	0.4%	0.1%	-0.6%	-0.4%	-0.4%	-0.2%	0.1%
Total Industries	0.9%	-6.5%	-0.2%	-1.1%	-2.3%	-1.3%	-3.2%	-4.8%	0.8%	0.0%
Taxes less subsidies on products	0.3%	-0.6%	0.2%	-0.4%	0.3%	-0.4%	1.0%	-0.6%	0.0%	- 0.1%
Total (Gross Domestic Product)	1.2%	7.1%	0.0%	-0.5%	-2.0%	-1.7%	-2.2%	-5.4%	0.8%	0.1%

Source: IHS Global Insight Regional eXplorer, 2015-Gross Value Add per Region. Contribution to total economic growth in Lejweleputswa (% point, Constant 2010 prices)

The contribution of mining, which is the dominant sector, in Lejweleputswa district's economic growth has been on a declining trajectory in the review period of 2005 to 2014 according to graphs above illustrates that although mining has been on a downward trend, 2010 saw a 0.9 percentage point increase in its Gross Value Add per Region, together with a 1.9 percentage point increase in 2013. Part of the 2013 growth in the mining sector was due to a favourable world commodity price, which has recently been not very favourable according to the recent world statistics on commodity prices.

On average total industries in Lejweleputswa are declining with the 2012 as the worst year with -4.8 percent decrease in totalfor all the industries. The contribution of community services sector' growth has declined from 0.2 percent in 2005 to 0.1 percent in 2014, indicating a general decline in the activities of the sector. The decline of community services sector could be as a result of recent policy shift to "austerity measures" of trying to reduce government wage bill. The Gross Domestic Productgrowth in Lejweleputswa is also hovering in recession for most of the review period except for 2013, with a 0.8 percent recovery.

2.13.5 Gross Domestic Product

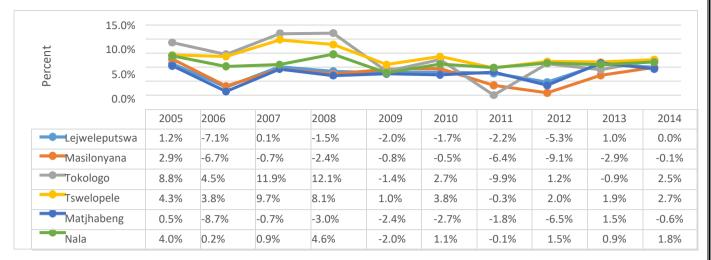


Source: IHS Global Insight Regional eXplorer, 2015-Gross Domestic Product per Region of Free State and Lejweleputswa District Municipality

The above shows that the Gross Domestic Product per Region of Lejweleputswa has been on a continuous negative territory for most of the period under review, except for 2005 with 1.2 percent and 2013 where it recovered by 0.8% percentage pointson the back of a strong mining sector which was also positive in 2013 by 1.9 percent. However, it declined further again in 2014 to -0.1 percent, and it is also expected to decline further in 2015 on the back of low worldwide commodity prices.

The negative growth rate experienced in most years in the district is affecting the district negatively and is one of the factors pushing people away from the district, leading to what can be termed economic migrants. The sustainability of the district's economy is in jeopardy because of a continued negative growth rate in the district driven by a declining mining sector and a shrinking agricultural sector. However, the provincial growth rate has always been positive except forthe 2009 recession, where it was below that of the district by -2.2 percentage points.

The best growth for the province beyond the recession was in 2012, with a growth rate of 3 percent, which was also the worstgrowth rate year for Lejweleputswa at -5.4 percent. The recession in Lejweleputswa in 2012 was driven by the mining sector with -2.2 percent and the community services sector with -0.8 percent and other tertiary sectors relying onthe mining sector. The 2014 slump is also because of low commodity prices affecting the mining sector and a general decrease in total industries of -4.8 percent.



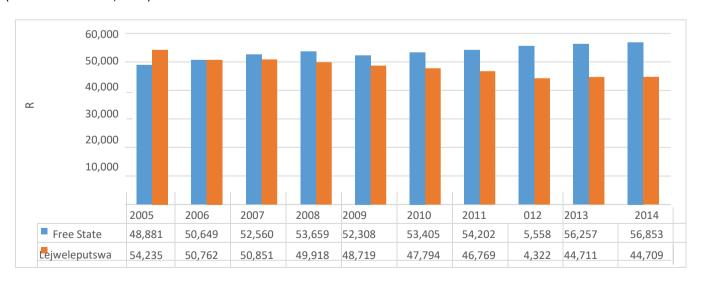
Source: IHS Global Insight Regional eXplorer, 2015- Gross Domestic Product per Region of Lejweleputswa and its municipalities

According to the figure above, the District's Gross Domestic Product per Region follows that of Matjhabeng to a large extent as compared to the rest of the municipalities. Lejweleputswa's average growth rate for the period 2005 to 2014 was -1.8 percent, which is a sign for a shrinking economy. The worst average growth rate for the district's local municipalities in the review period was experienced in Masilonyana with a -2.7 percent average growth rate followed by Matjhabeng with a -2.4 percent between 2005 and 2014. In 2008, Tokologo had the highest growth rate of 12.1 percent, which declined during the 2009 recession to -1.4 and further in 2011 to -9.9 percent making it the worst performing local municipality in Lejweleputswain 2011.

This kind of performance can only happen if there are few participants in the economy of the municipality who have a significant share of the economy. However, the average growth rate for Tokologo municipality is 3.2 percent in the review period. Tswelopele has shown the highest average growth rate in the district with a 3.7 percent, followed by Nala with an average growth rate of 1.3 percent in the same period.

2.13.6 Gross Value Add per Region per capita.

Per capita Gross Value Add per Region is a measure of the total output of a region that considers the gross domestic product and then divides it by the number of the people in the region (World Bank, 2015). It is one of the primary indicators of the region's performance (investorwords.com, 2015). It is calculated by either adding up everyone's income during the period or by adding up the value of final goods and services produced in the region during the year (Investorwords.com, 2015).



Source: IHS Global Insight Regional eXplorer, 2015 Gross Value Add per Region Per Capita of Lejweleputswa

The above graph shows the relative performance of the Free State's real Gross Value Add per Region per capita against that ofLejweleputswa from 2005 to 2014. The real Gross Domestic Product per Region per capita of the Free State is on the rise indicating an increase in the standard of living of the people of the province. It increased from R48 881in 2005 to R56 853 in 2014, which is an average increase of 16.3 percent between 2005 and 2014. On the other hand, the Gross Value Add per Regionof Lejweleputswa decreased by 17.5 percent between 2005 and 2014 i.e., from R54 235 in 2005 to R44 709 in 2014. This indicates a declining standard of living of the people of Lejweleputswa. A decline in the average standard of living in one of the regions of the province should be a course for concern for the government and policy makers.

As a proactive stance to ameliorate the devastating impact brought about by coronavirus epidemic, we need to give priority to businesses that are likely to close as a result of the situation. The kinds of interventions we prioritize would be dictated by the nature of problems encountered. We would expect that all work performed must, to a greater extent, be labour intensive to enable absorption of laid-off and employable work force staying at home. By all intents and purposes, the Municipality must develop a system that allows this absorption to take place in a manner that does not kill other companies. Government employment systems of expanded public works programmes and others must be deployed to ease the work challenges.

2.14 Educational facilities

As reflected in the plan below, there are presently a total of 275 educational facilities in Matjhabeng Local Municipality. Theseare made up of the following:

- Adult Basic Education and Training Facilities;
- Early Childhood Development Facilities;
- Further Education and Training Facilities;
- Rural / Farm Schools;
- Independent Schools;
- Private School;
- Public Schools.

In terms of the existing provision of educational facilities measured against the proposed standards, the anticipated need is indicated in the table below.

Urban Area	Population	Requ	Required		vided	Vacant School
		1 per 7 000	1 per 500	Primary	Secondary	Sites
Allanridge/Nyakallong	19 337	3	2	4	2	8
Odendaalsrus/Kutloanong	63 743	9	5	10	7	22
Welkom/Thabong	211 011	28	17	31	11	37
Virginia/Meloding	66 208	9	5	15	6	21
Hennenman/Phomolong	24 167	3	2	4	2	12
Ventersburg/Mmamahabane	11 260	2	1	3	1	5

Backlog of educational facilities per area according to Council of Scientific and Industrial research guideline

2.15 Level of Governance

The local municipality is made up of 36 wards and its Council consists of 36 directly elected ward Councillors and 36 proportionally elected Councillors. In keeping an efficiently and seamless communication with communities, the ward Councilors chairs ward committees as part of promoting participatory democracy. In the municipality's commitment to ward-based planning, we have completed the process of electing ward committees in all 36 wards in the locality such as to ensure proper consultation cascades even to the basic units in our community. Below is the detailed outline of the party seat allocation that compose council of Matjabeng Local Municipality as determined by the Independent Electoral Commision and the general votes each party received for inclusion for representation in Council.

Party Name	Total Valid Votes	Total Valid Votes / Quota	Round 1 Allocation	Remainder	Ranking of Remainder	Round 2 Allocation	Total Party Seats
African Christian Democratic Party	913	0,3841	0	0,3841	9	0	0
African Content Movement	560	0,2356	0	0,2356	12	0	0
African Democratic Change	4 267	1,7951	1	0,7951	3	1	2
African National Congress	92 640	38,9735	38	0,9735	1	1	39
African People's Convention	689	0,2899	0	0,2899	10	0	0
African Transformation Movement	1 434	0,6033	0	0,6033	4	1	1
Agency For New Agenda	211	0,0888	0	0,0888	18	0	0
Congress Of The People	1 117	0,4699	0	0,4699	6	1	1
Democratic Alliance	37 654	15,8410	15	0,8410	2	1	16
Economic Freedom Fighters	19 999	8,4135	8	0,4135	7	1	9
Forum 4 Service Delivery	520	0,2188	0	0,2188	13	0	0
Independent Civic Organisation Of South Africa	291	0,1224	0	0,1224	16	0	0
Independent South African National Civic Organisation	3 571	1,5023	1	0,5023	5	1	2
Inkatha Freedom Party	369	0,1552	0	0,1552	15	0	0
Patriotic Alliance	937	0,3942	0	0,3942	8	0	0
Patriotic Front Of Azania	402	0,1691	0	0,1691	14	0	0
Power Of Africans Unity	226	0,0951	0	0,0951	17	0	0
Vryheid front Plus	5 334	2,2440	2	0,2440	11	0	2
Total	171 134		65			7	72

Source: Independent Electoral Commission: Local Government Results 2021

Party Name	Ward		PR		Total (Ward + PR)	
	Total Valid Votes	% Total Valid Votes	Total Valid Votes	% Total Valid Votes	Total Valid Votes	% Total Valid Votes
AFRICAN CHRISTIAN DEMOCRATIC PARTY	454	0,52%	459	0,53%	913	0,53%
AFRICAN CONTENT MOVEMENT	0	0,00%	560	0,65%	560	0,32%
AFRICAN DEMOCRATIC CHANGE	2 113	2,44%	2 154	2,49%	4 267	2,46%
AFRICAN NATIONAL CONGRESS	46 035	53,08%	46 605	53,88%	92 640	53,48%
AFRICAN PEOPLE'S CONVENTION	433	0,50%	256	0,30%	689	0,40%
AFRICAN TRANSFORMATION MOVEMENT	729	0,84%	705	0,82%	1 434	0,83%
AGENCY FOR NEW AGENDA	85	0,10%	126	0,15%	211	0,12%
CONGRESS OF THE PEOPLE	424	0,49%	693	0,80%	1 117	0,64%
DEMOCRATIC ALLIANCE	18 785	21,66%	18 869	21,82%	37 654	21,74%
ECONOMIC FREEDOM FIGHTERS	9 906	11,42%	10 093	11,67%	19 999	11,55%
FORUM 4 SERVICE DELIVERY	249	0,29%	271	0,31%	520	0,30%
INDEPENDENT	2 078	2,40%	-	-	2 078	1,20%
INDEPENDENT CIVIC ORGANISATION OF SOUTH AFRICA	87	0,10%	204	0,24%	291	0,17%
INDEPENDENT SOUTH AFRICAN NATIONAL CIVIC ORGANISATION	1 801	2,08%	1 770	2,05%	3 571	2,06%
INKATHA FREEDOM PARTY	82	0,09%	287	0,33%	369	0,21%
PATRIOTIC ALLIANCE	422	0,49%	515	0,60%	937	0,54%
PATRIOTIC FRONT OF AZANIA	215	0,25%	187	0,22%	402	0,23%
POWER OF AFRICANS UNITY	102	0,12%	124	0,14%	226	0,13%
TIKWANA YOUTH POWER	0	0,00%	-	-	0	-
VRYHEIDSFRONT PLUS	2 720	3,14%	2 614	3,02%	5 334	3,08%
Total Valid Votes	86 720	100,00%	86 492	100,00%	173 212	100,00%
Total Spoilt Votes	1 259		1 259		2 518	
Total Votes Cast	87 979		87 751		175 730	
Total Voter Turnout					88 387	

Source: Independent Electoral Commission: Local Government Results 2021

PARTY	Ward/list order	SURNAME	FULL NAME	Seat type
AFRICAN DEMOCRATIC CHANGE	PR (1)	TSHABANGU	SELLO ENERST	LC PR
AFRICAN DEMOCRATIC CHANGE	PR (2)	MAILE	LEBEKO JOHN	LC PR
AFRICAN NATIONAL CONGRESS	41804001	MPHORE	ISAAC PELOKGOPO	LC ward
AFRICAN NATIONAL CONGRESS	41804002	NTHUBA	PHEELLO VICTOR	LC ward
AFRICAN NATIONAL CONGRESS	41804004	MOHAPI	LERATO ENDREW	LC ward
AFRICAN NATIONAL CONGRESS	41804005	HELEPI	ABRAHM BASSIE	LC ward
AFRICAN NATIONAL CONGRESS	41804006	KHEPENG	MOUPA ANTHONY	LC ward
AFRICAN NATIONAL CONGRESS	41804007	XABA-MONJOVO	NOMTHANDAZO EVELYN	LC ward
AFRICAN NATIONAL CONGRESS	41804008	SOTENJWA	VERONICA	LC ward
AFRICAN NATIONAL CONGRESS AFRICAN NATIONAL CONGRESS	41804010	RAMALEFANE	SANKANE JIM	LC ward
AFRICAN NATIONAL CONGRESS AFRICAN NATIONAL CONGRESS	41804011 41804012	TSUINKE MOSHOEU	SIPHO ELIAH ZACHARIAH SABATA	LC ward LC ward
AFRICAN NATIONAL CONGRESS AFRICAN NATIONAL CONGRESS	41804012	THELINGOANE	TSHOKOLO JACOB	LC ward
AFRICAN NATIONAL CONGRESS	41804014	MOOPELA	RATSIE HARINGTON	LC ward
AFRICAN NATIONAL CONGRESS	41804015	MOTLATSI	SECHABA HERBERT	LC ward
AFRICAN NATIONAL CONGRESS	41804016	MOLULA	ITUMELENG PATRICK	LC ward
AFRICAN NATIONAL CONGRESS	41804017	KALIPA	THANDISA	LC ward
AFRICAN NATIONAL CONGRESS	41804018	MARUPING	ITUMELENG ISAAC	LC ward
AFRICAN NATIONAL CONGRESS	41804019	RAMATISA	PASEKA THOMAS	LC ward
AFRICAN NATIONAL CONGRESS	41804020	MONTOELI	DROSSY BOTSWANA	LC ward
AFRICAN NATIONAL CONGRESS	41804021	NTONI	KHULUKAZI MARTHA	LC ward
AFRICAN NATIONAL CONGRESS	41804022	MAKALIANE	CHAROL LERATO	LC ward
AFRICAN NATIONAL CONGRESS	41804023	TLAKE	KGORAI RUBBEN	LC ward
AFRICAN NATIONAL CONGRESS	41804024	MPHIKELELI	MANENE ALFRED	LC ward
AFRICAN NATIONAL CONGRESS	41804026	мокнотни	SAMUEL MPHO	LC ward
AFRICAN NATIONAL CONGRESS	41804028	MOSIA	TSUPANE JOSEPH	LC ward
AFRICAN NATIONAL CONGRESS	41804029	NKONE	NTEBALLENG PORTIA	LC ward
AFRICAN NATIONAL CONGRESS	41804030	MOLEFI	MOETI	LC ward
AFRICAN NATIONAL CONGRESS	41804031	мокномо	HLOBOHANG ABEL	LC ward
AFRICAN NATIONAL CONGRESS	41804036	HANISI	CLEMENT	LC ward
AFRICAN NATIONAL CONGRESS	PR (1)	RADEBE	MATINTE CHRISTINA	LC PR
AFRICAN NATIONAL CONGRESS	PR (2)	TWALA	MASENTLE JOYCE	LC PR
AFRICAN NATIONAL CONGRESS	PR (3)	MOIPATLE	KABOTSA SARAH VENOLIA	LC PR
AFRICAN NATIONAL CONGRESS	PR (4)	MASINA	XOLILE NOMPUMELELO	LC PR
AFRICAN NATIONAL CONGRESS	PR (5)	RADEBE	MPOLAILE LYDIA	LC PR
AFRICAN NATIONAL CONGRESS	PR (6)	KHALIPHA	THANDUXOLO DAVID	LC PR
AFRICAN NATIONAL CONGRESS	PR (7)	SETABELA	MARABANE LILIAN	LC PR
AFRICAN NATIONAL CONGRESS	PR (8)	STOFILE	BHEKE	LC PR
AFRICAN NATIONAL CONGRESS	PR (9)	BUTI	MOJALEFA PATRICK	LC PR
AFRICAN NATIONAL CONGRESS	PR (10)	MANESE	SIPHO DAVID	LC PR
AFRICAN NATIONAL CONGRESS	PR (11)	MAILE	PULE EDWIN	LC PR
AFRICAN TRANSFORMATION MOVEMENT CONGRESS OF THE PEOPLE	PR (1)	TAU NQEOBO	RANTJANA DAVID	LC PR LC PR
DEMOCRATIC ALLIANCE	PR (1) 41804003	BADENHORST	MOOKHO ELISA MARGARETHA JOHANNA	LC PK
DEMOCRATIC ALLIANCE DEMOCRATIC ALLIANCE	41804009	DU PLESSIS	JOHANNES MARTHINUS	LC ward
DEMOCRATIC ALLIANCE	41804009	VAN ROOYEN	MARIA SOPHIA	LC ward
DEMOCRATIC ALLIANCE	41804027	BOTHA		LC ward
DEMOCRATIC ALLIANCE DEMOCRATIC ALLIANCE	41804032	STEYN	RENÉ	LC ward
DEMOCRATIC ALLIANCE	41804033	MALHERBE	COREEN	LC ward
DEMOCRATIC ALLIANCE	41804034	JANSE VAN RENSBURG	WERNER HENDRIK	LC ward
DEMOCRATIC ALLIANCE	41804035	SCHEURKOGEL	IGOR STEFAN	LC ward
DEMOCRATIC ALLIANCE	PR (1)	ВОТНА	PETRUS FRANCOIS	LC PR
DEMOCRATIC ALLIANCE	PR (2)	MANENYE	ARMY JOSEPH	LC PR
DEMOCRATIC ALLIANCE	PR (3)	BADENHORST	HERMANUS STEYN	LC PR
DEMOCRATIC ALLIANCE	PR (4)	LETLHAKE	THABISO WILLIAM	LC PR
DEMOCRATIC ALLIANCE	PR (5)	SCHOEMAN	ABIGAIL	LC PR
DEMOCRATIC ALLIANCE	PR (6)	PRESENTE	LUTTIGA NOMBUYISELO	LC PR
DEMOCRATIC ALLIANCE	PR (7)	JACOBS	ELLIS JAQUELINE	LC PR
DEMOCRATIC ALLIANCE		NE	JESSICA	LC PR
ECONOMIC FREEDOM FIGHTERS	PR (8)	NEL	JESSICA	1. = = =
	PR (8) PR (1)	KHETSI	LEBOHANG ELLEN	LC PR
ECONOMIC FREEDOM FIGHTERS	PR (1) PR (2)			LC PR LC PR
	PR (1)	KHETSI	LEBOHANG ELLEN	
ECONOMIC FREEDOM FIGHTERS ECONOMIC FREEDOM FIGHTERS ECONOMIC FREEDOM FIGHTERS	PR (1) PR (2) PR (3) PR (4)	KHETSI DYANTYI SITHOLE SEANE	LEBOHANG ELLEN AKHONA	LC PR LC PR LC PR
ECONOMIC FREEDOM FIGHTERS ECONOMIC FREEDOM FIGHTERS ECONOMIC FREEDOM FIGHTERS ECONOMIC FREEDOM FIGHTERS	PR (1) PR (2) PR (3) PR (4) PR (5)	KHETSI DYANTYI SITHOLE SEANE LETSELE-SETLHABI	LEBOHANG ELLEN AKHONA ANGELINE MPHONYANE LEKGOANYANE ISHMAEL SEIPATI VERONICAH	LC PR LC PR LC PR LC PR
ECONOMIC FREEDOM FIGHTERS	PR (1) PR (2) PR (3) PR (4) PR (5) PR (6)	KHETSI DYANTYI SITHOLE SEANE LETSELE-SETLHABI JAMA	LEBOHANG ELLEN AKHONA ANGELINE MPHONYANE LEKGOANYANE ISHMAEL SEIPATI VERONICAH BONAKELE LUCAS	LC PR LC PR LC PR LC PR LC PR
ECONOMIC FREEDOM FIGHTERS	PR (1) PR (2) PR (3) PR (4) PR (5) PR (6) PR (7)	KHETSI DYANTYI SITHOLE SEANE LETSELE-SETLHABI JAMA HESS	LEBOHANG ELLEN AKHONA ANGELINE MPHONYANE LEKGOANYANE ISHMAEL SEIPATI VERONICAH BONAKELE LUCAS SIBONGILE	LC PR LC PR LC PR LC PR LC PR LC PR
ECONOMIC FREEDOM FIGHTERS	PR (1) PR (2) PR (3) PR (4) PR (5) PR (6) PR (7) PR (8)	KHETSI DYANTYI SITHOLE SEANE LETSELE-SETLHABI JAMA HESS MOALOSI	LEBOHANG ELLEN AKHONA ANGELINE MPHONYANE LEKGOANYANE ISHMAEL SEIPATI VERONICAH BONAKELE LUCAS SIBONGILE TSEDISO EPHRAIM	LC PR
ECONOMIC FREEDOM FIGHTERS	PR (1) PR (2) PR (3) PR (4) PR (5) PR (6) PR (7) PR (8) PR (9)	KHETSI DYANTYI SITHOLE SEANE LETSELE-SETLHABI JAMA HESS MOALOSI PHIRI	LEBOHANG ELLEN AKHONA ANGELINE MPHONYANE LEKGOANYANE ISHMAEL SEIPATI VERONICAH BONAKELE LUCAS SIBONGILE TSEDISO EPHRAIM EMILY PEGGY	LC PR
ECONOMIC FREEDOM FIGHTERS INDEPENDENT SOUTH AFRICAN NATIONAL CIVIC ORGANISATION	PR (1) PR (2) PR (3) PR (4) PR (5) PR (6) PR (7) PR (8) PR (9) PR (1)	KHETSI DYANTYI SITHOLE SEANE LETSELE-SETLHABI JAMA HESS MOALOSI PHIRI RANTSO	LEBOHANG ELLEN AKHONA ANGELINE MPHONYANE LEKGOANYANE ISHMAEL SEIPATI VERONICAH BONAKELE LUCAS SIBONGILE TSEDISO EPHRAIM EMILY PEGGY MOLAHLEHI JACOB	LC PR
ECONOMIC FREEDOM FIGHTERS INDEPENDENT SOUTH AFRICAN NATIONAL CIVIC ORGANISATION	PR (1) PR (2) PR (3) PR (4) PR (5) PR (6) PR (7) PR (8) PR (9) PR (1) PR (2)	KHETSI DYANTYI SITHOLE SEANE LETSELE-SETLHABI JAMA HESS MOALOSI PHIRI RANTSO MAHLAKU	LEBOHANG ELLEN AKHONA ANGELINE MPHONYANE LEKGOANYANE ISHMAEL SEIPATI VERONICAH BONAKELE LUCAS SIBONGILE TSEDISO EPHRAIM EMILY PEGGY MOLAHLEHI JACOB MANGALI ELISA	LC PR
ECONOMIC FREEDOM FIGHTERS INDEPENDENT SOUTH AFRICAN NATIONAL CIVIC ORGANISATION	PR (1) PR (2) PR (3) PR (4) PR (5) PR (6) PR (7) PR (8) PR (9) PR (1)	KHETSI DYANTYI SITHOLE SEANE LETSELE-SETLHABI JAMA HESS MOALOSI PHIRI RANTSO	LEBOHANG ELLEN AKHONA ANGELINE MPHONYANE LEKGOANYANE ISHMAEL SEIPATI VERONICAH BONAKELE LUCAS SIBONGILE TSEDISO EPHRAIM EMILY PEGGY MOLAHLEHI JACOB	LC PR

Source: Independent Electoral Commission: Local Government Results 2021

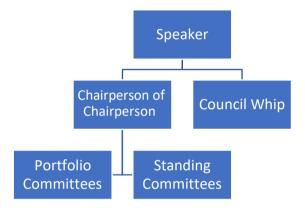
The Ward Councillors as chairpersons of ward committees convene constituency meetings on a monthly basis, so as to ensure that communities are well informed about service delivery issues and also to ensure their full participation in providing guidance in so far as their needs and council planning is concerned. The mandate for local government as enshrined in our constitution (section 152) is to among others:

- I. Promote democratic and accountable government for local communities
- II. Ensure the provision of sustainable services to communities
- III. Promote a safe and healthy environment which are climate resilient and
- IV. Encourage community participation in local government

Keeping in line with the above and promotion of good governance, the council has undertaken separation of power betweenthe legislative and administrative arms of governance. This process has sought to establish sound and independent oversight for expedient response to municipal mandate. It remains this council's commitment to pertinent level of participation, accountability, and broad representation by establishing

- I. Clear delimitation of powers between spheres of governance,
- II. Thorough Executive accountability for expedient service delivery and meaningful development
- III. Independent and inclusive representative oversight by the legislative arm.

The municipality has the following outline of governance structure



2.15.1 The Speaker of Council

The Speaker (Cllr. Bheke Stofile) is the Head of the Legislative Arm of Council and plays a coordination and management role in relation to the Section 79 Standing Committees. Other responsibilities of the Speaker, as legislated, include:

- Performing the duties and exercising the powers delegated to the Speaker;
- Ensuring that the Council meets at least quarterly;
- Maintaining order during meetings;
- Ensuring compliance with the Code of Conduct by Councillors; and
- Ensuring that Council meetings are conducted in accordance with the rules and orders of the Council.
- Presiding at meetings of the Council

2.15.2 The Chief Whip of Council

The Chief Whip (Cllr. Marabane Setabela) plays a critical role in the overall system of governance to sustain cohesiveness within the governing party and maintain relationships with other political parties. The Chief Whip is required to:

- Ensure proper representation of all political parties in the various committees.
- Maintain sound relations with the various political parties represented in Council.
- Attend to disputes between political parties and build consensus.

2.15.3 Chairperson of Chairpersons

The Chair of Chairs (**Cllr. P Nthoba**) is responsible for coordinating the work of all Section 79 Committees and works closely with and supports Chairpersons of Committees.

2.15.4 Chairpersons of Section 80 Portfolio Committees

Section 80 Committee	Chairperson
Finance	Cllr. H A Mokhomo
Integrated Development Planning, Performance, Monitoring and Evaluation	Cllr. M L Radebe
Local Economic Development, Small Business, Agriculture and Tourism	Cllr. M P Buti
Corporate Services and Good Governance	Cllr. Z S Moshoeu
Special Programs including women, children, elderly, people living with disability	Cllr. T Monjovo-Xaba
Sports, Arts and Culture	Cllr K S V Moipatle
Community Services and Public Safety	Cllr K R Tlake
Infrastructure and Technical Services	Cllr. X N Masina
Human Settlement, Land Use Management and Spatial Planning	Cllr. M C Radebe
Fleet, Disaster Management and Service Delivery	Cllr. S J Ramalefane

Section 79 Portfolio Committees perform an oversight role by monitoring the delivery and outputs of the Executive. These committees do not have any delegated decision-making powers. Functions include:

- Reviewing, monitoring, and evaluating departmental policies;
- · Reviewing and monitoring of city plans and budgets;
- Considering quarterly and annual departmental reports;

Section 79 Committee (Standing)	Chairperson
Municipal Public Accounts Committee	Cllr. T Thelingoane
Dispute Resolutions	Cllr. P Ramatisa
Rules and Ethics	Cllr. B Stofel
Standing Committee of Chairpersons	Cllr. P Nthuba
AD-HOC Naming and Renaming	Cllr. I Maruping

2.15.5 Multi-party Whipery

The multi-party whipery constitutes of all political parties represented in council. Each party selects among its Councillors a party whip, who are responsible for the management of their individual party representatives, discipline and to ensure that there is efficient cross-party coordination of council political work. This will ensure the smooth and efficient running of politicalwork of council. The current council consists of eight political parties namely, African Christian Democratic Change, African National Congress, African Transformation Movement, Congress of the People, Democratic Alliance, Economic Freedom Fighters, Independent South African National Civic Organisation and Freedom Front Plus.

No	Full Names	Role and Party Rep
1	Cllr. Marabane Setabela	Council Whip and ANC Chief Whip
2	Cllr. Igor Scheurkogel	DA Chief Whip
3	Cllr. Mphonyane Sithole	EFF Chief Whip
4	Cllr. Hermanus Pretorious	VF+ Chief Whip
5	Cllr. Molahlehi Rantso	ISANCO Chief Whip
6	Cllr. Sello Tshabangu	ADEC Chief Whip
7.	Cllr. David Tau	ATM Chief Whip

2.15.6 Administrative Structure

The municipality as guided by the Municipal Systems Act, 32 of 2000, Municipal Structures Act, 117 of 1998, and Municipal Finance Management Act, 56 of 2003, has been able to complete the restructuring of its top organizational structure. We arecurrently in the process of reviewing micro-organizational structure with all intentions to ensure that the structure responds to the strategic and operational needs of the municipality. The municipality currently has 1974 in its employ. The current staff complement of the adjusted organizational structure stands at 3678 positions. The filled positions as at 14 March 2022 was 1992 posts.

The reviewal of the staff establishment seek to comply with Local Government: Municipal Systems Act , 2000 (Act No.32 of 2000): Staff Regulations as promulgated by Minister for Cooperative Governance and Traditional Affairs on 20 September 2021. The regulations outline determination of staff establishment and the procedure thereof including the drawing of job evaluations and standards for job descriptions.

2.16.6.1 Powers and Functions

The Municipal Manager appointed by Council in terms of Section 82 of the Municipal Structures Act, 117 of 1998, and is designated as the Accounting Officer and the Administrative Head. She is also the Chief Information Officer of the municipalityand is responsible for managing the Promotion of Access to Information Act, 2 of 2000 requirements. The responsibilities of the Municipal Manager include the management of financial affairs and service delivery in the municipality. The Municipal Manager is assisted by the Executive Directors, who are head of seven municipal departments. Municipality has structured its departments in a way that each has an Executive Director appointed under Section 56 of Municipal Systems Act, 32 of 2000, for its core functions. Alignment of these functions are such that they enable a swift attainment of all our strategic and operational targets.

Position	Name
Municipal Manager	Me. Zingisa Tindleni
Chief Financial Officer	Mr. Thabo Panyani
Acting Executive Director-Strategic Support Services	Me. Dikagisho Olyn
Executive Director-Corporate Services	Dr. Vuyo Adonis
Executive Director-Infrastructure	Mr. Ntoampe Thobela
Executive Director-Local Economic Development	Dr. Sefako Ramphoma
Executive Director Human Settlement	Me Morakane Mothekhe
Executive Director-Community Services	Me Lauretta Van Wyk - Williams

2.16.6.2 Employment Equity Plans

Council in an attempt to maximize the capacity of the municipality to serve the community Matjhabeng, has committed to achieve all the employment equity goals and objectives as guided by the Municipal Systems Act, Act 32 of 2000. All these are clearly articulated in the Employment Equity Plan which is reviewed and reported annually as annexure to this Document.

2.16.6.3 Skills Development Plan

The municipality aligns itself with the requirements of the Skills Development Act of 1998, which clearly states that the employer must plan and implement learning programs that will enable employees to acquire skills and qualifications that will enhance their performance at contribute to the organization's optimum functioning. Workplace Skills Plan (WSP) is an annexure to the Integrated Development Plan.

2.16.6.4 Stakeholders Consultations

The Office of the executive mayor is embarking on an extensive interaction program with numerous stakeholders with the intention to build social partnerships that will improve on adequate and broad community-based planning. This places all stakeholders and communities the center of our planning for the next five years. This consultation is greatly strengthened by the ongoing election of ward committee which will be included in this document once the Office of the Speaker complete the process. 36 wards have already elected ward committees, a further process of allocation of portfolios as led by ward Councillors will be concluded in finalization of this process. These committee list will be included here once completed and received from the office of the Speaker.

BUSINESS COMMUNITY	
Host LED Summit	Business Opportunities for Women in business
Fair Land Distribution and Equal Allocation for all People	Have an Investment Summit
Consider Skills Transfer	 No More Outsourcing of basis Services
 Equal Opportunities for business providers and payments 	 Pay business providers within reasonable time (30 Days) in event of non-payment, municipality must issue notice
Municipality to develop 100 new businesses	 Mayor's Office to report back quarterly on new developments and challenges
Payment of Sedibeng and Eskom to be prioritized	Businesses must pay for services to help Municipality deliver services
Inspection to be made before any payment	Input on the economic cluster to revitalize LED

TRADITIONAL HEALERS	
Water Challenge Due to Rain	Encourage Patients to pay services
Road Maintenance	Cleaning Services
Refuse Removal	Use of social media to Communicate
Repair Sewer Treatment Plant	Deliver Quality Service
Job Creation	Implement By-laws
Provincial Government to assist with yellow Fleet	Cleaning Campaigns
Respect Covid-19 regulations	Humble, respect and work with people
Use radio to Invite	•

SPORTS FRAATENITY/FEDERATIONS			
Upgrading and maintaining of facilities	Security at Sports facilities		
Forge unity and maintain Partnership with sports fraternity	 Honour Outstanding Sports Stars, both legends and current stars 		
Revive Sports, Arts and Culture	Promote Sports, Arts and Culture		
Host quarterly Consultations	There are No facilities in Ventersburg and Allanridge		
Venue and Funding for Softball	Utilize open spaces for sports activities		
Organize Annual Sports Summit	Sports Council		

Go	ldfields TVET	
•	Memorandum of understanding between TVET and Municipality	In-service or vocational training
•	Awarding of Assets by harmony	Find Capacity Investors
•	Increased Focus on Skills Development	Link Students with economic opportunities in our space
•	Raise awareness of the Entrepreneur Centre through office Ward Councillors	TVET to Expand to Ventersburg, Hennenman and Odendaalsrus in order to accommodate number of applicants

Business Forum			
Fixing of Potholes	Reliable refuse collection		
Correct billing	 Sewer Spillage to be attended to and avoid pumping into stormwater drainages 		
Smart City/ Safe City initiative	 Adjustment on the Rate and taxes charged 		
Explore the growth in the engineering sector in Matjhabeng	Build Social Partnerships fpr development		
Tourism attraction to be focal point in LED	 Commission a technical report on critical issues for intervention 		

Department of Health			
Access Road to Bophelong Road	Fix Stormwater Drainages and canal		
Access Roads to Farms	Blading and gravelling of roads		
Signages directing to local Clinics	Approve that we can Setup Signages for Clinics		
Security at Clinics	All Clinics in our vicinity		
Minor Plumbing and Electricity Challenges at Clinic	All Clinics e.g. Pipe burst in Riebeeckstad Clinic		
Site Identification for Clinics	Provide available Sites for Clinics		

Disabled People of South Africa		
Accessible RDP Houses	People with Disability to get houses that accommodate their disability	
Self-help Group workshop Premises	Allocate sites or old municipal buildings for such this	
Employment (EPWP, CWP and Municipality)	 Municipality must comply with the 7% recommendation for future employment 	
 Accessible Service Delivery and Information to people with Disability 	 Conduce working environment for people with Disability (Braille for reading and universal access to buildings) 	
Establish Disability Desk for Municipality	Fast track establishment of the Municipal desk	
Preferential procurement	 For persons with disabilities and previously disadvantaged 	

1. CONSTRUCTION AD MAINTANANCE OF ROADS

- Constantia needs to be re-constructed from entrance to end of the street
- Road Between Indoor Sports Centre to Setshabelo Primary School needs Maintenance
- Dan Khoabane Street needs Maintenance
- Thedingoane Street needs maintenance for whole street

2. PICK UP POINT AND DROP OFF POINT

- Constatntia Road, Nkoane Road and Mangosuthu Buthelezi Road are not user friendly at all for the taxis to off load and pick up
- Side Parking with Shelters needs to be erected on the above-mentioned roads for the convenience of the Taxi Industry and the commuters as well as other road users

3. Welkom CBD

• The Roads in this area also not user friendly at all for the Taxi Industry and commuters

4. Mothusi Road

 All the Streets along the Mothusi Road need to have Drop Off and Pick up points to be user friendly both for taxi Industry and the commuters

5. ERECTION OF TAXI RANKS

- Kort Street Rank needs construction to meet the required starndards for the Taxi industry
- Erect Taxi Rank at Bopngani Hospital
- Erect Taxi Rank in Thabong Far East, Corner Nkoane and Mangosuthu Roads.

Kgatelopele Taxi Associations

- 1. Erection and Upgrading of Taxi Rank
- Temporary Taxi Rank in Odendaalsrus as the one being used currently is in an unsafe area
- Taxi Rank in Kutlwanong has an are no being used for commuters
- Safety at the Taxi rank in Kutlwanong
- Meter and transformer at the Kutlwanong not working
- No electricity at the rank

2. Rehabilitation of Roads

- Duplesis Street (From R34 K6 to R34 near Tshepong) needs to be rehabilitated
- The roads need to be resealed and potholes closed
- Paving from K7 to K10

3. Shelter for Commuters

- Some Main Streets need shelters for commuters
 - 4. Relocation for temporary use
- Relocation to Erf:
- Temporary use of the erf formerly used by Greyhound for parking or the stand opposite Dr Makgata

2.16.6.5. Consolidated Community Priorities

Water

Most fundamental challenges ranged from continuous pipe bursts, water leakages, replacement of water meters, connection to individual dwellings and communal taps for informal settlements. The billing system and discrepancies on estimates applied in billing and turnaround time for correction of the same came as sharp concern more especially in suburbs

Sanitation

The main problem as highlighted under sanitation is overall collapse of sewer lines, sewer spillages, sewer pumped into stormwater channels/canals contaminating environment. Eradication of bucket system to avoid further air quality contamination around informal settlements

Electricity

Under electrical challenges confronting communities in Matjhabeng the following were raised as key challenges. Electrification of newly formalized settlements, fixing of streetlights, erection of high mast lights and maintenance of the existing ones, combating cable theft to reduce the effect on communities.

Roads and stormwater

Roads in the municipality remain a concern as raised by a consistent number of people. Challenges range from potholes, resealing of roads, need for paving, tarred roads and mostly blading and graveling of streets. Naming and renaming of streets is an issue also needing urgent attention.

Waste management

Inconsistent collection of waste resulting in huge heaps of illegal dumping is a consistent outcry from communities and the need to have necessary specialized trucks for waste management. Communities encouraged that each town must have their own trucks to ensure the backlog on this matter is addressed urgently

Human Settlements

Challenges in this area of priority are formalization of informal settlement, land grabs, connection of service to settlements, tittle deeds and the need for RDP housing. Pressing need for deregistration and registration of sites as well availing sites.

LED (Local Economic Development)

The Local economic development challenges as raised previously range from support, training, and funding of SMMEs, need for SLPs (Social Labor Plans), creating an environment for investor confidence, timeous payment for services rendered to the municipality. Need for business sites, food security, food gardens, job creation shopping complexes or centers. Communities also raised the need for operational stalls for small businesses around the CBD and township economy as an area needing attention. Furthermore, they appreciated initiatives to draw more investors to our area and expressed satisfaction with the steady progress of cleaning our CBD.

Education

Need for more TVET colleges, experiential training, bursaries, and continued support with NSFAS funding. Diversifying mechanisms for education by building empowerment centers to provide training, rehabilitation, and skilling of different sectors in our communities

Health

Communities are calling for refurbishment of clinics, erection of new health facilities, improved access to health care facilities by expanding service hours, employment of more staff to manage the substantial numbers that make use of the public health System

Community facilities

Establishment of multipurpose centers, church facilities, sports facilities, community halls which is a key challenge also raised by Councillors as a problem for them when they need to have community meetings. A major concern in this regard is the maintenance of existing facilities.

Safety and Security

Visible policing, new Police stations to cater for the growing developments in various towns and the enforcement of By-laws are major challenges raised. We should also prioritize the guarding of our key infrastructures against vandalism and theft. Grass cutting, cleaning of open spaces and renovations of abandoned buildings to reduce crime as some are used as a haven for thugs and drug syndicates

2.16.6.6 Community priorities for 2022/2023 financial year per Ward

WARD 1		
PRIORITY	PROBLEM STATEMENT	AFFECTED AREA
1. Water	 Leakages and replacement of meters Connection water meters Boreholes 	Entire wardGroenpuntEntire Ward
2. Sanitation	 Collapsed infrastructure 	All Location
3. Electricity	 Need for 6 High mast lights Need for 1 High mast light Need for 1 High mast light 	Groen punt, Old Location and TownMatseripe SchoolR 70 section
4. Road and stormwater	 Need for gravelling of streets Need for gravelling, paving and storm water Fix potholes 	GroenpuntOld location & PhahamengEntire Ward
5. Waste management	 Collapsed sewer network Need for Dustbin Clean dumping sites 	Entire Ward Entire Ward
6. Human settlement	Site Allocation	Build RDP Houses at Groen Punt and remaining Areas
7. LED	SMME support, training, and fundingBusiness Sites	Entire WardEntire Ward
8. Education	 Bursaries, Learnerships and Internships Build High School 	Entire WardBetween Groenpunt and thola ngwana
9. Health	 Maintenance, refurbishment, and erection of new facilities 	Expand Mmamahane ClinicBuild new Clinic between Groenpunt

		and Thola Ngwana
10. Community facilities	 Maintenance, refurbishment, and erection of new facilities Reconstruction of Mmamahabane Hall 	 Fencing of Local Stadium Reconstruct Mmamahabane Hall
11. Safety and security	 Visible Policing at municipal Facilities Build New Police Station 	Entire WardMmamahabane

RIORITY	PROBLEM STATEMENT	AFFECTED AREA	
1. Water	Fix leakages and replace metersFix Water Pressure Challenge	Entire WardSlahluwe Ext 1	
2. Sanitation	Sewer Spillages	Entire Ward	
3. Electricity	 Fix and erect new High Mast Lights 	Area of Kheleng High School	
4. Road and stormwater	 Resealing of tarred Road Graveling of streets Need for paving of access roads with storm-water drainages 	Entrace of PhomolongAll streetsAll streets	
5. Waste management	 Remove Illegal dumping inconsistent refuse collection Grass Cutting Provide Dustbins 	Entire Ward	
6. Human settlement	 Tittle Deeds Deregistration and registration of Sites RDP Houses Rezoning of site 	Entire Ward	
7. LED	 SMME support, training and funding 	Entire Ward	
8. Education	Bursaries, Learnerships and Internships	Entire Ward	
9. Health	2 Mobile ClinicsBuild Clinic	 Lesilo and Madichakane area Kheleng next to Royal Stars Ground 	
10. Community facilities	Build Sports Centre	Next Kweetsa Primary School(Tigers Grounds)	
11. Safety and security	 Visible Policing and By-law enforcement Build Police Station 	Entire WardSkoti Mpate VD	

WARD 3		
PRIORITY	PROBLEM STATEMENT	AFFECTED AREA
1. Water	 Water Leaks Replacement of worn-out meters Low water pressure resulting in water cut Correct Billing 	Water infrastructure to be established in Motseki Extension 5 and 6. Replacement of worn-out pipes and replacement of faulty valves in Hennenman and Whites Installing of water meters in all unmetered areas
2. Sanitation	 Bucket eradication Ablution facilities in town Collapsed Sewer network 	Upgrading of sewer outflow station in Hennenman Upgrading of sewer network in Phomolong, Whites and Hennenman Sewer infrastructure to be established in Motseki Bucket eradication in Phomolong
3. Electricity	 Need for replacement/maintenance of High mast lights 	Placement of High mast lights in Motseki extension 5 and 6

	Need for fixing of streets lights	Replacement/maintenance of faulty high mast lights in Phomolong
		All streetlights in Hennenman and Whites to be maintained and replaced where necessary.
		Replacement of worn-out and broken electricity poles with new ones and systematic replacement of copper cables with ABC (Arial Bundle Conductor) cables in Hennenman and Whites.
		Upgrading/replacing/painting of rusted and broken substations and mini-substations and electrical boxes in Hennenman and Whites
4. Road and stormwater	Need for replacement of road signs	Replacement of road signs in Hennenman and Phomolong and Whites.
	 Need for graveling of streets Need for paving of access roads Need for fixing of potholes 	Placing of speed bumps in Totius, Maryna, Steyn and Schlebusch streets.
	Blading and Gravelling of roadsPaving of StreetsResealing of main roads	Paving/tarring of streets in Phomolong and fixing of potholes and road infrastructure
		Fixing of potholes or resealing of streets in residential areas in Hennenman and Whites.
		Fixing and resealing of access roads to Hennenman, Whites and Tiger Milling with specific reference to Dr van der Bijl road.
		Resealing of all main arterial roads in Hennenman, i.e. Steyn, Maryna, Voortrekker and Beyers streets
		Establishing of a formal road infrastructure in Motseki.
5. Waste management	 Clean Illegal dumping Sites inconsistent refuse collection Grass cutting 	Cleaning of all illegal dumping sites in Hennenman and Phomolong
	Clean open spaces	Attention to regular refuse removal and facilitating a paid service for the removal of building rubble and garden refuse.
		Cleaning and maintaining of all open spaces and maintaining sidewalks. Cleaning, at cost, of all privately owned stands or fining of residents who does not adhere to Municipal regulations to keep their properties clean.
		Proper managing of land fill site. Grading of access road to the landfill site.
6. Human settlement	Provision of SitesProvision of RDP Houses	Allocating of sites in Motseki.
	Tittle deedsDeregistration and registration	Provisioning of sites at Whites.
7 150	of Sites	Redistribution of abandoned sites in Motseki and Phomolong
7. LED	 SMME support, training, and funding Business Sites Job creation Opportunities 	Around the Ward
8. Education	Bursaries, Learnerships and internships Skills Development Programs	Youth and Graduates
9. Health	Maintenance, refurbishment,	Around the Ward

	and erection of new facilities	
10. Community facilities	Maintenance, refurbishment, and erection of new facilities	Maintenance and refurbishment of pavilion and facilities at Unie Park
		Maintenance of Hennenman Community Hall
		Refurbishment/demolishing of old Fire Station and investigation the possibility of establishing a park with ablution facilities and a playground
		Establishing of a playground for children in Motseki
		Redevelopment of unused Taxi-rank in Phomolong
		Refurbishment and upgrading of Sport facilities in Phomolong
		Creating of sport facilities in Whites
		Refurbishment of Phomolong Community Hall.
11. Safety and security	 Visible policing By-law enforcement Police station 	Working closely with CPF to protect Municipal infrastructure
	• Folice Station	Strengthening of Municipal security and By-Law enforcement to ensure proper enforcing of Municipal by-laws. Promulgation of fines in order for fines to be issued by by-law enforcement department
		Creating a facility to provide safe parking for heavy duty vehicles currently parking in residential and business areas in Hennenman

RIORITY	PROBLEM STATEMENT	AFFECTED AREA
1. Water	Need for water reticulationNeed for water meters	 All Rezoned squatter camps Install meters in Calabria and eureka Park
2. Sanitation	Eradication of bucket systemsCollapsed sewer lines	 Z Bazaar in Eureka Park White City and lower Calabria
3. Electricity	 Need for fixing of all High mast lights Electrification and development of farms 	 Calabria and White city All Farms in the ward up to whites
4. Road and stormwater	 Need for paving of roads Need for speed humps 	 Calabria and Zac Bazaar Makoko Drive and Sampi Street (Humps) All of Chris Hani Section Eureka Park (Monte Carlo)
5. Waste management	Illegal dumping and inconsistent refuse removal	All over the ward especially white city and lower calabria
6. Human settlement	 Need for registration and deregistration of site Need for reconstruction of dilapidated 2 room houses Rezoning of farm into residential area 	CalabriaWhite City
7. LED	SMME support, training, and funding	SMMEs in the ward
8. Education	Need for bursaries, learnerships	Youth in general
9. Health	 Maintenance, refurbishment, 	Clinic in Calabria

	and erection of new facilities	
10. Community facilities	 Need for development of a gym park Need for community hall Need for renovation of stadium 	 Meloding Stadium Parks in Eureka and White City Community Hall in Calbria Blading of Sports Grounds in ward
11. Safety and security	Visible Policing and By-law enforcement	Community Policing Forum Anti-Drugs and Gang Campaigns

IORITY	PROBLEM STATEMENT	AFFECTED AREA
1. Water	Water leakages and replacing of meters Fix Meters	Melody, Senzela and Sloja Nkandla and old hostels
Sanitation Electricity	 Collapsed sewer networks Maintenance of high mast lights and Street lights Fix meters 	 Merriespruit Complex and old Hostels Entire Ward Meters at old Merrriespruit Merriespruit and Goldstein Hostel
4. Road and stormwater	 Attend meter Bypassing Need for resealing of all tarred roads Need to erect speed humps Need for fixing of roads under the bridge Naming and renaming of streets 	 Entire ward Paving at Stilte Park
5. Waste management	 Paving of streets Clean Illegal dumping Site Attend inconsistent refuse collection Grass Cutting and Tree Cutting Provide dustbins 	Entire Ward
6. Human settlement	 Need for residential and church sites Rebuilding of dilapidated houses and toilets Tittle deeds Deregistration and Registration of Sites 	Next to Meloding taxi rank
7. LED	 SMME support, training and funding Need for shopping mall Need for business sites Refurbish vandalized Municipal Buildings for business complex Monitor Stall at the ranks Support at the Youth Hub Containers 	Entire Ward
8. Education	 Need for skills/Youth development Centre Allocate Bursaries Per Ward Seta Trainings Support for disability School 	 Gold Stein hostel Allocate Bursaries Equally Youth in the ward
Health Community facilities	 Expand Clinic Maintenance, refurbishment, and erection of new facilities (Halls and Library) 	Meloding Clinic Entire Ward
11. Safety and security	Visible Policing and By-law enforcement Security at the Clinic Permanent Municipal Security at Municipal Buildings Engage Department to appoint Security for their	 Entire Ward Meloding Clinic All Municipal Buildings All government Facilities

WARD 6	DDODLEAA CTATEAAFAIT	AFFECTED ADEA	
PRIORITY	PROBLEM STATEMENT	AFFECTED AREA	
1. Water	 Water leakages and replacing of meters 	 Marematlou, Dieketseng and Meloding high VDs 	
2. Sanitation	 Collapsed sewer networks and spillages 	Marematlou and Meloding VDsConnect Dieketseng VD	
3. Electricity	Fix and erect high mast lights	Entire WardErect high mast light at Marematlou	
4. Road and stormwater	 Need for paving and graveling Need for speed humps Fixing of potholes Resealing of Roads Blading and gravelling 	Entire Ward	
5. Waste management	 Illegal dumping and inconsistent refuse removal Grass cutting Provide Dustbins 	Entire Ward	
6. Human settlement	Residential SitesRDP HousesTittle deeds	 Formalize OR Tambo section Entire Ward Entire Ward 	
7. LED	 SMME support, training and funding Corporatives Bring NYDA, SEDA offices 	Entire Ward	
8. Education	 Need for skills Centre Bursaries, Learnerships and internships 	Entire Ward	
9. Health	 Maintenance, refurbishment of Clinic 	OR Tambo Clinic	
10. Community facilities	 Maintenance, refurbishment, and expansion of Multipurpose Indoor Centre Close unnecessary passages 	Phase 2 of the Project	
11. Safety and security	 Visible Policing and By-law enforcement Satellite Police Station Close Passages 	OR Tambo Entire Ward	

WARD 7			
PRIORITY	PROBLEM STATEMENT	AFFECTED AREA	
1. Water	Need for house connectionsReplace worn-out meters	Whole of AlbanyEntire	
2. Sanitation	Bucket Eradication for 27 sitesNeed for sewer network	Unit 3 and Joe Slovo	
3. Electricity	 Need 2High mast lights Fix and maintenance of High mast light Reinstall High mast light 	Joe Slovo and unit 3Entire WardSave more area	
4. Road and stormwater	 Need for paving and tarring of roads Need for grading of roads Cleaning and erection of stormwater canals and drainages 	 Entire Ward Urgent attention for Albany and Madukuza Street 1607 Entire Ward 	
5. Waste management	 Illegal dumping and inconsistent refuse removal Grass cutting Provision of Dustbins 	Entire Ward	
6. Human settlement	Sites,RDP HousesTittle deeds	Entire Ward	

	Deregistration and registration of sites	
7. LED	SMME support, training and funding	Entire Ward
8. Education	 Need for skills Centre Bursaries, Learnerships and internships 	Old PhamisanangFor Youth, Elderly and Disabled
9. Health	Build Clinic or 24hrs Medical Centre	Albany Area
10. Community facilities	Need hall	Space to be Identified
11. Safety and security	Visible Policing and By-law enforcementMobile Police Station	Around WardAlbany Area

WARD 8				
PRIORIT	Υ	PROBLEM STATEMENT	AFFECT	ED AREA
1.	Water	Fix and replace old meters	•	Entire Ward
2.	Sanitation	 Sewer Spillages 	•	Entire Ward
3.	Electricity	 Need for 4 High mast lights 	•	Entire Ward
4.	Road and stormwater	 Need for fixing of potholes Need for speed humps Need for storm water drainage systems Resealing of roads Paving of roads Cleaning and Maintenance of Stormwater canals and Drainages 	•	Entire Ward Paving in Saaiplas and Harmony Project Entire Ward
5.	Waste management	 Illegal Dumping Provide Dustbins Refuse Collection Grass Cutting and trees 	•	Entire ward
6.	Human settlement	RDP HousesProvision of sitesTittle deeds	•	Paving in Saaiplas and Harmony Project Entire ward Entire ward
7.	LED	 SMME support, training and funding Corporative Agricultural land Ensure people in Nkandla and Masimong pay for services 	•	Entire Ward Entire Ward Harmony and Saaiplas area
8.	Education	Bursaries, Learnerships and internships	•	Entire ward
9.	Health	Security	•	Secure the Clinic
10.	Community facilities	 Need for swimming pool Development of youth centre Need for library Need for sports facility Office for the ward Councillor Need a Community Hall 	•	Entire Ward
11.	Safety and security	Need for Police Station	•	In front of Rearabetswe Clinic

WARD 9		
PRIORITY	PROBLEM STATEMENT	AFFECTED AREA
1. Water	Fire Hydrant valve leakagesWater MetersCorrect billing	All ward 9Whole of ward 9Entire Ward
2. Sanitation	 Fixing of sewer pumps, only half working Sewage manhole covers stolen Collapsed sewer networks Sewer Spillages 	Merriespruit, old VirginiaWhole of ward 9

3. Electricity	 Need for replacement/maintenance of robots 	CBD and town
4. Road and stormwater	Repair Streetlights Need for maintenance of storm	Whole of ward 9Entire Ward
	water drainage systemsNeed for resealing of roadsFixing of Potholes	 Merriespuit (Eik Street), Tubagh drive, Kitty, Old Virgina (Begonia)
5. Waste management	 Inconsistent Refuse collection Grass cutting Cleaning of open spaces Attend to entrance of the dumping area 	Entire Ward
	 Virginia Refuse Station need to be fixed 	All wards in Virginia
6. Human settlement	 Demolition of site Tittle Deeds Deregistration and registration 	Amajuba lodgeEntire Ward
7. LED	 SMME support, training, and funding Provision of Business sites Conversion of old municipal building to be uses by local business 	Entire Ward
8. Education	 Bursaries, Learnerships and internships Training or Skills Centre 	 Entire Ward Use one of municipal site to build of use
	Training or Skins Certife	old building
9. Health	 Maintenance, refurbishment, and erection of new facilities Clinic at Municipal Building 	 Entire Ward Urgent attention needed, repainting, water pipes and fixing of ceiling.
10. Community facilities	 Refurbishment and fencing Cemetery Library needs Maintenance and up keeping of grounds Sports Facility needed for Soccer tournaments and other sports 	 Harvinia sport grounds Needs Urgent Clean up Library Old Henties school sports field
11. Safety and security	Law enforcement and security at refuse site	All Wards in virginia

WARD 10				
PRIORIT	Υ	PROBLEM STATEMENT	AFFECTED AREA	
1.	Water	Fix leakages and replace worn- out meters	Entire ward	
2.	Sanitation	 Need for maintenance of the Wastewater Treatment plant Collapsed sewer network 	Kutloanong Wastewater treatment plantEntire Ward	
3.	Electricity	 Need for 2 High mast lights Maintenance and repairs of exiting High mast lights Maintenance and repairs of Streetlights 	K9Entire WardRiebeeckstad	
4.	Road and stormwater	 Need for construction of roads, sidewalks and storm water canals Need for construction of speed humps Need for resealing and fixing of potholes in all streets Blading and gravelling of streets 	 Geneva Riebeeckstad All units in Riebeeckstad All Streets in K9 	

	or Paving	
5. Waste management	 Need for timeous garbage collection Illegal Dumping removal Provision of Dustbins 	Entire Ward
6. Human settlement	 Need for business and residential sites Deregistration and Registration of Site Tittle Deeds 	Entire Ward
7. LED	Need for SMMEs Support, training and Funding	Entire ward
8. Education	Need for Primary schoolBursaries, Learnerships and Internships	K9 Entire Ward
9. Health	Need to extend working hoursNeed for Building new Clinic	Geneva ClinicRiebeeckstad (Identify Space)
10. Community facilities	 Need for a new community hall Need for refurbishment of the public swimming pool Need for public sports facility 	 Riebeeckstad and K9 Rieebeckstad Multipurpose Sports Centre in riebeckstad(Identify space)
11. Safety and security	 Need for grass cutting and pruning of trees Visible Policing and Expansion of existing one Provision of Support for CPF 	 Entire Ward Rieebeckstad Police Station Entire Ward

WARD 11				
PRIORITY	PROBLEM STATEMENT	AFFECTED AREA		
1. Water	Communal TapsLeakages and Meters	Communal taps for MaQueens Park and DubaiEntire Ward		
2. Sanitation	Need for Bulk sewer	 Ext 15, Dubai and MaQueens Park and Rethuseng 		
3. Electricity	 Need for electrical connection Need for solar system to backup electricity 	Rethuseng (200 sites), Winnie Park, Dubai and Ma-Queens Park		
4. Road and stormwater	 Fix potholes Reseal roads Paving Graveling of Roads Clean stormwater canals and drainages 	 Entire Ward Reseal Ascension Street, Elite Street Pave Ext 15 and Rainfus Mark and Winnie Park, Dubai and Queens Park Clean Stormwater canals entire ward 		
5. Waste management	Need for dust binsClean Dumping Sites	Entire WardEntire Ward		
6. Human settlement	Deregistration of SitesAllocation SitesRDP Houses	 Ext 15 and Mandela Park Formalize Dubai and Ma-Queens Park Winnie Park, Dubai and Ma-Queens Park 		
7. LED	SMME support, training, and funding	Entire Ward		
8. Education	BursariesBuild Primary and Secondary Schools	Entire WardExt 15 PrimaryWinnie Park Secondary School		
9. Health	Build Clinic	Between Ext 15 and Winnie Park		
10. Community facilities	 Maintenance of Stadium, Community Hall, Swimming Pool, Taxi Rank and Parks Build New Hall 	Entire wardExt 15		
11. Safety and security	Build New Police Security and fencing of Graveyard	 Between Ext 15 and Winnie Park Fencing of old Graveyard Security for both Graveyards 		

WARD 12		
PRIORITY	PROBLEM STATEMENT	AFFECTED AREA
1. Water	Leakages and replacing of worn- out metersConnection to sites	Entire Ward Sandton Informal settlement
2. Sanitation	Collapsed Sewer networkSanitation for sites	Entire wardSandton Informal Settlement
3. Electricity	 Need for streetlights Maintenance and repair of High mast lights Electrification of Sandton informal Settlement 	 Mokoena street, Miltus street, Fixane street, Fonya street and rest of the ward Entire Ward Sandton Informal Settlement
4. Road and stormwater	 Need for tarring of roads Need for resealing of roads Need for graveling of roads Need for Paving of Streets Traffic Lights at Nkoane 4 way stop Speed Humps Construction of stormwater canal 	 Through the Ward The Eve Street, Mhetwa Street Mattock street, Benoni street and Entire afghanistan as well as Hundred-woman unit Benoni Street, Mattock, Afghanistan and Hundred women Canal next to Mmantshebo and others around the ward
5. Waste management	 Illegal dumping and inconsistent refuse removal Provision of Dustbins 	Entire Ward
6. Human settlement	 Allocation of sites Formalization of Informal settlement Tittle deeds 	 T6 sites Sandton Informal Settlement Phokeng and Afganistan
7. LED	 SMME support, training and funding Business Sites ICT Hub 	Entire Ward
8. Education	Bursaries	Entire Ward
9. Health	Build Clinic	Identify Space
10. Community facilities	Build a HallGrass cutting and maintenance	Identify Space Entire ward
Safety and security	 Need for Police Station 	Oppenheimer Park

WARD 13		
PRIORITY	PROBLEM STATEMENT	AFFECTED AREA
1. Water	Need taps for 390 Sites2 Communal Taps12 Communal Taps	Freedom SquareNext to Mataereng I/SGugulethu
2. Sanitation	 Collapsed sewer network 	Freedom Square
3. Electricity	 Need 2 High mast Lights Need 1 High Mast Lights Need Street Lights 	 Gugulethu Far East Multipurpose Centre Constantia, Joe Slovo, Nkoane & Albertina Sisulu Roads

4. Road and stormwater	 Need for paving Gravelling of al Streets Need Storm water 	 Tau-Tau Street THB 204, 206, 207, 208 THB 180, 183, 185, 186, 187 THB 189, 190, 191, 192 THB 194, 198, & 556 THB 209, 210, 211, 212, 929 THB 1037, 1032, 1033, 1035, 1036 THB 1039, 1040 THB 650, 651, 652 THB 677, 678, 680, 681, 682 THB 635, 636, 637, 638, 643 THB 669, 670, 671, 672, 674 THB 612, 659, 660, 658, 609, 664, 665, 666. Gravel all Streets Constantia & Joe Slovo roads, Tau Street
5. Waste management	Illegal Dumping and inconsistent refuse collection Grass Cutting	Entire Ward
6. Human settlement	 Deregistration of Abandoned Sites RDP Houses Sites 	 All Area All Area Nest to Mataereng, Freedom Square and Those living in backyards
7. LED	 SMME support, training and funding Food Gardening Project Support Jojo tanks and water Establishment of a Food Factory Establish MK Performance Plant 	 Entire Ward 2 Projects Erf 690 (Bronville Area) Welkom Airport Area
8. Education	Bursaries, Learnerships and Internships	Entire Ward
9. Health	Maintenance, refurbishment, and erection of new facilities	 Expand the nearby Clinic or erect a bigger one in the ward that caters for more people
10. Community facilities	Fencing	Fencing of Phumlani Cemetry
11. Safety and security	 Visible Policing and By-law enforcement Mobile Police Station Build new police station in the Far east area of Thabong 	Entire Ward

WARD 14			
PRIORIT	Υ	PROBLEM STATEMENT	AFFECTED AREA
1.	Water	Water leaks and meter replacementCommunal taps	Entire Ward
2.	Sanitation	 Collapse of sewer lines 	Entire Ward
3.	Electricity	Maintenance and High mast lights	Entire Ward
4.	Road and stormwater	 Cleaning of Stormwater canals Graveling of Streets Paving of Streets 	Entire ward Entire ward Entire Ward
5.	Waste management	 Illegal Dumping and inconsistent Refuse removal Grass Cutting Provision of Dustbins 	Entire WardEntire WardEntire Ward
6.	Human settlement	 Sites Deregistration and registration of sites of sites RDP Houses Tittle Deeds 	Entire Ward
7.	LED	SMME support, Training, and funding	All SMMEs in the Ward

8. Education	 Bursaries, Learnerships and internships 	Students and graduates
9. Health	 Maintenance, refurbishment, and erection of new facilities 	Clinic Services
10. Community facilities	Build HallClean ParksSports Grounds	Entire Ward
11. Safety and security	Visible Policing and Mobile Police station	Entire Ward

WARD 15		
PRIORITY	PROBLEM STATEMENT	AFFECTED AREA
1. Water	 Leakages and replacement of meters 	Entire WardMotlatsi Informal Settlement
2. Sanitation	 Collapsed sewer network and spillages 	Entire Ward
3. Electricity	Maintenance of high mast lightFix Load reduction Problem	• Unit 3 to 5
4. Road and stormwater	 Need for graveling of streets Paving of streets Resealing of Joe Slovo Need for stormwater canal 	Entire Ward
5. Waste management	 Illegal dumping and inconsistent refuse collection Greening of parks Grass Cutting 	Entire Ward
6. Human settlement	 Need for rezoning of informal settlements Need for deregistration of abandoned sites RDP Houses 	Entire Ward
7. LED	 SMME Support, training, and funding 	Entire Ward
8. Education	Bursaries, Learnerships and Internships	Entire ward
9. Health	Maintenance, refurbishment of clinic	Bophelong Clinic
10. Community facilities	Maintenance, refurbishment, and erection of new hall	Community hall near Nanabolela
11. Safety and security	Visible Policing,Police stationBy-law enforcement	Four-way stop next MphatlalatsaneEntire Ward

WARD 16		
PRIORITY	PROBLEM STATEMENT	AFFECTED AREA
1. Water	 Need for 12 communal taps Fix water leaks Replace worn-out meters 	DipudingThandananiCovid 19Entire ward
2. Sanitation	 Collapsed Sewer network and sewer spillages 	Entire Ward
3. Electricity	 Need for high mast light Electrification of 110 houses Maintenance of existing High Mast lights 	 Ext 7,8,9,10 & 11 Next to house number 29216 Block 6 (Thandanani) Setshabelo and Orange groove
4. Road and stormwater	 Need for paving of roads Need for resealing of streets Need for speed humps Cleaning Storm water canals and Drainages Graveling of streets Contruct Stormwater channels 	 Entire Ward Reseal Kabi Street, lesiba street, timothy ndaki and Tiheli Street Speed humps 29200 and 29157 Setshabelo, orange groove and Mangosuthu canals Cravel all unpaved streets Setshabelo and Block 6 (39398)

5. Waste management	Illegal dumping and inconsistent refuse collection	Entire ward
6. Human settlement	 Deregistration of sites and formalization of informal settlements 	 Formalize Phumla Mqashi, Paneng, Maxhoseng, Thandanani, Covid and waterfall Deregister and registration of sites all affected sites in ward
7. LED	 SMME Development, Training, and funding Register Labour intensive Projects 	 Youth, Women, and elderly in the ward Create Jobs for the unemployed
8. Education	 Skills Development Initiatives Bursaries, Learnerships and internships 	Youth, Women, and elderly persons
9. Health	Build Clinic Employ health workers	• Ext 8
10. Community facilities	 Need for Sports ground and Parks Renovate Indoor Sports Centre Build a Arts Centre 	Entire WardSports Centre
11. Safety and security	 Satellite or Mobile Police Station, Visible Policing and By-law enforcement 	Setshabelo Entire ward

WARD 17 PRIORITY PROBLEM STATEMENT AFFECTED AREA		AFFECTED AREA
1. Water	Water leaks, replacement of infrastructure	New meters at area of Peter Mokaba Unit
2. Sanitation	Collapsed sewer networks	 Need of replacement of sewarage at the area of Ndoyisile Xhamfu
3. Electricity	 Need for high mast light 	 Mangosuthu next to graveyard
4. Road and stormwater	 Need for paving of streets Need for repairing of roads 	 Tisha Vanga section (7 streets), Peter Mokaba (18 streets), Ndoyisile Xamfu (11 streets), Solomon Mahlangu (11 Street) Between Togo and Buthelezi Street, crossroads between Nkoane and Joe Slovo, between Nkoane and Buthelezi Street
5. Waste management	Illegal dumping and inconsistent refuse collection	Entire ward
6. Human settlement	Sites, RDP Houses and Tittle deeds	Entire ward
7. LED	SMME support, training, and funding	Entire Ward
8. Education	BursariesNeed a Library	In the ward
9. Health	Maintenance, refurbishment, and erection of new facilities	Build new Clinic and refurbish the existing one
10. Community facilities	 Maintenance, refurbishment, and erection of new facilities Need Graveyard Fencing 	 Need a multi-purpose center with sports facilities soccer, netball and rugby. Phumlani
11. Safety and security	Need a Police StationVisible Policing	In the ward

WARD 18		
PRIORITY	PROBLEM STATEMENT	AFFECTED AREA
1. Water	 Replace water meters (Old/Stolen) Repair Water leaks Water Connections 	 Entire Ward K2 & K5, Block I,2 & 4 Areas Car Washes
2. Sanitation	 Sewer network dysfunctional, 	Entire Ward

	 as a result there are sewer spillages all over ward Dysfunctional outfall sewer line Dysfunctional Wastewater treatment Plant and dysfunctional pumps 	K2 & K5 AreasK8
2 Electricity	Unblocking of Manholes Installation of outside toilests	a Fatira Ward
3. Electricity	 Repair High mast lights and streetlights Install more High mast lights, at least 5 Register unregistered Meters Create an ESKOM office 	Entire Ward
4. Road and stormwater	 Repair potholes Reseal tarred roads Upgrade roads to tarred and/ or paved roads Repair Paving where water doesn't flow when it rains Speedhumps 	 Entire ward, in particularly in busy areas like shopping centres, schools and churches Block 2 &7
5. Waste management	Remove Illegal dumping and install warning signs Inconsistent refuse collection and in some areas, it is not being collected at all Remove High grown Grass / Clump of shrubs Clean Stormwater canals and drainages Clean cemetery yards Allocate Dustbins	 ENTIRE WARD Block2, Block7 and K5
6. Human settlement	 Allocate Sites(Residential and Business) Allocate Housing (RDPs, etc), and baclog and outstanding applications Rezone Residential sites where businesses are operational De-registrations and registrations of sites Issue registered tittle deeds and assist residents without deed to obtain such Subsidies residents affected by underground water eg collapsing structures as a result of underground water Allocate land for small scale farming 	Entire ward
7. LED	 Allocate sites for entrepreneurs (Where an economic activity is envisaged) i.e. Issue Permission to occupy/Lease of Agreement Provide support to SMMEs i.e. Funding and otherwise build stall at the taxi rank for hawkers Revive local economy 	Entire Ward
8. Education	 Provide Bursaries, Learnerships and placement opportunities for graduates Build a Skills Centre Ensure safety access to schools by eliminating bushes around and all over critical institutions 	Entire Ward

	 Career Exhibitions Improve conditions of ECD centers 	
9. Health	 Clean cemetery yards Clean zoned parks Improve condition of our Clinic Improve access to the clinic Mobile Clinic visits around the ward 	Entire Ward
10. Community facilities	 Build a new community Hall/ refurbish the existing facility Rebuild the Indoor sport center Refurbish the local stadium Fencing of old graveyard sites Bring back all sporting codes 	Entire Ward
11. Safety and security	Ensure security of municipal facilities to prevent vandalism	Entire Ward

PRIORITY	PROBLEM STATEMENT	AFFECTED AREA	
1. Water	 Fix water leaks and replace water meters Connection water meters Refurbishment of the water Reservoir 	 Entire Ward LA Wesi AME and Dihwai VD for the Resevoir 	
2. Sanitation	Collapsed sewer network	Entire Ward	
3. Electricity	 Need for 5 High mast lights Maintenance of High mast Lights Need for traffic lights at intersections 	 AME, Dihwai, LA Wesi Sections Entire Ward 	
4. Road and stormwater	 Fix Potholes, Resealing Roads Paving of streets Blading and Graveling of Streets Cleaning of Stormwater canals Finish the Stormwater canal and erect two others Speedhumps 	 Entire Ward Finish Water canal between AME and Community Hall VD Construct two canal at Dihwai and Mokhothu sections 35 Speedhumps throughout the ward 	
5. Waste management	 Illegal dumping and inconsistent refuse collection Provide Dustbins Grass Cutting 	Entire Ward	
6. Human settlement	Need for relocation of residential sites Provision of Sites (Church/Business/NPO) RDP Houses (Vulnerable Groups) 2 Unfinished Houses Rebuild Burnt House Tittle deeds Deregistration and registration of sites Renovation of Elderly Houses FLISP Subsidy	 SANCO Ville Purchase a Farm (Wesselrust 58/Leclusia 70/ Uitkyk 258) between Odendaal and Allanridge for sites 5000 or more. Rezone unutilized land Entire Ward Sale Family 2192 and Selaocoe Family 2465 Nchoko Family 867 Entire Ward Whole Ward Maqhekung Zone (AME VD) For all unfinished houses 	
7. LED	 Need for piloting small scale milling SMME Support, training and Funding 	Nyakallong	

	 Hlasela containers Industrial Park Agricultural Learnerships and land for commonages Job creation through EPWP program 	
8. Education	 Need for learnerships and bursaries Need for technical high school, TVET college or satellite 	Nyakallong
9. Health	 Maintenance, refurbishment, and erection of new facilities 	Nyakallong
10. Community facilities	Build Multipurpose Sports Centre Government Complex (Hlasela Centre) (NYDA, SASSA, home Affairs, SEDA and NYDA) Refurbishment of the local Stadium Creation and maintenance of Parks Fire Station and Traffic Court	 Nyakallong Nyakallong Stadium Entire Ward Station in Nyakallong Allanridge
11. Safety and security	Visible policing, By-law enforcement and new Police station	Nyakallong

WARD 20				
PRIORITY	PROBLEM STATEMENT	AFFECTED AREA		
1. Water	Fix leaks and replace infrastructure K1	Entire Ward		
2. Sanitation	Collapsed sewer networkSewer Spillages	Entire Ward		
3. Electricity	 Need for repairing of streetlights Need for 2 High mast lights K3 and K4 Electricity Problem(Constant power off) 	 Block 1, Baleni street, Dlamini street, Du Plessis High Mast Lights in Block 1 Peake Street, High Mast Lights in Block 6 Madika Street 		
4. Road and stormwater	 Need for speed humps Need for graveling and blading of streets Need for paving of street Calvert Bridge Storm water canals Bridge from Madika Street 	 All Main Roads All Streets Finish Paving of Phumo, Lekhoaba, Mofokeng and mashele Street in Block 7 Finish Paving of Makhele and Nteo Stree Block 5 Finish Paving of Madika, Tsoela Motlalane and Mokhuoane Street in Block 6 Storm Water canal from ward 22, 2q0 and 18 		
5. Waste management	 Illegal dumping, and inconsistent refuse collection Grass cutting and cleaning of open spaces 	Entire ward		
6. Human settlement	 Need for RDP Houses Need for Deregistration and registration of sites Provision of tittle deeds Residential sites Need toilets for 3 room houses in Block 7 	Anglo Gold sites Entire Ward		
7. LED	 SMME support, training, and funding SLP Projects and mining house 	Entire ward		

	contribution to community	
8. Education	 Bursaries, Internships and learnership 	Entire Ward
9. Health	 Maintenance, refurbishment, and erection of new facilities 	Entire Ward
10. Community facilities	 Maintenance, refurbishment, and erection of new facilities Build a hall and a multi-purpose Centre 	Entire Ward
11. Safety and security	 Need for fencing of municipal offices Visible Policing Police station 	Kutlwanong

WARD 21			
PRIORITY	PROBLEM STATEMENT	AFFECTED AREA	
1. Water	 Fix water leaks and Replace infrastructure and meters 	Entire WardK5 and K6	
2. Sanitation	Collapsed sewer network	• K5, K6 and K8	
3. Electricity	 Need for 10 high mast lights Fix Street Lights and High mast lights 	K5, K6 ad K8Duplessis5390 K6	
4. Road and stormwater	 Maintenance of water canals Blading and Gravelling of Roads Resealing of Streets Paving of Streets 	 Entire Ward Entire Ward Clinic Street Old Cemeteries and School Street including K5,6 and 8 	
5. Waste management	 Need for dustbins Clean Illegal Dumping Refuse Removal Grass Cutting 	 Entire Ward Entire Ward Entire Ward Entire Ward 	
6. Human settlement	 Need for rezoning of Erven for residential sites Tittle Deeds RDP Houses Toilets 	 Ervin 6271/6272 and Space next to Sqhobong High School Entire Ward Entire Ward K8 and K6 	
7. LED	 SMME support, training, and funding Youth Job Opportunities Technical 	Entire WardIdentify space in the ward	
8. Education	Bursaries, Learnerships and internships	Entire Ward	
9. Health	Maintenance, refurbishment, and erection of new facilities	Bophelong Clinic	
10. Community facilities	Library	• K6	
11. Safety and security	Visible Policing, By-law enforcement and Police station	• K5	

WARD 22			
PRIORITY	PROBLEM STATEMENT	AFFECTED AREA	
1. Water	Need for JoJo tanks and communal tapsConnection of water meters	K10 phase 2K10 Phase 1	
2. Sanitation	Collapsed sewer networksRenovate toilets	K9 Bazabaza and K7K7 toilets	
3. Electricity	 Need for 10 High mast lights 	 High mast lights K10 phase 1 	
4. Road and stormwater	 Need for Gravelling, Blading, Paving and tarred roads Erection of stormwater 	 Entire Ward K9 Du plesis , K7 to K4(Stormwater canals) 	
5. Waste management	Clean Dumping Sites and regular refuse removalProvide Dustbins	Entire wardEntire wardAll open spaces	

	Grass cutting	
6. Human settlement	 Formalization of informal settlement RDP houses Tittle deeds Registration and Deregistration of Sites Allocation of church site and NPO 	 Phase 2 Entire Ward Entire Ward Entire Ward Entire Ward
7. LED	SMME support, training and funding	Entire Ward
8. Education	 Build Primary School Training Centre Bursaries, Learnership and internships 	School in K10K7Entire Ward
9. Health	Need for Clinic	Clinic in 1k10
10. Community facilities	Need for Sporting Grounds	Across the Ward
11. Safety and security	 Need for new Police Station 	 Kutlwanong

WARD 23			
PRIORITY	PROBLEM STATEMENT	AFFECTED AREA	
1. Water	Water connection	 Extension 18,19 and 20 	
2. Sanitation	 Need for construction of toilets 	Entire ward	
3. Electricity	Need for electrical connectionNeed for 20 High mast lights	Extension 18, 19 and 20Entire Ward	
4. Road and stormwater	Need for paving of roadsNeed for tarring of roadsGravelling of Streets	Entire Ward	
5. Waste management	 Remove Illegal dumping and inconsistent refuse collection 	Entire ward	
6. Human settlement	Sites, Housing, and title deeds	Entire ward	
7. LED	SMME support, training, and funding	All SMMEs in the ward	
8. Education	Bursaries, learnerships and internshipsHigh School	• Ext 19	
9. Health	Maintenance, refurbishment, and erection of new facilities	Extend Hani Park Clinic	
10. Community facilities	Need for establishment of multipurpose Centre	• Ext 15	
11. Safety and security	 Visible policing, by law enforcement and build police station 	• Ext 15	

WARD 24	WARD 24		
PRIORITY	Υ	PROBLEM STATEMENT	AFFECTED AREA
1.	Water	 Need for communal taps Need for repairing of water meters Fixing of pipe burst and leakages Drilling of boreholes 	Hani Park
2.	Sanitation	 Need for construction of sewer system/repairing of sewer system Cleaning of Schools Septic tanks 	Hani Park and Farm Schools
3.	Electricity	 Need for 1 New High mast light Fixing of 1 vandalized High mast light Need for electrical connection 	Hani Park
4.	Road and stormwater	 Need for construction of roads - paving & graveling Need for storm water drainages 	Hani Park

5. Waste management	 Illegal dumping and inconsistent refuse collection Provision of Dustbins Grass and tree cutting 	Entire Ward
6. Human settlement	 Need for allocation of sites Land commonages Rezoning of the un-utilized school sites for residential sited Build Primary School Tittle Deeds RDP Houses Deregistration and registration of abandoned sites 	 Informal settlements in Hani Park Entire Ward
7. LED	 Need for business site SMMEs support, training, and funding Small scale mining support for SMMEs Agricultural support, training and funding 	Entire Ward
8. Education	Bursaries, Learnerships and internshipsBuild Primary School	Entire wardOuma Tsopo Primary School
9. Health	 Maintenance, refurbishment, and erection of new facilities 	Hani Park
10. Community facilities	Need for church facilityNeed for sports ground	Hani Park
11. Safety and security	 Visible policing and By-law enforcement Police Station Police Patrols 	Hani ParkHani ParkAll Farms

WARD 25					
PRIORITY	Υ	PROBLEM STATEMENT	AFFECTED AREA		
1. 2.	Water Sanitation	 Fix leaks and replace meters Collapsed sewer network and 	•	Entire Ward Entire Ward	
3.	Electricity	 spillages Need for High mast lights Need for installation of blanket prepaid metering system Need for repairing of streetlights 	•	Phokeng and 2010 Riebeeckstad	
4.	Road and stormwater	 Need for resealing of potholes Provision for tarred road Speedhumps 	•	Berthold street, Camillia street, Craib Avenue, Elma Place, Flora, Gluckman Avenue, Jasonsway and service lanes, Kannaugh street, Lois road, Mclean street, Nathaniel street, Robert street, Ventura street	
5.	Waste management	Cleaning of empty sitesInconsistent refuse collectionCutting of grass and trees	•	Riebeeckstad Entire Ward	
6.	Human settlement	Need for title deedsRDP housesProvision of Sites	•	Entire Ward	
7.	LED	 SMME support, training, and funding Business Sites Investor attraction for job creation Establishment of a waste to energy, food and innovation green space 	•	Entire Ward Riebeeckstad	
8.	Education	Bursaries, Learnerships and Internships	•	Youth and graduates in the Ward	
9.	Health	Maintenance, refurbishment,	•	Expand or Build new Clinic	

	and erection of new facilities	
10. Community facilities	Need for community hall	Area to be identified
11. Safety and security	 Visible Policing and Bylaw enforcement Community Policing forum Police Station Grass cutting 	Entire Ward

WARD 26					
PRIORITY		PROBLEM STATEMENT	AFFECT	AFFECTED AREA	
1.	Water	 Water leaks and old meters 			
2.	Sanitation	 Collapsed Sewer network 			
3.	Electricity	 Need for High mast lights 	•	Next to 8225 and between 8183 and 8189	
4.	Road and stormwater	 Need for tarring of roads Need for resealing of streets Need for speed humps 	•	Mosunkutu street, Mr Mngoma street Molai street, Mmatsa street Leokaoke/Amosebi street, Makole street Thobi street, Mokatsana street, Mohap street, Mule street, Mngomezulu street Zulu street, Pesa street Thelingoane/Matela/Buti/James Ngake/street(Las Vegas section) Mamotsheoa/Mokoena/Mmatsa street THB 128, THB 126, THB 129, THB 131, THB 132, THB 133, THB 134, Mofubelo street THB 121, THB 123, THB 124, THB 125, Tsoeute/Khabanyane/Mokotjo/Letsita/Dn Makgalemele/Losaba Next to 4176/4246	
5.	Waste management	Illegal Dumping and inconsistent refuse collection	•	Entire Ward	
6.	Human settlement	 Need for allocation of sites Need for allocation of title deeds Need for rezoning of sites (8225) for residential sites 	•	Entire Ward	
7.	LED	 Need for food security Need for youth employment programmes 	•	Thuhloane	
8.	Education	Bursaries, Learnerships and internships	•	Entire Ward	
9.	Health	Maintenance, refurbishment, and erection of new facilities	•	Entire Ward	
10.	Community facilities	Need for sports facility	•	Losaba	
11.	Safety and security	 Visible Policing and By-law enforcement Cleaning of open Spaces 	•	Entire ward	

WARD 27		
PRIORITY	PROBLEM STATEMENT	AFFECTED AREA
1. Water	 Burst Pipe/ Valves – Turnaround time to be quicker. Jojo tanks to be checked and filled 	Full WardPaballong
2. Sanitation	Need for repairing of service line Paballong sewerage issues	 Koppie Allen, Nyala Street, Stateway, Hope Street, Volksweg, harrison Street, Graham Street, Rietbok, Murray Street, Pringle Street, Haarlem Street, De Mist Paballong Sewerage issues
3. Electricity	 Need for High mast lights Protection of Sub Stations Replacement of Street Lights 	 Need for High mast lights Protection of Sub Stations Replacement of Street Lights
4. Road and stormwater	Need for fixing/cloning of	Arrarat road, Contsantia road, Fairbain

	potholes	road, Graham street, Harlem street, Janssens street, King street, Marais street, Murrays street, Somerset street, Tempest road, Church street, Nyala street, Reitz street, Gemsbok street, Aughulas. • Entrance of Paballong
5. Waste management	illegal DumpingService DeliveryTree Trimming	 Sites to be cleared and cut – Will reduce dumping Infrequent picking up of black bags, need to stick to schedule. Municipal sidewalk trees to be cut
6. Human settlement	 Stands 	Paballong
7. LED	Business SitesGraham Street ParkHarrison Street Park	 Not filled to be distributed with plans To be upgraded with play area for kids/ Community To be cleaned and upgraded with play area for kids/Community
8. Education	Upgrading of School	Paballong
9. Health	Clinic Dagbreek	Identify site and put in motion to build clinic
10. Community facilities	 Need for cleaning and maintaining public facilities Sports Centre 	 Entire Ward Identify and build a sports area, with sufficient fields and change houses
11. Safety and security	 Need for visible Policing and a mobile Police Station Guard houses to be put at ho spots for cable theft 	DagbreekDagbreek, Doorn and Flamingo Park

WARD 28		
PRIORITY	PROBLEM STATEMENT	AFFECTED AREA
1. Water	 Burst Pipe/ Valves – Turnaround time to be quicker. Replacement of old Meters 	Full Ward
2. Sanitation	 Need for repairing of service line Paballong Sewer issue 	Entire Ward
3. Electricity	 Need for high mast lights Protection of Substations Replacement of Streetlights Fix High Mast lights 	 Entire Ward Tisha Vanga By – Pass Near Bongani Circle
4. Road and stormwater	 Need for fixing and cloning of potholes Speedhumps in Koppie alleen 	•
5. Waste management	 Illegal dumping Service Delivery Tree Trimming 	 Sites to be cleared and cut – Will reduce dumping Infrequent picking up of black bags, need to stick to schedule. Municipal sidewalk trees to be cut
6. Human settlement	 Stands Dilapidate houses that share wall and have foundation problem. Some have one door Renovate State own hose in Mxi 	 Development of the area next to bongani Build RDP Houses for all elderly people
7. LED	 Business Sites Graham Street Park Harrison Street Parks 	 Not filled to be distributed with plans To be upgraded with play area for kids, Community To be cleaned and upgraded with play area for kids/Community
8. Education	Upgrading of School	Paballong

9. Health	Clinic in Dagbreek	 Identify site and put in motion to build clinic
10. Community facilities	 Need for Cleaning and maintaining public facilities Sports Centre 	 Ward Identify and build a sports area with sufficient fields and change houses
11. Safety and security	 Visible policing and mobile police station Guard houses to be put up at hot spots for cable theft 	DAgbreekDagbreek, Doorn and Flamingo

WARD 29			
PRIORITY	PROBLEM STATEMENT	AFFECTED AREA	
1. Water	Replacement of metersFixing of water leaks	Phahameng sectionEntire ward	
2. Sanitation	Collapsed Sewer networkAttend to all spillages	Entire ward	
3. Electricity	Fix all High mast lightsProvision of Solar SystemExpand sewer pump station	Entire Ward	
4. Road and stormwater	 Need for paving of streets Need for resealing of streets Need for graveling of streets Cleaning of Stormwater canal and drainages 	Entire Ward	
5. Waste management	Illegal dumping and inconsistent waste collection Provision of dustbins Grass Cutting Consistent refuse collection	Entire Ward	
6. Human settlement	 RDP Housing Thokoza(Fix thokoza houses) Tittle deeds Sites especially for Youth Thokoza wetland 	ThokozaEntire WardEntire WardEntire Ward	
7. LED	 Need for a food garden SMME Support, Training, and funding Wifi for all households 	Kotoki ground Entire Ward	
8. Education	 Bursaries, Learnerships and internships Jojo tanks for all Schools in Thabong 	Entire Ward	
9. Health	 Maintenance, refurbishment of new facilities Connect JoJo Tank 	Thabong Clinic	
10. Community facilities	 Build Ward Councillor Office Playing Grounds Prioritize Multi-purpose Project behind Bongani Hospital Renovate Zuka baloi Stadium 	 Kotoki Entire ward and kotoki Behind Bongani Hospital 	
11. Safety and security	Mobile Station	Old Thabong Police Station	

WARD 30			
PRIORITY	PROBLEM STATEMENT	AFFECTED AREA	
1. Water	 Need for replacement of water meters Fix all water leaks and burst pipes 	Entire Ward	
2. Sanitation	 Collapsed sewer network 	Throughout the Ward	
3. Electricity	Cable theftSteet lightsHigh mast lights	Entire Ward	

4. Road and stormwater	 Need for repairing of streets Need for blading and graveling of Streets Need for paving of streets 	 Chalele street, Mmatsa street, Lecheko street, Morake street Ikaneng, Motloi (2km), Mmatsa street, Lereko street
5. Waste management	Illegal dumping and inconsistent waste collection	Entire ward
6. Human settlement	 Need for replacing of asbestos roofing for 192 houses Tittle Deeds Deregistration and Registration of Sites Provision of Residential Sites 	Entire Ward
7. LED	SMME support, training and funding	Entire Ward
8. Education	Bursaries, learnerships and internships	Youth and graduates on the Ward
9. Health	Maintenance, refurbishment, and erection of new facilities	Around the Ward
10. Community facilities	Maintenance, refurbishment, and erection of new facilities	Around the Ward
11. Safety and security	Visible Policing, CPF and By- law enforcement	Around Ward

WARD 31			
RIORITY	PROBLEM STATEMENT	AFFECTED AREA	
1. Water	Leakages and ageing metersFix water leakages	Entire Ward	
2. Sanitation	• Collapsed Sewer infrastructure	Entire Ward	
3. Electricity	 Need for repair of streetlights Need for repairing of high mast lights Need for 10 Highmast lights 	 Constantia road, Thelingoane road Thuhloane road and James Ngake Road Moeletsi Rental hostel, Jantoro Rental hostel and Seutloadi street 	
4. Road and stormwater	 Need for Paving Streets Need for Tarred Roads Blading and graveling of Streets Resealing of Roads Clean Stormwater canals and drainages 	 Mosiako street, Thebeko street, Seutload street, Church Avenue, Gani street and al entrances to rental units Chume Street Entire Ward 	
5. Waste management	 Illegal Dumping Inconsistent Refuse Collection Provision of Dustbins 	Entire Ward	
6. Human settlement	 Sites Housing and tittle deeds Land next to Hostel be made Residential Sites 	Entire Ward	
7. LED	 SMME support, training and funding Attraction of investors for Job creation Small Business be given Agricultural land Business Site 	Entire Ward	
8. Education	Bursaries, Learnerships and Internships	Youth and Graduates in the Ward	
9. Health	24hrs Operational Clinic	Area between to Dube and TCC	
10. Community facilities	 Need for upgrading of existing building Blading of Sports Grounds around the ward 	Thabong Community CentreAround the Ward	
11. Safety and security	Visible Policing	Around the ward	

WARD 32		
PRIORITY	PROBLEM STATEMENT	AFFECTED AREA
1. Water	 Need for installation for new water meters Need to repair water leakages Allowance of Non-payment of rates on a vacant site for 3 months Backfilling after fixing a burst pipe 	Entire Ward
2. Sanitation	 Collapsed sewer lines and spillages 	Entire WardHenson Street, Sandania
3. Electricity	 Need for repairing of streetlights 	Entire Ward
Road and stormwater	 Fixing of potholes 	Entire Ward
5. Waste management	 Inconsistent waste collection schedule Grass Cutting (Next to railway) Maintenance of Pieter Pan Park 	Entire Ward
6. Human settlement	 Provision of Sites Illegal occupation of flats Illegal conversion of houses to student accommodation 	Entire Ward
7. LED	SMME support and funding Illegal Flats and turning of residential houses to Student accommodation SMMEs to be given opportunity through tenders	Entire Ward
8. Education	Youth Development Programs	Entire Ward
9. Health	Need for maintenance of clinic Build new Clinic	Reitz Park
10. Community facilities	 Need for maintenance of parks and open spaces Request for Sports Grounds Youth Development Programs 	Around Ward
11. Safety and security	 Need for maintenance of traffic signs & traffic lines Need for pruning of trees and grass cutting Assistance of stray dogs 	Entire Ward

WARD 33			
PRIORITY	PROBLEM STATEMENT	AFFECTED AREA	
1. Water	 Correct billing, water leaks and interruptions 	Entire Ward	
2. Sanitation	 Collapsed sewer lines and spillages 	Entire Ward	
3. Electricity	 Fix Streetlighting lights and give total number of streetlights in the wards 	Entire Ward	
4. Road and stormwater	Fixing PotholesResealing of Roads	Entire Ward	
5. Waste management	Consistent and timeous Refuse Collection	Entire Ward	
6. Human settlement	Provision of 500 residential	Entire Ward	

	sites	
7. LED	Skills Training ProgramsSMME support, training and funding	Entire Ward
8. Education	 Training For youth and Elderly 	Entire Ward
9. Health	 Upgrading, refurbishment of clinics 	To be identified
10. Community facilities	 Maintenance of Parks Build a hall Build Empowerment Centre 	Entire WardLake view
11. Safety and security	 Need for pruning of trees and grass cutting Visible Policing Drug and Substance Abuse Campaigns Fence the lake Turn abandoned buildings to skills Centre e.g. Old BP garage building 	Entire Ward

WARD 34			
PRIORITY	PROBLEM STATEMENT	AFFECTED AREA	
1. Water	Leakage and meter replacementsCorrect Billing	Entire Ward	
2. Sanitation	Collapsed sewer	Entire Ward	
3. Electricity	Repairing of streetlightsHigh Mast lights	Entire Ward	
4. Road and stormwater	PotholesResealing of roads	Entire Ward	
5. Waste management	 Clean stormwater canals and drainages 	All Drain Covers Stolen Whole Ward 34	
6. Human settlement	 Allocation of residential sites and business sites 	Entire Ward	
7. LED	 SMME support, training, and funding Ward Based Information Sessions 	Entire Ward	
8. Education	BursariesRefurbishment of SchoolsTraining Centers	Entire Ward	
9. Health	Refurbishment of the clinic	Entire Ward	
10. Community facilities	 Need for public library Expand the Hall into a multipurpose Sports facility 	 To be identified Refurbish and expand the flamingo hall 	
11. Safety and security	Cut grass and clean open fields	Open Spaces Velds Between Houes Whole Ward 34	

WARD 35				
PRIORITY	PROBLEM STATEMENT	AFFECTED AREA		
1. Water	Need for water connectionNeed for water meters (405)Stolen Water meters	 745 sites – Phomolong village Reahola complex Odendaalsrus 		
2. Sanitation	 Need for replacement of sewer line Finalization of procurements for sewage stations (already in administration but not approved) Cleaning of manholes 	 Der Vyver Street, Bridger Street and Reahola Althea Way, Akacia Lane, Hospital Park x 2 (ward 36), Rheederspark (Lindsay Street) Whole ward 		

Electricity	 Repairing of streetlights 	• ELDORIE
2. 2.000	Repair High mast lights	Mari Cronje Street
	1 Repull Flight Hust lights	Vermaak Street
		• Conroy
		 Nieuwoudsway
		CBD (OU DORP)
		 Kalkkuil Avenue 33,43,47,100
		Waterkant Street
		Corner of Ross Street and Waterkant
		Street
		Erleigh Boulevard 6-86 Character Street
		Church Street
		President Street
		Market Street
		Van Der Vyver Street
		 Cooke Boulevard 35
		 Jan Ferreira 25,33
		Hauptfleisch
		Josias Street 100,111
		Voortrekker 57
		Ann Street
		- Ami Street
		BLOCK C (MIMOSA)
		Odendaal Street
		 Finlay Street 6,8,10,36
		Huyser Street 3
		Morgan Street 32/34
		Bruine Avenue 22
		Dirk Street 1
		RESIDENSIA
		 Altheaway
		 Iris Way 53,81,99
		Jasmyn Street 8
		Orgidie Street 9
		• Erica 9
		Kiaat Street 8.10.12
		Olienhout Street
		BLOCK A (MEULE)
		 Marilyn Street 2, 4,6,8,10,12,14
		Beatrice 7,9,15
		 Douglas Street 27,29
		Odendaal Street 2
		 Basil Street 4,6,8,10,20
		Charles Street 21/23
		Elsa Avenue 7
		• Goudrif 32,36,77
		 Van Der Vyfer Street from Taxi rank up to
		Thusanong Hospital
		Iridium Avenue 8
		Kobalt Street 10
		Mercurium Street
		BLOCK C (ODENSIA)
		Van Der Walt Street 9,11
		• Erasmus Street 13, 24
		Bettie Avenue 17Barnard Street 201 in Kalkkuil
		23.1.3.3 Street 252 III Ruinkuii
		1 in Anthony street
		1 in Brain street
	1	1
		 4 in Erleigh Boulevard

4. Road and stormwater	 Need for gravel road Fixing of potholes 	 4 in Reahola Extention 2 Jabulani Phomolong village informal settlements Skomplaas Phomolong and Jabulani Village Phomolong Village and Reahola
5. Waste management	Need for resealing of tarred road Traffic Management Speedhump and pedestrian Crossing	 Stateway to Reahola and Odendaalsrus to Correctional prison R34 Place a traffic officer to control traffic for Kids going toschool For kids crossing State Way to school and include a traffic officer to assist managing traffic Whole ward
5. Waste management	Illegal dumping and non- collection of waste Clean illegal Dumping along R30	Odendaalsrus, Phomolong & Reahola
6. Human settlement	Formalizing informal settlement Transferring property from Harmony Relocation of Reahola Residents De-Politising the issuing of sites and township establishment Selling and buying of vacant sites that are between houses	 Skomplaas & Ext 2 Reahola so that each unit can have their own municipal account Skomplaas plotting site and giving people title deeds Reahola Complex Residents
7. LED	SMME support to be decentralized Issuing informal trading permit and creating by-laws Brings Trainings to ward	 Offices in Odendaalsrus Different transportation hubs
8. Education	Bursaries Safe access to school Better school facilities (bathrooms, sport grounds) Installing water tanks for continual school operations Solar panels Rebuilding of School	 Paved walkway from residential areas to all school especially Eldoret that passed the landfill site. T.S Matlatletsa &Western Holding Primary (open space next to school to be developed as sport ground) T.S Matlaletsa, Western Holdings Primary, Reahola Creche Odensia, T.S Matlaletsa, Western Holdings Primary, Reahola Creche Western Holdings
9. Health	Expansion of clinics — Container clinics (mobile) Accessibility of health care practitioners	 Jabulani, Western Holding, Reahola On site temporary visits by government health practitioners.
10. Community facilities	 Maintenance and refurbishment of facilities Blading of Soccer and Netball Grounds Establishment of a family park Cleaning of Sidewalks 	 Reahola community center Western Holding Stadium Old Freddie's Mines sporting ground (Odendaalsrus) Per every VD

	Re – Building of Stadium	
11. Safety and security	 Visible Policing and By-law enforcement Joint CPF Committee establishment by ward based not SAPS sector based. Repairing of streetlights Spe 	Around the ward

WARD 36					
PRIORITY	PROBLEM STATEMENT	AFFECTED AREA			
1. Water	 Need for replacement of galvanized water pipes Provision of drinking water at new sites(300sites) 	Throughout the wardSkomplaas, Allanridge			
2. Sanitation	 Collapsed sewer network Provision of sanitation and sewer network at new sites 	Throughout the wardAllanridge			
3. Electricity	Need for High mast lights Provision of electricity	 Allanridge town, Odendaalsrus (Hospital Park, Eldorie) Kalkuil Village 			
4. Road and stormwater	 Need for speed humps Need for paving of streets Need for resealing for streets Reconstruction of Paving Road Reconstruction Need for graveling of roads 	Reuben Mokgosi street, Moshane Street Macheka Street and Ntsepe Street Slahluwe(katlehong main street) , 12 and 13 Taole Street, Selahluwe entrance, Eldorie Main Street, Moshane Street, Kalkui Village and Odendaalsrus cbd. Comick Ramatisa street Moshane Street, Odendaalsrus cbd mair entrance Nyakallong			
5. Waste management	Illegal dumping and inconsistent refuse collections Procurement of dustbins Grass cutting and cleaning of Parks	Throughout the Ward			
6. Human settlement	Need to complete allocation of sites and building of RDP houses Need to start allocation of sites next to Nyakallong Police Station (100 sites) Complete building of RDP houses	AllanridgeKalkuilNyakallong			
7. LED	SMME support Need of commonage Release Municipal Agricultural land to local corporative, farmers and livestock owners	Throughout the Ward			
8. Education	 Bursaries, Establish TVET college Need of school Need of crèche Need of community Centre 	 Throughout the ward Nyakallong Kalkuil Village Kalkuil Village and Nyakallong Nyakallong 			
9. Health	Maintenance and refurbishment of facilities Need Clinic	Nyakallong Selahluwe			

10. Community facilities	Maintenance and	Municipal Offices throughout the ward
	refurbishment of facilities	
	 Need of SASSA offices 	 Nyakallong
	 Old age and orphanage 	 Kalkuil
	centre	 Skoomplaas
	 Need of community hall 	 Nyakallong
	 Need of indoor sports and arts centre Need of playgrounds 	Throughout the ward
	Need of church sites	
	Maintenance of parks	 Allanridge
	Refurbishment and fencing of Municipal offices and community hall	- Allumuge
11. Safety and security	Visible policing and By-law enforcement	 Nyakallong
	Upgrading of police satellite and increasing of staff Topping of Municipal offices	 Allanridge
	 Fencing of Municipal offices and associated gates to improve security and control access of Municipal facilities 	

3 Section C-Vision, Objectives and Strategies

3.1 Our Vision

Focusing on the identified needs, development issues, priorities and predetermined objectives that are aligned to the National Development Plan and climate change policy framework, the common aspirations and local identity of all concerned parties which gives a form of a picture of the "preferred future", a statement that describes how the future will look like if the municipality achieves its ultimate aims and is reflected in the following shared vision statement that drives us towards a compelling future:

"By being a benchmark developmental municipality in service delivery excellence"

3.2 Our Mission Statement

A variety of activities and services to the residents of the municipality on a continuous basis. What is shared amongst us is a strong sense of mission that brings approximately two thousand three hundred employees together. A statement of the overall purpose of the municipality, it describes **what** municipality, for **whom** the municipality do it, and the **benefit** they **derive**, and is reflected in the following shared mission:

- By being a united, non-racial, non-sexist, transparent, responsible municipality.
- By providing municipal services in an economic, efficient, and effective way.
- By promoting a self-reliant community through the promotion of a culture of entrepreneurship.
- By creating a conducive environment for growth and development.
- Climate Resilient Municipality

3.3 Mayoral Strategic Priorities

- 1. Road maintenance
- 2. Local economic Development
- 3. Replacement of Ageing Infrastructure (Water and Sanitation)
- 4. Achieve housing accreditation
- 5. Build internal Capacity and Professionalize the municipality
- 6. Develop Climate change Strategy, adaptation, and mitigation
- 7. Improve Private-Public Partnerships for growth and development
- 8. Economic Corridors linking six towns
- 9. Economic Infrastructure and Investment

3.4 SWOT Analysis

Key Performance Area	Strength	Weaknesses	Opportunities	Threats
Municipal Transformation and Institutional Development	Strengthened Internal Capacity	Shortage of personnel in critical divisions-Infrastructure Department	Opportunities for embarkingon extensive organizational review in the medium to long term	Capacity to deliver on assigned developmental mandate
	Commissioned sectoral analysis to identifying gaps and ward-based vulnerability baseline	Develop and fund a climate change strategy	Identify climate resilient technologies Identify risks, adaptation, and mitigation strategies	Capacity to deliver climate change aligned developmental mandate
	Improving quality of performance-settingof Key Performance Indicators by departments	Quality reporting and performance information	Strong and credible monitoring and evaluation	Shortage of staff in the performance unit
Service Delivery and Infrastructure Investment	Building of mixed housing (BNG, GAP Market and Bonded Houses)	Housing backlogs and incomplete housing projects	BNG, GAP Market and Bonded Houses	Social protests and lack of tittle deeds
	Attainment of Level 1 accreditation for housing delivery		Level 1 accreditation for housing delivery	
	Land availability	Tittle deed back lock	Accelerating development ofland parcels with mixed development trajectory	Illegal settlements and invasion
	Accelerated programme of upgrading roads and stormwater in Townships.	Massive service delivery and infrastructure backlogs in thetownship and rural areas- roads and stormwater	Climate change adaptation/mitigation	Rising claims lodged against the municipality

Key Performance Area	Strength	Weaknesses	Opportunities	Threats
Service Delivery and Infrastructure Investment	Increased pace of eradicating sanitationbacklogs	Inadequate funding for key service delivery projects and programmes	Availability of support programme that will be providing resources for township revitalization such as revitalization of central business district	Lack of security of watersupply from source due to high account from bulk water supply
	Implementation of Integrated Waste Management Plan and purchasing of compaction trucks for waste removal	Inconsistent service delivery- refuse and waste collection	Regular waste removal services and building of transfer stations at strategically located sites. Introduce separation at the source and recycling	Degradation of the environment Community protest Illegal dumping may threaten the safety of citizens
	Implementation of water conservationand demand management programmes	Ageing service delivery infrastructure including electricity and water line losses and utilities.	Adequate budgeting for implementation of water and demand management, water conservation and harvesting	Wastage and losing of monies as result of loss
	Development of electricity master plans and business strategy and deal withgreen energy and future development outlook		Explore the use of alternative mix energy to boost our energy capacity	Loss incurred as results of pipe burst and illegal connection (Zama Zama)
	Consider construction of water catchments and rainwater harvesting	Unavailability of water at source and declining dam levels	Water relief	Drought
	Implementation ofrefurbishment andrehabilitation programmes	Maintenance of service delivery infrastructure and utilities	Budget adequate for rehabilitation of infrastructure	Correct use of infrastructure by communities
	Multi-year capital program to ensure assets are indeed replaced at the end of their lifespan	Management of existing fleet and	Improve internal maintenance of all fleet for service delivery	Turnaround time for servicing of fleet due to break down and operational stores for parts
	Reviewing turn-around time of servicing servicedelivery utilities/vehicles	Internal capacity to service the entire fleet and keep it all operation	Partnership/MOU with TVET to have its students get in- service training	Unrests due to delay in service delivery machinery servicing
	Establishment of Performance, monitoring and evaluation units	Poor planning of projects resulting in counter-funding	Enhancing future and contract Fast-tracking delivery of programmes and projects	Inadequate capital andcommunity dissatisfaction about service delivery
Local Economic Development	Providing commonages	Provision of land to accommodate emerging township small farmers	Acquisition of land through the Department of agriculture	Availability of land
	Partner with Department of Agriculture to accommodate farmingof animals	Community strian ratificis	agriculture	Food security Rampant poverty Availability of adequate Funding
	Revised economic Strategy for revitalization of local economic opportunities	Implementation of economic strategy and investment to attract business	Agri-Parks, economic corridors, and Developments for local investment	
Financial Viability and Sustainability	Implementation of Revenue Enhancement Strategy	Rising services arrears debt	Committed management and staff	Non-compliance to internal control procedures and Legislation
	Revenue and prudentcash flow management		Political leadership	Non-payment for municipal services compounded by unemployment rate

3.5 Key Developmental Challenges

- Ageing road infrastructure
- Decaying water infrastructure resulting in high water loss
- Ageing and vandalism of street lighting infrastructure
- Availability of residential sites for low- and high-income housing
- Low economic growth and High unemployment rate particularly amongst youth
- Ageing service delivery vehicles
- High levels of crime
- Climate change effects (Storms, Flooding and droughts)

3.6 Back to Basics

Municipalities are mandated to provide effective and efficient quality services to the residents and stakeholders in the city. Whilst tremendous progress has been made there are areas that would require additional effort to ensure that acceptable service delivery standards are reached. To assist municipalities to achieve acceptable levels of services, Department of Corporative Governance has implemented a Back-to-Basics program which all municipalities have to subscribe to. The programis directed at service the people and built on five pillars, as listed below. The Back-to-Basics program identifies 4 priority areasof intervention as immediate priorities for transformation, to encourage all municipalities to be functional centers of good governance.

- **Priority 1**: Get all municipalities out of a dysfunctional state and at the very least able to perform the basic functions of local government.
- Priority 2: Support municipalities that are at a minimum basic level of performance to progress to a higher path.
- Priority 3: Supporting and incentivize municipalities that are performing well to remain there.
- **Priority 4**: Targeted and vigorous response to corruption and fraud, and a zero-tolerance approach to ensure that these practices are rooted out.

The institutionalization of the Back to Basics would be via a performance management system to recognize and reward good governance based on performance measures, such as:

- Basic Services;
- Local Economic Development;
- Institutional Capacity;
- Financial Management.
- Good Governance, Transparency, and Accountability; and
- Public Participation

All three spheres of government have an important role to play in ensuring well-functioning municipalities. Back to basics is the framework for government collective action.

3.7 Integrated Development Plan Development Process Plan

This process plan is based on the unique character and circumstances of Matjhabeng Local Municipality, taking due cognizance of the process plan requirements as outlined in the Municipal Systems Act (S 34) and guidelines for Integrated Development Planning provided by National Department of Cooperative Governance. In order to ensure certain minimum quality standards of the Integrated Development Plan and a proper coordination between and within spheres of government, the preparation of the Process Plan has been regulated in the Municipal Systems Act (2000). The preparation of a Process Plan, which is in essence the IDP Process sets out in writing, requires adoption by Council. This plan has to include the following, amongst others:

- A programme specifying the time frames for the different planning steps;
- Appropriate mechanisms, processes and procedures for consultation and participation of local communities, organs of state, civil society, and other role players in the Integrated Development Plan drafting Process;
- > An indication of the organizational arrangements for the Integrated Development Plan Process;
- > Binding Process and planning requirements, i.e., policy and legislation; and
- Mechanisms and procedures for vertical and horizontal alignment

3.8 Integrated Development Plan and Budget Timetable

Ite m	Integrated Development Plan Review Process	Activity	Narration	Timeframe	Responsible Department
1	Process Plan	Adoption of the Process plan by relevant bodies within the context of applicable laws and government directives	MFMA s 21, 23 MSA s 34 Chapter 4 as amended Circular 54 of MFMA	August	Municipal Manager Executive Committee Executive Mayor Mayoral Committee
		Accounting officers and senior officials of municipality begin planning for next three-year budget	MFMA s 68, 77	August	Council
		Accounting officers and senior officials of municipality review options and contracts for service delivery		August	
		Mayor begins planning for next three-year budget in accordance with co-ordination role of budget process	MSA s 76-81	August	
		Planning includes review of the previous year's budget process and completion of the Budget Evaluation Checklist	MFMA s 53	August	
		Mayor tables in Council a time schedule outlining key deadlines for: preparing, tabling, and approving the budget; reviewing the IDP (as per s 34 of MSA) and budget related policies and consultation processes at least 10 months before the start of thebudget year.	MFMA s 21,22, 23; MSA s 34, Chapter 4 as amended	August	
2	Strategic Planning Session	Assess Municipal wide status Quo	Executive Management Strategic Planning Session	Aug/Sep	Municipal Manager Executive Committee
		budget policies) Determine priorities for the financial year			
3	Prioritization and Identification of Projects	Identification of projects and determination of the accompanying budgets by individual municipal business units (directorates; subdirectorates)	Business Units/Directorates/Sub- Directorates inputs on	End of September	Municipal Manager Integrated DevelopmentPlan Sub-
		sudget offices of municipality determine revenue projections and projects and budget proposed rate and service charges and drafts initial allocations to unctions and departments for the next financial year after onsidering strategic objectives		End of September	Directorate Finance Municipal Manager Executive Committee
		Engages with Provincial and National sector departments on sector specific programmes for alignment with municipalities plans (schools, libraries, Halls,		End of September	Municipal Manager Finance Executive Committee
4	Bulk Service Providers	Accounting officer does initial review of national policies and budget plans and potential price increases of bulk resources with function and department officials	MFMA s 35, 36, 42; MTBPS	Oct/Nov	
5	Tariffs finalization	Council finalizes tariff (rates and service charges) policies for next financial year	MSA s 74, 75	December	Municipal Manager Executive Committee
		Accounting officer and senior officials consolidate and prepare proposed budget and plans for next financial year considering previous year's performance as per audited financial statements		December	
6	Provincial Development Forum/ Alignment	Align IDP with Draft Budget Estimates, District, Provincial and National Priorities	MFMA s 36	January	Integrated DevelopmentPlan Sub- Directorate Finance
		Align IDP with Draft Budget Estimates, District, Provincial and National Priorities, identification of projects from Sector Departments (National and Provincial) for inclusion in the IDP Accounting officer reviews proposed (Proposed national and provincial allocations for three years must be available by 20 January)		January	
7	Development of 1st Draft Integrated Development Plan and Budget for Medium-Term Revenue and Expenditure Framework	Integrated Development Plan Sub-Directorate and Finance compile the drafts accounting officer finalizes and submits to Mayor proposed budgets and plans for next three-year budgets considering the recent mid-year review and any corrective measures proposed as part	The purpose is to prepare for MAYCO debriefingand ultimately Council approval	Mid-March	Integrated DevelopmentPlan Sub- Directorate Finance
8	First Draft of IDP Review and Draft Budget	Municipal Manager and Executive Mayor submit Draft IDP and Budget for MTREF for further inputs' refinement	MFMA s 22 & 37; MSA Chapter 4 as amended	March	Municipal Manager Mayoral Committee Council
		Accounting officer publishes tabled budget, plans, and proposed revisions to IDP, invites local community comment and submits to Accounting officer reviews any changes in prices for bulk resources as communicated by 15 March		April	

Ite m	Integrated Development Plan Review Process	Activity	Narration		Responsible Department
9	External Stakeholders Engagement	Integrated Development Plan Representatives Forum: Ward Councilors; Ward Committees; Non-governmental Organizations; Community-Based-Organizations Business Forum. Rate Payers' Association And other Sectors (Youth and women) to present: Status Quo Report; Confirm Community Needs;	Various consultations will be held by the office of the Mayor with various stakeholders during this period	April	Executive Mayor Mayoral Committee Speakers' Office IDP Sub-Directorate Finance Municipal Manager Executive Committee
		Consultation with national and provincial treasuries and finalize sector plans for water, sanitation, electricity etc. Accounting officer assists the Mayor in revising budget documentation in accordance with consultative processes and considering the results from the third quarterly review of the current year	MFMA S21	April	
10	Public Consultation	Public Participation/ Imbizos: Ward Councilors; Ward Committees; NGO's; CBO; Businesses. And other Sectors (Youth and women)	ward based Imbizos for Ward Committees The purpose is to confirm and beef-upinputs	April	Executive Mayor Mayoral Committee Municipal Manager Finance Speaker Integrated Development Plan Sb- directorate
11	Draft Integrated Development Plan to District and Department Corporative Governance and Traditional Affairs	Submit Draft Budget Integrated Development Plan to District and Department Corporative Governance and Traditional Affairs	MFMA s 16, 24, 26, 53	April	Council
12	Budget and Integrated Development Plan Approval	Submit Final Budget and Integrated Development Plan Council must approve annual budget by resolution, setting taxes and tariffs, approving changes to IDP and budget related policies, approving measurable performance objectives for revenue by source and expenditure by vote before start of budget year		June	
		Mayor must approve SDBIP within 28 days after approval of the budget and ensure that annual performance contracts are concluded in accordance with s 57(2) of the MSA. Mayor to ensure that the annual performance agreements are linked to the measurable performance objectives approved with the budget and SDBIP. The mayor submits the approved SDBIP and performance agreements	MFMA s 53; MSA s 38- 45, 57(2)	June	
13	IDP Review Process Plan for 2021/2022	Adoption and approval of the Process Plan for2022/23 by MAYCO and Council		June	Council

3.9 Key Performance Areas, Objectives, Strategies and Key Performance Indicators

Key Performance Area	Focus Area	Objective	Strategy	Key Performance Indicator
Basic Services	Sewer networks and Wastewater Treatment Works developmental and maintenance programs	Supporting the delivery of municipal services to the right quality and standard	Refurbish and upgrade all identified WASTEWATER TREATMENT WORKS and pump-stations as well as bulk sewer networks to ensure that systems are functional in line with Green Drop regulations and MEMA	Percentage refurbishment work completed on Kutlwanong, Phomolong, theronia, Whites and Thabong Wastewater Treatment Works Percentage refurbishment works completed on Virginia Wastewater Treatment Plant Sludge Management Percentage upgrades and refurbishments completed on Klippan Pump Station and ancillary works, including upgrading of Mostert/Sandriver canal Number of pump stations refurbished to comply to Green Drop Standards and address the additional wastewater effluent due to bucket eradication or new developments in Extension Nr 3, Goudrif Nr 2, Akasia, Goudrif Nr 1, Althea, Meloding, Northen, Ben Regal, Eldorie, Kitty, Gawie Theron and Hennenman
			Sumps cleaned at pump stations to reduce risk of flooding and extend life of mechanical equipment Construct and refurbish 2500m of 1.3km of Odendaalsrus outfall sewer lines respectively from the next financial year	Number of sumps cleaned Percentage refurbishments completed on Odendaalsrus outfall sewer replaced
			Identify and replace 300 damaged or stolen manhole covers without resale value to cover open manholes and reduce risk of damage to public and equipment	Number of manholes covers replaced
			Deliver new infrastructure for new Greenfield developments in collaboration with Human Settlement Department and MIG	Percentage upgrades and refurbishments completed on Phomolong Pump Station Percentage upgrades and refurbishments completed on Klippan Pump Station and ancillary works, including upgrading of Mostert/Sand River canal

ey Performance Area	Focus Area	Objective	Strategy	Key Performance Indicator
Basic Services	Sewer networks and Wastewater Treatment Works developmental and maintenance programs	Supporting the delivery of municipal services to the right quality and standard	Refurbish maintenance and upgrade all identified pump-stations and ancillary worksto ensure that systems are functional in line with Green Drop regulations and MEMA as well as to address new developments	Percentage refurbishment work completed on Kutlwanong, Phomolong Theronia Whites and Thabong Wastewater Treatment Works
				Percentage refurbishment works completed on Pump Station, and outfall sewer pipeline in Virginia, Meloding
			Sumps cleaned at pump stations to reduce risk of flooding and extend life of mechanical equipment	Number of sumps cleaned
			Construct and refurbish 2500m of Kutlwanong and 1.3km of Odendaalsrus outfall sewer lines respectively from the next financial year	Percentage upgrades and refurbishments completed on Kutloanong outfall sewer
				Percentage refurbishments completed on Odendaalsrus outfall sewer lines
			Identify and replace 300 damaged or stolen manhole covers without resale value to cover open manholes and reduce risk of damage to public and equipment	Number of manhole covers replaced
			Deliver new infrastructure for new Greenfield developments in collaboration with Human Settlement Department and MIG	Percentage formalized of stand competed in Kutlwanong Leeubosh (K10) area and Bopa Lesedi
				Percentage formalized stands in Thabong in Freedom Square Percentage formalized stands Thabong
				in Phokeng
				Percentage formalized stands in Thabong Extension 25 in Homestead
				Percentage of provision of sanitation to 617 stands in Bronville Ext 15
				Percentage formalized stands with wate and sewer in Thabong X15 South and Bronville X15
				Number of stands supplied with water and sewer in Phomolong-Phase 2
				Percentage of stands serviced in Hani park in Thabong Ext 18
				Number of Sewer Master Plan developed and upgraded to ensure that
				construction and maintenance are cost effective

Key Performance Area	Focus Area	Objective	Strategy	Key Performance Indicator
Basic Services	Water networks and maintenance programs	Supporting the delivery of municipal services to the right quality and standard	Deliver new infrastructure for new Greenfield developments in collaboration with Human Settlement Department and MIG	Percentage worn-out water pipes replaced to reduce water loss and service disruption
				Percentage worn-out dilapidated galvanized steel pipes in Allanridge
				Number of hydrants and valves refurbished and repaired
				Number of water meters that are dysfunctional replaced
				Number of stands connected with water and water meters in Kutlwanong X9, K2, and Block 5
				Number of house connection, meters and extension of networks done
			Number of existing water meters not in the finance system investigated and registered	
				Number of zonal meters and valves crated in water reticulation network
				Number of reports compiled on conducting leak detection and investigation and analysis to determine priority list and develop loss monitoring database
				Percentage replaced old, galvanized pipes to UPVC in Kutlwanong
	Roads and ancillaries developmental and maintenance programs	Supporting the delivery of municipal services to the right quality and standard	Rebuild portion of Constantia Road that has been damaged by sewer between road 200 and Moshoeshoe road in Thabong to improve traffic flow.	Kilometers of portion of Constantia Road rebuilt between road 200 and Moshoeshoe road in Thabong to improve traffic flow
			Rebuild portion of Constantia Road that has been damaged by sewer between Moshoeshoe road and Dr A Phakathi road in Thabong to improve traffic flow.	Kilometers of portion of Constantia Road rebuilt between Moshoeshoe road and Dr A Phakathi road in Thabong to improve traffic flow
			Rebuild portion of Ndaki road that has been damaged by stormwater in Thandanani (2010) Thabong and provide the necessarystormwater drainage system to improve traffic flow.	Kilometers of portion of Ndaki road rebuilt in Thandanani (2010) Thabong and Kilometers of stormwater drainage system built to improve traffic flow.
			Resurface 25km of all streets every year according to PMS or Municipal priority list such that the use full life expectance of roads are extended but operations are safe	Kilometer of streets resurfaced such that the useful life expectance of roads are extended but operations are safe
			Patch 15 800 m2 of potholes in formal roads to reduce deterioration and ensure safe usage thereof (m2).	Square meter of potholes in formal roads patched to reduce deterioration and ensure safe usage thereof
			Construct 10km of un- designed Gravel roads	Kilometers of un-designed gravel roads

			per annum to enhance accessibility and driving safety, especially during raining periods	constructed to enhance accessibility and driving safety, especially during raining periods
			Blade and re-gravel 60km of gravel and dirt roads to enhance driving comfort.	Kilometers of gravel and dirt roads bladed and re-graveled to enhance driving comfort
			Kutlwanong: Construction of road, sidewalks, and stormwater 4 km	Kilometers of roads, sidewalks, and stormwater in Kutlwanong constructed
Key Performance Area	Focus Area	Objective	Strategy	Key Performance Indicator
Basic Services	Roads and ancillaries developmental and maintenance programs	Supporting the delivery of municipal services to the right quality and standard	Upgrading of Old Thabong gravel roads to concrete paving blocks Ward 28	Percentage upgrade of gravel roads at Old Thabong to concrete paving blocks in Ward 28
			Upgrading of Old Thabong gravel roads to concrete paving blocks Ward 29	Percentage upgrade of gravel roads at Old Thabong to concrete paving blocks in Ward 29
			Upgrading of Old Thabong gravel roads to concrete paving blocks Ward 30	Percentage upgrade of gravel roads at Old Thabong to concrete paving blocks in Ward 30
			Upgrading of Old Thabong gravel roads to concrete paving blocks Ward 31	Percentage upgrade of gravel roads at Old Thabong to concrete paving blocks in Ward 31
			Thabong Ext 22 Tandanani: Roads and Stormwater (2.3km)	Kilometers of roads and stormwater in Thabong Ext 22-Tandanani constructed
			Thabong: Formalise 2.25 km of roads (THB272, THB280, THB278, THB290, THB294, THB246)	Kilometers of roads and stormwater in Thabong THB272, THB280, THB290, THB294 and THB246 formalized
			Thabong: Construct Dr. Mnyandu Crescent	Percentage of Dr. Mnyandu Crescent in Thabong constructed
			Thabong: Construct 3.6 km of roads (Mosunkutu, Molope, Dr. Makhelemele, South/West, Mofubetsoana, James Ngake, Mmatsa and Modikeng Street	Kilometers of roads in Thabong - Mosunkutu, Molope, Dr. Makhalemele, South/West, Mofubetsoana, James Ngake, Mmatsa and Modikeng Street- Tandanani constructed
			Virginia Way Service lanes	Percentage of way service lanes in Virginia drawn
			Meloding: Construct roads to accommodate stormwater challenges MEL9,10,13,14,165 & 398	Kilometers of roads and stormwater in Meloding-MEL9,10,13,14,165 and 398 constructed
			Welkom: Upgrade Arrarat and Volks Road intersection	Percentage of upgrades on Arrarat and Volks Road intersection
			Welkom: Upgrade Tempest and Pretorius Street intersection	Percentage of upgrades on Tempest and Pretorius Street intersection
			6.3.1.2. Rebuild Stateway service lanes	Percentage Stateway Service Lanes drawn
			Resurface 25km of all streets every year according to PMS or Municipal priority list such that the use full life expectance of roads	Kilometer of streets resurfaced such that the useful life expectance of roads are extended but operations are safe

are extended but operations are safe.	
Patch 15 800 m ² of potholes in formal roads to	o Square meter of potholes in formal roads
reduce deterioration and ensure safe usage	patched to reduce deterioration
thereof (m²).	and ensure safe usage thereof
Construct 10km of un- designed Gravel road	S
per annum to enhance accessibility and drivin	
safety, especially during raining periods	

ey Performance Area	Focus Area	Objective	Strategy	Key Performance Indicator
Basic Services	Roads and ancillaries developmental and maintenance programs	Supporting the delivery of municipal services to the right quality and	Blade and re-gravel 60km of gravel and dirt roads to enhance driving comfort.	
		standard	Identify and construct public transportation facilities to improve and safeguard commuters usage of public transport	Percentage completion of constructionof Welkom Regional Taxi Centers
			Development of a Pavement Management System (PMS) master plan to ensure that resealing and refurbishing of roads are priorities for cost effective implementation	Percentage completion of the development of a Pavement Management System Master Plan to ensure that resealing and refurbishment of roads are prioritised for cost effective implementation
			Upgrade 2km of main storm water system in Nyakallong	Percentage construction of main stormwater system in Nyakallong
			Clean and upgrade 7.1km of storm water.	Kilometer of stormwater cleaned and upgraded
			Clean 5.6km of unlined storm water canals in Matjhabeng twice a year. Clean and maintain 13km of existing storm water drainage pipes. Repair or replace 40 damaged and stolen catch pit and manhole lids to restore affectivity thereof.	Kilometer of unlined stormwater canals cleaned
				Kilometer of existing stormwater drainage pipes cleaned and maintained
				Number of damaged and stolen catchpit and manholes lids repaired or replaced
			Refurbish Stormwater pump station and ancillary works to ensure no or minimal disruption of traffic during rainstorms. (Meloding subway)	Percentage refurbished stormwater pumpstations and ancillary works
			Development and upgrading of existing stormwater master plans to ensure that construction and maintenance are implemented cost effective	Percentage development and upgrades of existing stormwater Master Plans
			Upgrading of Sandriver canal to address the stormwater from Thabong and Bronville and constant flow from Wastewater Treatment Works and Witpan level reduction.	Percentage of upgrades on Sandriver canal
			Renovate Airport buildings and infrastructure	Percentage renovations on airport buildings and infrastructure
			Refurbish Virginia Municipal Offices	Percentage refurbishments on Virginia Office
			Refurbish the Kutlwanong Municipal Offices	Percentage refurbishments on

				Kutlwanong Office
			Refurbish the Allanridge Municipal Offices	Percentage refurbishments on Allanridge Office
ey Performance Area	Focus Area	Objective	Strategy	Key Performance Indicator
Basic Services	Roads and ancillaries developmental and maintenance programs	Supporting the delivery of municipal services to the right quality and standard		Percentage refurbishments o Phomolong/Hennenman Community Centre
			Refurbish Thabong Community Centre	Percentage refurbishments on Thabong Community Centre
	Stormwater developmental and maintenance programs Electricity Distribution		Upgrade Road Accesses to Community Halls: (Thabong Community Centre, Kutlwanong	Percentage upgrades road access to community halls-Thabong Community Centre and Kutlwanong
			Construction of new Municipal Cattle Pound	Percentage of construction on new municipal castle pound
			Extension of the main Municipal Building and construction of new Council chambers	Percentage construction on the main municipal building and new council chambers
			Welkom- Provide and install 20MVA 132KV transformer at Urania Substation	Number of transformers provided and installed
			Rheederspark X2 (Phomolong Village): 12MVA Sub-station and Electrification of 869 households	Number of sub-stations installed
				Number of households electrified
			Welkom-Supply 4km of low and medium voltage network in Extension 15 Thabong.	Kilometer of low and medium voltage supplied
			Welkom- Install thirteen (13) High mast lights:	Number of high mast lights installed
			Provision of new high mast lights in Meloding, Hani Park and Bronville	Number of high mast lights provided
			Provision and Installation of High Mast Lights in Twenty Ten	Number of high mast lights provided and installed
			Provision and Installation of Street lights along Constantia Road	Percentage of streetlights provided and installed
			Upgrading and provision of streetlights along Mothusi road	Percentage of streetlights upgrade and provided
			Reinstallation of 6.5 km streetlight in Koppie Alleen	Kilometer of streetlight reinstalled
			Repair and maintenance of streetlights to full functionality	Percentage of streetlight repaired and maintained
			Repair and maintenance of high mast lights to full functionality	Percentage of high mast lights repaired and maintained
		1		

Develop Service Master plan and planning

designs where applicable for storm water,

sewer and water services by analysing existing networks and do planning designs for future projects subject to availability of budget

Master Plans

Number of Stormwater Master Plans

developed and approved

Key Performance Area	Focus Area	Objective	Strategy	Key Performance Indicator
Basic Services	Master Plans	Supporting the delivery of municipal services to the right quality and	Develop Service Master plan and planning designs where applicable for storm water,	Number of Sewerage Master Plans developed and approved
		standard	sewer and water services by analysing existing networks and do planning designs for future	Number of Water Reticulation Master Plans developed and approved
			projects subject to availability of budget	Number of Transportation Master Plans developed and approved
				Number of Purified Effluent Master Plans developed and approved
				Number of Pavement Management Systems Master Plans developed and approved
			Comply with the Water Services Authority legislative requirements subject to availability of budget	Number of Water Services Development Plan developed, reviewed, and approved
			Develop and approve a Security Master Plan	Number of Security Master Plans developed and approved
			Review of Disaster Management Plan	Number of Disaster Management Plan reviewed and approved
			Develop Fire Management Plan	Number of Disaster Management Plans developed and approved
			Review the Sport & Recreation Policy	Approved Sport & Recreation Policy
			Develop a Cemeteries Masterplan	Approved Cemeteries Masterplan
			Develop a Parks Development	Approved Parks Masterplan
			Develop a Local Biodiversity Plan	Approved Local Biodiversity Plan
			Provision of green public open spaces	Number of Green public open spaces established
				Number of urban parks developed
	Cemeteries, Sport and Recreational	7		Number of street trees planed
	Facilities			Number of trees cared for
			Upgrade, maintain existing, and build new municipal sport and recreation facilities	Number of sport facilities upgraded/Refurbished
				Number of swimming pools upgraded/refurbished
				Number of recreation facilities upgraded/refurbished
				Number of new swimming pools built
			Timeously develop new and current	Number of cemeteries developed
			cemeteries	Number of cemeteries fences
				Number of ablution blocks and
				guardhouses refurbished/upgraded
				Number of new ablution blocks and guardhouses built
	Waste Management		Waste collection from each household on a weekly basis	Number of households provided with refuse removal at least twice a week
				Number of households provided with refuse removal at least thrice a week

		Number of wheelie bins procured
		Number of street pavement bins
		procured

Key Performance Area	Focus Area	Objective	Strategy	Key Performance Indicator
Basic Services	Waste Management	Supporting the delivery of municipal services to the right quality and	Waste collection from each household on a weekly basis	Number of skip bins procured
		standard	Compliance to legislative mandate by the establishing of 2 new transfer station and 1landfill site	Number of transfer stations established
				Number of landfill sites established
			Continue with Phase 2 of the roll out of National project on the upgrading of Odendaalsrus Landfill site	Percentage upgrades on the Phase 2 of the landfill site
			Establishment of Compost Sites – one for Matjhabeng East and one	Number of compost sites established
				Number of buy-back centers established
			Establish Material Recovery Facilities one for Matjhabeng East and one for Matjhabeng West	Number of Material Recovery Facilities established
			Greening of 10 Open Spaces – parks, community nursery and community food gardening	Number of open spaces, parks community nursery, and food gardens greened
	Disaster Management and Fire Services		Upgrading of existing 6 control rooms to enhance equipment for call receiving, timeous dispatching & capturing of information through a joint control room	Number of existing control rooms upgraded
			Establishment of five satellite fire stations in suburban areas	Number of satellite fire station established
			Establishment of smoke and hot rooms	Number of smoke and hot rooms established
			Procurement of Fire Engine and Hazmat vehicles	Number of fire engines and hazmat vehicles
	Fleet Management		Procurement of priority vehicles required	Number of vehicles procured.
			Re-opening of Mechanical stores	Number of fully stocked Mechanical Store
			Upgrading and refurbishment of mechanical workshop	Number of mechanical workshops upgraded and refurbished
	Traffic Management and Security Services		Intensify the road safety awareness projects / campaigns.	Number of awareness campaigns hosted
			Painting of road markings & erecting or replacing of traffic road signs	Liters of road marking paint procured
			Install, manage, maintain and activate fully Electronic Security Solution (Electronic and physical) in Municipal Buildings and Premises	Percentage of premises installed with Electronic Security System

Traffic Management and Security Services	Supporting the delivery of municipal services to the right quality and standard	Screening of all employees and service providers Procure 500 road traffic signs per year Conduct roadblocks	Number of screened employees and service providers. Number of road traffic signs procured
	standard		Number of road traffic signs procured
		Conduct roadblocks	- :
			Percentage roadblocks conducted
		Traffic report and reconciliation submitted to finance department	Number of traffic report and reconciliation submitted to finance department
		Appointment and training of Security Officers	Number of Security Officers appointed
		Appoint Fire Officers in Mmamahabane satellite fire station	Number of Fire officers in Mmamahabane satellite fire station
Development Planning	Creating a conducive environment	1. Development of Economic corridors	1. Number of development notes
, ,	for economic development	for economic development and integration of 4 Matjhabeng towns.	achieved through development of corridors.
		Alma Corridors	
		 Henneman & Rieebeckstad Corridors 	
		Weikom & Virginia Corridors.Ventersburg corridors.	
		finalization of analysis and review of the 2013 approved Spatial Development Flan	2. Spatial Development Plans reviewed and approved by Council
		3. conduct land audit to assess current municipal land pockets	3. land audit reports.
		4. Marketing/redesign of vacant areas:	4. Number of vacant sites disposed.
		 Allanridge X2 Allanridge X3 Flamingo Park X2 Naudeville X2 Riebeeckstad X1 Rheederspark X2 Virginia X10 Ventersburg X6 	
	Development Planning	,	Development Planning Creating a conducive environment for economic development Creating a conducive environment for economic development Development Planning Creating a conducive environment for economic development and integration of 4 Matjhabeng towns. Alma Corridors Henneman & Rieebeckstad Corridors Welkom & Virginia Corridors. Ventersburg corridors. In inalization of analysis and review of the 2013 approved Spatial Development Flan Conduct land audit to assess current municipal land pockets Marketing/redesign of vacant areas: Allanridge X2 Allanridge X3 Flamingo Park X2 Naudeville X2 Riebeeckstad X1 Rheederspark X2

Key Performance Area	Focus Area	Objective	Strategy	Key Performance Indicator
			Facilitation of existing Council approved portion of land identified for Gap Market Partner with private Developers.	Number of LAA agreement signed
			Development of Odendaalsrus taxi rank and stalls for SMME's. Rezoning to commercial sites of the following erven. 1.Portion 1,2,3 and 4 of erf 2857. 2.Erf 1690	Number of development hub achieved
			To ensure the optimal provision and utilization of open spaces inMatjhabeng	Open Space Master Plans approved
			Township establishment in Matjhabeng to address the housing backlog (3000 new erven per annum) (15000 sites over 5 year period).	Number of township establishment approved
			Creation of light industrial areas: Kutloanong Phomolong Nyakallong Mmamahabane Thabong Meloding	Number of industrial erven registered
			Registrations of all townships where the township registers were not opened yet	Percentage of townships registered
			Policy on disposal of Municipal land to previously disadvantage individuals	Policy on disposal for previously disadvantage individuals.
			Evaluation of all vacant land zoned for Education purposes re-allocation to address current Housing backlog.	Number of Provision of and Re- allocation of Surplus School Strategies developed and approved
	Development Control		Implementation of Spatial Planning and Land Use Management Act and the functioning of the Municipal Planning Tribunal	Number of Municipal Planning Tribunal meetings held and quorate
			Conducting building plans	Percentage number of building inspection done
			Compliance with national building regulation Act	Percentage number of building plans approved

Key Performance Area	Focus Area	Objective	Strategy	Key Performance Indicator
Basic Services Human Settlement	Supporting the delivery of municipal services to the right quality and standard	Township establishment in farm Doornpan (upgrading of Gugulethu informal)	Number of low-cost erven development	
		Township Establishment in Allanridge X2 & X3 (upgrading support for Sancoville)	Number of low-cost erven development	
			Monitor development of G Hostel CRU	Percentage number of Meeting attended
			Facilitate erection of electrical substation: Mixed Development (Mmahabane)	Percentage number meeting attended
			Monitor Virginia Ext 5 (Saaiplaas) Top Structure projects	Percentage number meeting attended
			Subdivision of school sites in Hani Park for upgrading of informal settlements.	Number of low-cost erven development
			Completion of incomplete subsidy housing in all 6 Matjhabeng towns	Number of incomplete house completed.
			Monitor military veteran Houses Construction	Percentage number meeting attended
			Monitor welkom Hani Park (Thabong Ext 18)	Percentage number meeting attended
			Monitor Rheederspark-Top structure	Percentage number meeting attended
			Facilitate Marobe Land Restitution projects	Percentage number meeting attended
			Facilitations of social Housing project	Number of social housing project.

Key Performance Area	Focus Area	Objective	Strategy	Key Performance Indicator
Local Economic Development	Trade and investment	Creating a conducive environment for economic development	Facilitate destination branding and marketing of the municipality	Number of marketing and branding activities conducted
			Facilitate the development of pre- feasibility study for Allanridge, Odendaalsrus to Welkom (R30 road)	Number of pre-feasibility study reports developed and approved
			Facilitate the development of pre- feasibility study for Phakisa Road	Number of pre-feasibility study reports developed and approved
			Facilitate the development of pre- feasibility study for Allanridge, Odendaalsrus to Welkom (R30 road)	Number of pre-feasibility study reports developed and approved
	Small Medium, Micro Enterprise Development		Facilitation of container hubs for SMMEs	Number of containers facilitated
			Facilitation of exhibition networking sessions for SMMEs	Number of networking sessions conducted
			Facilitation of trainings for SMMEs	Number of trainings conducted.
	Agriculture and rural development		To facilitate and support establishment of Farmer Production Support Unit (FPSU) in farm Kalkkuil 153, situated near Odendaalsrus.	Number of Farmer Production Support Unit facilitated, monitored, and established
	Minerals and energy		Assist and ensure a maintained/improved infrastructure Municipal farm	Percentage of municipal farms provided with improved infrastructure
			To support the establishment of Livestock market centre (Auction Centre) and incorporation of livestock pound in farm Kalkkuil 153, situated near Odendaalsrus.	Number of livestock market center and livestock pound established
			By supporting and facilitating the development of identified Small Scale Miners	percentage of small-scale miners assisted
			Identify economic development projects to be funded through SLP in collaboration with mining houses around Matjhabeng in consultation with the community.	Number of projects funded through Mining Social Plan
			Implementation of TETRA 4 Projects as identified through Memorandum of Understanding	
			The Meloding Community Hall	Percentage progress on implementation of the project
			The development of sport facilities at Tikwe Primary School	Percentage progress on development of the project

	Infrastructure development at Adamson's Vley Community School	Percentage progress on development of the project
	The development of sport facilities/fields at the Reatlehile Secondary School	Percentage progress on development of the project
	To support the establishment of Livestock market centre (Auction Centre) and incorporation of livestock pound in farm Kalkkuil 153, situated near Odendaalsrus.	Number of livestock market centre and livestock pound established
Facility Management	Upgrading of Welkom Airport	Number of Feasibility Studies and Business Plans developed and approved
	Ensure that Welkom Airport comply with South African Civil Aviation Authority Rules and Regulations	Number of Aerodrome licenses renewed and approved by South African Civil Aviation Authority
Tourism	Development of the pre-feasibility studies for five priority projects as per LED Strategy	Approved pre-feasibility studies for five priority projects as per LED Strategy
	Promote Tourism awareness and education	Number of tourism awareness and education programmes that have materialised
	To ensure that tourism marketing plan is developed	A developed Tourism marketing Plan
	Implementation of the Sand River Route	An approved Sand River Route Infrastructure Business Plan

Key Performance Area	Focus Area	Objective	Strategy	Key Performance Indicator
Institutional Capacity	Organizational Planning Building institutional resilience and administrative capability Recruitment, selection, and placement	Review the Organizational structure and identify critical positions to capacitate the Local Municipality	Number of approved organizational structure	
			Recruit and Select in line with the approved Organizational Structure and Budget	Percentage of critical positions filled in accordance with the Organizational Structure
			Induction of new appointees	Percentage of new appointees inducted
	Training and development		Implementation of Training Interventions in line with the Workplace Skills Plan	Number of beneficiaries trained
	Employee Wellness		Develop a revised Health and Wellness Plan	Number of Health and Wellness Plan revised
			Conduct 24 Life Skill Awareness Programme sessions/campaigns	Number of awareness sessions or campaigns conducted
			Provide 0 counselling services to distressed Councillors and employees	Percentage of Councillors and employees provided with counselling

	Provide at least pauper burial services to destitute people and unknown corpses	Percentage of destitute people and unknown corpses provided with pauper burials
Legal Services Management	Dispose litigation cases in the Litigation Register	Percentage of cases disposed of and finalized
	Review of delegation of powers	Number of reviewed delegation of powers
	Facilitate the review of all municipal policies	Number of reviewed or amended policies
Labour Relations	Facilitate the process of promulgation and review of all municipal By-Laws	Number of Promulgated and reviewed By-laws
	Utilize the Local Labour Forum as a consultative/negotiations forum to facilitate and sustain effective relations, ultimately enhancing service delivery	Number of Local Labour Forum meetings held per year
	Attend arbitrations and implement all arbitration awards	Percentage of arbitration awards resolution implemented and finalized
Occupational Health and Safety	Conduct safety awareness programmes	Percentage of safety awareness programmes conducted
	Conduct safety inspections	Percentage safety inspections conducted
Human Resources Planning	Review the current Human Resources Plan	Number of Human Resources Plan reviewed and approved
	Review Human Resource Policies	Number of HR Policies Reviewed and Approved
	Review job descriptions	Number of job descriptions reviewed and signed off
	Revise Job Evaluations	Percentage of Job evaluated
Employment Equity	Design and implementation of Employment Equity Plan	Number of Employment Equity Plans reviewed and approved
Secretarial Services	Develop a plan to refurbish all corporate services facilities	Number of plans to refurbish facilities
	Schedule council and related Committee Meetings	Number of council and related committees' meetings held

Key Performance Area	Focus Area	Objective	Strategy	Key Performance Indicator
Institutional Capacity	Customer Care Services	Building institutional resilience and administrative capability	Develop Customer Care Relations Management Brochure	Number of Customer Care Relations Management Brochure developed and published
			Develop electronic Customer Care Management System	Number of Electronic Customer Care Management System developed, installed and functional
	Document Management		Review Document Management Policy	Number of Reviewed Document Management Policy

Key Performance Area	Focus Area	Objective	Strategy	Key Performance Indicator
Financial Management	Assets Management	Ensuring sound financial managementand accounting	To ensure that the Asset register is Generally Recognized Accounting Practices compliant and reconcile with the General Ledger	Percentage of Compliant Asset Registers as per GRAP and mSCOA requirement Number of updates completed on the asset register Number of verifications conducted on
				the asset register Number of reconciliations completed between the fixed asset register and the general ledger
				Percentage of audit external and internal audit queries responded to and addressed Number of asset management policy
	Budget and reporting		To ensure promote good governance,	reviewed and approved Number of section 71 Reports submitted to Section 80 Committee Percentage of legislative compliance
			transparency, accountability and sound financial management and accounting	Number of mSCOA compliant draft budget submitted Number of mSCOA compliant final budget submitted
				Number of mSCOA compliant adjustment budget submitted Percentage reporting in relation to spending within the approved budget Number of section 71 reports
				Number of Mid-year Budget and Performance Assessment reports submitted
				Number of Section 52 (d) submitted. Number of GRAP compliant Annual Financial Statements compiled and submitted
				Number of Budget related policies reviewed and approved Percentage debt coverage ratio Percentage outstanding service debtors ratio

Key Performance Area	Focus Area	Objective	Strategy	Key Performance Indicator
Financial Management	Supply Chain Management	Ensuring sound financial managementand accounting	Departmental needs analysis and departmental procurement plan	Number of days for orders to be processed.
			Opening of centralized municipal stores	Stores open
			Store and keep safe all supporting documentation including monthly voucher audits	Monthly document audit stored and safely kept
			Prepare a Draft Account Payable Policy to be approved by council	Date by which a Draft Account Payable Policy will be approved
			Encourage suppliers to submit relevant documentation on time	Number of reconciliation and age analysis reports timeously submitted
			Prepare a complete and accurate asset register	Number of reconciliations reports timeously submitted
			Conduct two asset counts per year	Number of assets counts per year
			Conduct quarterly depreciation calculations	Quarterly Depreciation Calculations
			Implementation of Revenue Enhancement Strategy	80% collection rate
		nd	Develop a financial management strategy and a turnaround strategy for transformation	25% increase in market income
	Financial Accounting and management		Submit draft AFS for audit purposes	Draft annual financial statements are submitted to auditor general for audit
			Implement action plans, financial accounting, and internal controls as per professional standards, financial management to form part of strategic communication	Date by action plans and related policies are to be communicated with stakeholders
			Implement 100% of allocated capital projects to identified projects in the 2022/2023 financial year	The % of a municipality's capital budget actually spent on capital projects identified for 2022/2023 in terms of the approved IDP
			Adhere strictly to IDP/ budget timetable, MBR, MFMA, NT Circulars, review of budget related policies.	Approval of Budget timetable and Budget by Council
			Calculate financial ratios on a monthly	MFMA Section 52, 71 and 72
			basis, comparing of baseline and report deviations with recommendations.	reports.
			Develop and adhere to budget timelines	Approved budget timelines
			Develop and submit draft budget to council for noting and approval	Approved budget
			Review all budget related policies	Approved budget related policies

_		
	Submit draft annual financial statements	Draft annual financial statements
	to AG by 31 August 2019	
	Develop audit query action plan	Reduced % of AG audit queries
	Develop audit query action plan	Positive cash and cash equivalent balance at year end

Key Performance Area	Focus Area	Objective	Strategy	Key Performance Indicator
Financial Management	Budget and reporting	Ensuring sound financial management	To ensure promote good governance,	Percentage cost coverage ratio
		and accounting	transparency, accountability, and sound financial management and accounting	Percentage of audit opinion received on clean audit
	Expenditure Management		To ensure that municipal expenditure is well managed	Number of reports on the actual amount of cash on hand in terms of cash flow forecast
				Percentage of creditors paid within 30 days
				Percentage of reconciled creditors
				Number of Insurance reports generated and reported to council
				Number of section 32 report submitted
	Supply Chain Management		To ensure that all procurement processes are done in accordance with legislation	Percentage of reviewed Supply Chain Management policy submitted for approval
				Number of stock take conducted
				Monthly update of progress on audit action plan
				Number of workshops with departments on Supply Chain Management challenges
				Number of quarterly updates of supplier database
				Percentage of Bid Specification Committee meetings held
				Percentage of Bid Evaluation Committee meetings held
				Percentage of Bid Adjudication Committee meetings held
				Number of supply chain management deviation reports submitted
				Number of quarterly Supply Chain Management contracts registers updated
				Number of procurement plan developed for approval and submission to Treasury
				Number of reports on the preparation and monitoring of the procurement plan

Key Performance Area	Focus Area	Objective	Strategy	Key Performance Indicator
Financial Management	Revenue Management		To ensure that all revenue due to the municipality is collected, well managed and accounted for	Percentage payment rate on monthly billing
				Number of monthly billings conducted
				Number of Indigent registered households
				Percentage queries resolved within 3 days
				Percentage of daily cash banked
				Percentage Implementation of valuation roll
				Number of Revenue Related policies reviewed
	Information Technology	Information Technology enables and drives the municipality to reach its objectives	Setup a full replica of critical data from headquarters by creating a duplicate of the original business site situated in Main building in ICT with full computer systems as well as near-complete backups of user data (Disaster Recovery Site)	1. Full data replication in Virginia
			Wi-Fi Installation for Municipal offices and the Community	2. Number of sites with Wi-Fi installation
			3. Server virtualization and network optimization	3. Number of servers and network switches replaced/procured
			4. Cable Trucking - Grouping all the Network Cables to protect them from damage and to hide unsightly cables from view.	4. Number of sites with cable trucking

Key Performance Area	Focus Area	Objective	Strategy	Key Performance Indicator
Public Participation	Mass Participation	Putting people and their concerns first	Facilitate Social cohesion Activities	Number of Annual O R Tambo Games held
				Number of forums established or revived
				Number of recreational games forsenior citizens held
				Number of recreational games for people with disabilities held
				Number of Moral Regeneration programs held
				Number of Awareness Campaigns held (i.e. HIV&AIDS, Drugs and Substance abuse etc.)
				Number of Matjhabeng Local Municipality Arts and Culture Festival hosted
				Number of candlelight switch commemorated
				Number of choral competitions held
				Number of National Days' activities hosted (Mandela Day, Human Rights Day, Women's Day Heritage Day, Reconciliation Day, World Aids Day etc)
				Number of Youth Programmes held (Including Youth Month Celebrations)
				Number of Mayoral Games held
				Number of 16 Days of activisms against abuse of women & children activities held
				Number of Mayoral Games held
				Number of Executive Mayor's Imbizos
Public Participation	Integrated Development Plan	Putting people and their concerns first	To encourage the involvement of communities in municipal budgeting and planning processes	Number of draft Integrated Development Plans developed, reviewed and adopted
				Number of Integrated Development Plan developed, reviewed, and approved
				Number of Integrated Development Review Process Plan developed and Adopted

Key Performance Area	Focus Area	Objective	Strategy	Key Performance Indicator
Public Participation	Office of the Speaker	Putting people and their concerns first	Functionality of ward committees	Number of ward plans produced
				Number of monthly reports from ward committees produced and submitted
				Number of quarterly performance management reports submitted to office of the Speaker.
				Number of skills audit program conducted
				Number of reports on Council resolutions communicated to ward committee
			Convene council meetings at least four timesas per the approved schedule four times per year	Number of approved Council meetings convened
			Facilitate drafting of the oversight report for 2020/2021 financial year	Number of oversight report submitted to Council
			Community Participation	Number of Community Participation programs held
			Establishment of Council Committees	Number of section 79 committees
				Number of ward committees established
			Capacity Building	Number of trainings of ward committees held
				Number of trainings of Councillors conducted

Key Performance Area	Focus Area	Objective	Strategy	Key Performance Indicator
Good Governance, Transparency and	Communication	Promoting good governance,	Review of communication	Number of Communication Policy
Accountability		transparency, and accountability	Policy for approval by September of each financial year.	approved by Council
	Risk Management		To ensure effective risk management withing the municipality	One Risk Management policy approved
				One Risk Management Strategy approved
				One Risk Management Implementation Plan Approved
				One Anti-Fraud and Anti-Corruption Policy approved
				One Anti-Fraud and Anti-Corruption Strategy approved
				One Fraud Prevention Plan approved
				One Whistle-Blowing Policy approved
				Three Risk Assessments conducted
				One Risk Management Committee Charter approved
				Four Risk Management Committee
				meetings held
				Four Fraud Prevention awareness
				campaigns conducted
				Five Risk Registers developed and
	Internal Audit			updated (Strategic, Operational, Fraud, ICT and Media)
				Four progress reports against the Risk Management plan prepared
			Review the efficiency and effectiveness of municipal systems of internal control	Development of Risk Based Internal Audit plan
				Number of internal audit reports compiled
				Development of internal audit methodology
				Number of Audit Committee meetings held
				Development of Internal Audit Charter
				Number of progress reports on implementation of the coverage plan
				Development of internal audit procedural manual
				Number of reviewed quality assurance and improvement program
				Number of follow up audit reports
				Number of resolution registers compiled and submitted to audit committee
				Number of Audit Steering meetings coordinated

Key Performance Area	Focus Area		Objective	Strategy	Key Performance Indicator
Good Governance, Transparency and Accountability	Performance Systems	Management	Promoting good governance transparency, and accountability	Methodology to improve performance management, monitoring, and	Number of SDBIP developed and approved by the Executive Mayor
, tees an easily	,,,,,,,,,,,,,,,,,,,,,,,,,,,,,,,,,,,,,,,		, , , , , , , , , , , , , , , , , , , ,	improvement to achieve overall organizational objectives	Number of adjusted SDBIP developed and approved by Council
					Number of performance agreementscoordinated and signed
					Number of assessment appraisals held
					Number of annual reports developed, submitted to AGSA, and tabled to council for approval
					Number of performance managementsystem developed and approved
					Number of Risk registers updated and submitted
					Percentage of external audit queries responded to and addressed within the required time frame
					Percentage of internal audit querie responded to and addressed withit he required time frame
					Number of Quarterly Reports developed and submitted to council
					Number of Mid-year Budget and Performance Reports developed and submitted to council
Good Governance, Transparency and	Council whip		_		Number of troika meetings held
Accountability					Number of Multi-Party Whippery meetings held

3.10 Organisational Redesign

The municipality is embarking on a process of reviewing the organisational structure so that it can meet the current challenges and adhere to the legislative requirements. This process will need numerous engagements with unions, staff and Councillors after which the Municipal Manager will approve the structure and table it to council for notification as required by legislation. The review process as started will have to be concluded by the end of June in order to comply with the new staff regulations that come to effect as of the 1st of July 2022.

3.11 Medium-Term Revenue and Expenditure Framework

The Plan sets out the resource framework as well as the financial strategies for the municipality and aims to provide guidelinesin the formulation of development related strategies in a realistic way. These strategies relate to increasing revenue, managingassets, and improving cost effectiveness of the municipality. The budget of the municipality in the financial year 2022/2023 totals R3 632 819, for 2023/2024 totals R3 887 558 and for the year 2024/2025 is R4 128 474. This amount is funded through five main funding sources and is allocated to the following seen budgetary votes, namely.

Source	2022/2023	2023/2024	2024/2025
Property Rates	R440 185	R466 587	R494 592
Service Charges	R1 710 756	R1 831 441	R1 941 327
Investment Revenue	R4 595	R4 870	R5162
Transfers recognized-6operational	R636 814	R677 669	R727 806
Own Revenue	R840 469	R907 801	R960 306
Total	R3 632 819	R3 887 558	R4 128 474

Source: Draft Budget 2022/2023- Table A1 Budget Summary

4. Section D-Development of Programmes and Projects

4.1 Introduction

The Capital Infrastructure Investment Framework is a response to ensure that capital budget and related operational funds are structured according to the strategic objectives and related outputs as discussed above. Secondly that its funding allocation responds to national and provincial directives within the context of the Municipal developmental realities.

The Capital Infrastructure Investment Framework is the means through which capital projects are identified and prioritized for implementation in the following financial year and medium-term period (3 years). The objectives of the CIIF are to:

- Contribute towards the eradication of service delivery backlogs, especially in poor and marginalized areas by prioritizing projects in these locations;
- Ensure the improved management of the existing infrastructure, with more attention given to road and street lighting maintenance.
- Improve service delivery through infrastructure and services that are planned, delivered, and managed in an objective and structured manner.
- Direct future public and private investment, by aligning capital budget requirements of departments as defined in the Integrated Development Plan's Sector Plans.
- Make a positive impact towards improving the local economy. To this extent, the municipality intends to spend 70% of the capital budget here below to and among local businesses.

4.2 Infrastructure Investment/ Capital 2022-2025

4.2.1 Municipal Infrastructure Grant Funded Projects

ITEM NO.	PROJECT NAME	WARD NO.	CURRENT STATUS	COMMENT/ NOTES	PROJECT VALUE	BUDGET 2022/23	BUDGET 2023/24	BUDGET 2024/25
1.1	Kutlwanong: Upgrading of waste water treatment works phase 2	10,18,20, 21,22	Construction	Establishing and providing infrastructure to cemeteries	73 252 538,93	28 669 488,63	5,710,000.00	490,000.00
				ROADS AND STORM	WATER			
1.8	Nyakallong: Construction of storm water system – phase 2	19	Design	Provision of storm water management	24 900 836,36		6 212 486,42	•
1.14	Nyakallong: Construction of roads, sidewalks & stormwater	19,36	Not registered	Construction of internal paved roads, pedestrian walkways and storm water management	25 000 000.00	-	29 252 222,20	-
				SANITATION				
1.31	Upgrade of Kutlwanong WWTW Phase 2 to accommodate the new 3000 Stands	10,18,20, 21,22	Construction	Upgrading of WWTW to accommodate sewer volume from 3000 new stands	73 252 538,93	28 669 488,63	0.00	0.00
1.35	Thabong/Bronville Ext 15: Provision of sanitation for 617 stands	11	Registered	Provision of waterborne sanitation including water and sewer network	24 900 356,09	15 191 417,10	-	-
1.38	Phomolong Upgrading of WWTW	2,3	Design	Upgrading of wastewater treatment works	28,000,000.00	6 586 371,35	9 502 539,69	
	Thabong: Refurbish and upgrade of old sewer	25	Design	Refurbishing of pumpstation to channel the sewer	16 324 686,80		15 247 017,62	

	pump station and rising main			to the treatment plant				
	Virginia/Meloding: Refurbish and upgrade of 2 sewer pump stations and rising main	4,9	Design	Refurbishing of pumpstation to channel the sewer to the treatment plant	24 892 878,02	16 065 490,58	-	
	Thabong: Refurbishment of wastewater treatment works and associated works	31	Construction	To refurbish the treatment works to treat sewer that enters the plant	64 245 884,29	29 475 716,67		
	Refurbish Brain Street sewer network and upgrade main outfall to Big Frank Pump Station	35	Not registered	Refurbishing of pumpstation to channel the sewer to the treatment plant	21 500 000.00	-	21 500 000.00	
				WAT				,
1.30	Kutlwanong Replacement of asbestos water pipelines to uPVC pipes	Various	Construction	Replacement of asbestos pipes	32 788 281,44	6 800 953,51 -	-	-
			RE	CREATIONAL FACILITIES	AND SPORTS			
1.33	Virginia/Meloding: New indoor Sports and Recreational Facility – Phase 2	4,5,6,7	Design	Upgrading of sports complex	14 642 950,00	6 148 306,74	5 734 294,07	
				SOLID WASTE MANAG	GEMENT			
1.39	Upgrading of Welkom Landfill Site	11	On hold	Upgrading of landfill to accommodate waste volumes	35 416 600,07		10 323 144,17	
1.40	Upgrading of Odendaalsrus Landfill site	35,36	Not registered	Upgrading of landfill to accommodate waste volumes	11,388,421.28	-	500,000.00	10,319,000.22

4.2.2 Water Services Infrastructure Grant Funded Projects

ITEM	PROJECT NAME	WARD	CURRENT	COMMENT/	PROJECT VALUE	BUDGET	BUDGET	BUDGET
NO.		NO.	STATUS	NOTES		2022/23	2023/24	2024/25
1	Refurbishment of Theronia WWTW and Purified Effluent System	33	Inception Stage	Refurbishment of the WWTW to a functional capacity of 15Ml per day and the refurbishment of the purified effluent system for the purpose of irrigating schools, municipal parks, road medians, traffic circles, etc.	R56 825 000.00	R30 000 000	R26 825 000	R -
			TOTALS	R30 000 000	R26 825 000	R-		

4.2.3 Integrated National Electrification Programme Grant Funded Projects

ITEM NO.	PROJECT NAME	WARD NO.	CURRENT STATUS	COMMENT/ NOTES	PROJECT VALUE	BUDGET 2021/23	BUDGET 2023/24	BUDGET 2024/25
1	WELKOM Reinstatement of the 20MVA 132KV/11kV/6.6kV vandalised Urania Substation at Bronville Town Area	32	Planning	To ensure an effective and safe 132kV Distribution network	R126,837,499.90	R14,587,499. 90	R15,000,000.00	R97,249,999.33
2	Rheederspark X2 (Phomolong Village): 12MVA Sub-station and Electrification of 869 households	35	Planning		R27 000 000	R10 000000	R 5000 000	R8 000 000
3	BRONVILLE EXT 15 & 9 Electrification of 500 households	11/12	Planning	Electrical 132kv substation must be repaired for R126m before project can commence	R91,000,000	R68,000,00	R10,000,000	R13,000,000

		TOTALS	R92,587,499	R30,000,000.00	R118,249,999.3
					3

4.2.4 Own Funded Projects

NO.	PROJECT NAME	WARD NO.	CURRENT STATUS	COMMENT/ NOTES	PROJECT VALUE	BUDGET 2022/23	BUDGET 2023/24	BUDGET 2024/25
	Thabong: Installation of bulk zonal water meters and valves	All	Design Stage	MIG Counter funding	R7 000 000	R1 170 000		
	Phomolong: Upgrading of Sewer Pumpstation	2&3	Tender Stage	MIG Counter funding	R13 000 000	R3 833 905		
	Upgrading of the Klippan Pump station and Sand river channel	32	Construction	Upgrading the capacity of the pumps for the management of the Witpan	R35 000 000	R14 996 095	R10 000 000	
	Refurbishment of Welkom Airport	24	Design Stage	Replacement of run- way lights and resealing and refurbish facilities.	R50 000 000		R12 000 000	R12 000 000
	Refurbishment of Virginia Municipal Offices	9	Planning	Complete renovation of building as it has dilapidated	R4 000 000			R 4 000 000
	Refurbishment of the Kutlwanong Municipal Offices	5	Planning	Complete renovation of building as it has dilapidated	R3 000 000		R 3 000 000	-
	Refurbishment of the Allanridge Municipal Offices	36	Planning	Complete renovation of building as it has dilapidated	R2 000 000		R 2 000 000	-
	Fencing of Main Municipal Offices in Welkom	32	Planning		R2 000 000		-	R2 000 000-
	Construction of new Municipal Cattle Pound	32	Planning		R10 000 000	R5 000 000	R5 000 000	-
	Extension of the main Municipal Building and construction of new Council chambers	32	Planning	Current chambers and offices DMREs not address requirements of councilors and officials.	R50 000 000		R25 000 000	R25 000 000
	Reinstatement of 6.5 KM	32,28	Contractor	PROJECT IS IN THE	R16 000 000	R16 000 000		

ITEM NO.	PROJECT NAME	WARD NO.	CURRENT STATUS	COMMENT/ NOTES	PROJECT VALUE	BUDGET 2022/23	BUDGET 2023/24	BUDGET 2024/25
	Streetlight Koppie Alleen in the Welkom Unit	and 27	on site	IMPLEMENTATION PHASE				
	Allanridge Phase1		Planning 482 Stands to be Electrified	Eskom intake point and NMD needs to be upgraded and increased. Medium voltage networks must be upgraded to incorporate the additional loads.	R 57 172 000,00	R35,000,000	R12,172,000	R10,000,000
	Allanridge Phase 2		Planning 286 Stands to be Electrified	Eskom intake point and NMD needs to be upgraded and increased. Medium voltage networks must be upgraded to incorporate the additional loads.	R 13 156 000,0	R10,000,000	R3,156,000	
	Ventersburg LAND RESTITUTION PROJECT X 6		Planning 62 Stands to be Electrified	Eskom NMD needs to be increased as well as the intake point needs	R 8 152 000,00	R5,300,000	R2,852,000	
	Ventersburg LAND RESTITUTION PROJECT X 5		Planning 37 Stands to be Electrified	to be upgrade electrical medium voltage networks must be upgraded to an estimated value of r5,3m	R 1 702 000,00		R1,702,000	
	Refurbishment of Mimosa Multipurpose Recreation Facility			Complete renovations because the facility dilapidated.	R1 500 000	R500 000	R500 000	R500 000
	Fencing of Mmamabane Stadium	2		Upgrading of the facility cannot be completed unless access is restricted and controlled. The fence	R500 000	R500 000		

ITEM NO.	PROJECT NAME	WARD NO.	CURRENT STATUS	COMMENT/ NOTES	PROJECT VALUE	BUDGET 2022/23	BUDGET 2023/24	BUDGET 2024/25
				is stolen				
	Fencing of Nyakallong Stadium	19		Upgrading of the facility cannot be completed unless access is restricted and controlled. The fence is stolen	R500 000	R500 000		
	Refurbishment of dilapidated buildings and grandstands at stadiums and fields	2, 19			R1 500 000	R500 000	R500 000	R500 000
	Refurbishment of swimming pools at Kopano Indoor Sport Centre and Bronville	16, 11			R500 000	R500 000		
	Refurbishment of Mimosa Multipurpose Recreation Facility			Complete renovations because the facility dilapidated.	R1 500 000	R500 000	R500 000	R500 000
	Fencing of Mmamabane Stadium			Upgrading of the facility cannot be completed unless access is restricted and controlled. The fence is stolen	R500 000	R500 000		
	Fencing of Nyakallong Stadium			Upgrading of the facility cannot be completed unless access is restricted and controlled. The fence is stolen	R500 000	R500 000		
	Refurbishment of dilapidated buildings and grandstands at stadiums and fields	2, 19			R1 500 000	R500 000	R500 000	R500 000

ITEM	PROJECT NAME	WARD	CURRENT	COMMENT/ NOTES	PROJECT VALUE	BUDGET	BUDGET	BUDGET
NO.		NO.	STATUS			2022/23	2023/24	2024/25
	Refurbishment of swimming pools at Kopanono Indoor Sports Centre and Bronville	11,16			R500 000	R500 000		

ITEM NO.	PROJECT NAME	WARD NO.	CURRENT STATUS	COMMENT/ NOTES	PROJECT VALUE	BUDGET 2022/23	BUDGET 2023/24	BUDGET 2024/25
	Hennenman LAND RESTITUTION PROJECT		Planning 361 Stands to be Electrified	Eskom intake point and NMD needs to be upgraded and increased. Electrical medium voltage networks must be upgraded to an estimated value of 7m	R23 606 000	R7,000,000	R6,606,000	R10,000,000
	Virginia Extension 10 Kitty		Planning 178 Stands to be Electrified	Eskom intake point and NMD needs to be upgraded and increased.mv and lv infrastructure stolen	R 43 188 000,00	R35,000,000	R8,188,000	
	Virginia Extension 13 Kitty		Planning 237 Stands to be Electrified	MV and LV infrastructure stolen	R 10 902 000,00			R10,902,000
	Virginia Saaiplaas		Planning 361 Stands to be Electrified	Eskom intake point and NMD needs to be upgraded and increased. My and ly infrastructure stolen	R 16 606 000		R10,000,000	R6,606,000
	Welkom NAUDEVILLE EXT 2		Planning 318 Stands to be Electrified	Eskom intake point and NMD needs to be upgraded and increased. Mv and lv infrastructure stolen and needs to be replaced at an estimated cost	R 19 628 000	R5,000,000	R10,000,000	R4,628,000

ITEM NO.	PROJECT NAME	WARD NO.	CURRENT STATUS	COMMENT/ NOTES	PROJECT VALUE	BUDGET 2022/23	BUDGET 2023/24	BUDGET 2024/25
				implication R5m				
	Welkom Flamingo (up market)		Planning 351 Stands to be Electrified	Electrical intake substation will be required to be built for the proposed project to an estimated amount of R65M	R 111 146 000	R95,000,000	R16,146,000	
	Welkom Flaming Park X5		Planning 14 Stands to be Electrified	Electrical intake substation will be required to be built for	R 644 000,00	R0,664,000		
	Welkom Flaming Park X2		Planning 392 Stands to be Electrified	the proposed project to an estimated amount OF R95M	R 18 032 000,00		R18,032,000	
	Welkom Flaming Park X3		Planning 52 Stands to be Electrified		R 2 392 000,00			R2,392,000
	Welkom Flaming Park X4		Planning 42 Stands to be Electrified		R1 932 000,00		R1,932,000	
	Riebeeckstad (Norman Street)		Planning 120 Stands to be Electrified	MV AND LV INFRASTRUCTURE STOLEN	R 17 520 000,00	R12,000,000	R5,520,000	
	Riebeeckstad (Lusette Street)		Planning 78 Stands to be Electrified	MV AND LV INFRASTRUCTURE STOLEN	R 3 588 000,00			R3,588,000
	Riebeeckstad (Koppie Alleen School)		159 Stands to be Electrified	MV AND LV INFRASTRUCTURE STOLEN	R 7 314 000,00	R7,314,000		

ITEM NO.	PROJECT NAME	WARD NO.	CURRENT STATUS	COMMENT/ NOTES	PROJECT VALUE	BUDGET 2022/23	BUDGET 2023/24	BUDGET 2024/25
	BRONVILLE EXT 15 & 9		Planning 500 Stands to be Electrified	Electrical 132kv Substation Must Be Repaired For R68m Before Project Can Commence	R91 000 000,00	R68,000,000	R13,000,000	R10,000,000
	RHEEDERSPARK EXT 2		Planning 714 Stands to be Electrified	Electrical Intake Substation Will Be Required To Be Build For The Proposed Project To An Estimated Amount Of R65m	R97 844 000,00	R65,000,000	R20,000,00	R12,844,00
	Riebeeckstad 1st Phase Military Veterans (28 Stands)		Planning 28 Stands to be Electrified	Eskom Intake Point And Nmd Needs To Be Upgraded. Mv And Lv Infrastructure Stolen	R3 388 000,00	R2,100,000	R1,288,00	
	Rheederspark 2nd Phase Military Veterans (25 Stands)		Planning 25 Stands to be Electrified	Eskom Intake Point and Nmd Needs To Be Upgraded. Mv And Lv Infrastructure Stolen	R1 150 000,00	R1,150,000		
	ELDORIE X13		Planning 356 Stands to be Electrified	Electrical Medium Voltage Networks Must Be Upgraded to An Estimated Value Of R8m	R 24 376 000,00	R8,000,00	R10,000,000	R6,376,000
				TOTALS	R745,038,000	R 41 000 000	R 57 000 000	R 43 000 000

4.3. Projects implemented by other organs of state

4.3.1 Department of Water and Sanitation

	Department of water and samutation										
ITE	PROJECT NAME	WARD	CURRENT	COMMENT/ NOTES	PROJECT VALUE	BUDGET	BUDGET	BUDGET			
M		NO.	STATUS			2022/23	2023/24	2024/25			
NO.							·	,			
		,		BUCKET ERADICATIO	N .						
	Meloding: Cemetery	4, 5, 6			To be verified						
	& Clinic area, Sewer				with DWS						
	and Water network										
	for 350 stands to be										
	finalised – Bucket										
	eradication (Babereki)										
	and Phase 5 in ward 6										
	Phomolong Bucket	2,3		The project was	To be verified						
	eradication	2,3		suspended by the Client.	with DWS						
				2 848 households do not	WILLIDWS						
	(Babereki)										
				have access to a							
				functional toilet							
		WA	STEWATER TREATME	ENT WORKS – REGIONAL BUL	K INFRASTRUCTURE (GRANT (RBIG)					
	Upgrading of the	33	Planning	Refurbishment of the	R10 000 000	R10 000 000					
	Thabong WWTW to			WWTW to a functional							
	42Ml capacity			capacity of 15Ml per day							

4.3.2 Sports, Arts, Culture and Recreation

Item	Project Name	Implementing Agent	Project Value	Current status	COMMENTS
No					
1	Indoor sport facility at Nyakallong	Provincial Department of Sports, Arts, Culture and Recreation	R20 000 000	Planning	Budget to be verified
2	Thandanani Ward 25 : Outdoor Multi-Purpose Court	Provincial Department of Sports, Arts, Culture and Recreation	R20 000 000	Planning	Budget to be verified

4.3.3 Department of Human Settlements

HUMAN	SETTLEMENT DEVELOPMENT GRA	ANT (HSDG)						
ITEM NO	PROJECT NAME	WARD NO	CURRENT STATUS	COMMENTS/NOT ES	PROJECT VALUE	BUDGET 2022/2023	BUDGET 2023/2024	BUDGET 2024/2025
F00030 006/1	Hostel Welkom Hostel G - Phase 1	All	All			R 8 401 324,00		
F15020 018/1	Welkom Hani Park (Thabong Ext 18) 5000 Water and Sewer - Phase 1	All	All			R 44 612 000,00		
F16040 029/1	Welkom Thabong Ext 6, 7, 8,9,10 & 11 (Dichocolateng) 1478 Water and Sewer - Phase 1	All	All			R 6 330 000,00		
F17040 011/1	Matjhabeng Kutlwanong Ext 13 2925 (k10) Water and Sewer - Phase 1	All	All			R 30 640 000,00		
F17040 016/1	Matjhabeng Allanridge Nyakallong Ext 5 for 97 erven Water and Sewer - Phase 1	All	All			R 4 440 000,00		
F17040 034/1	Welkom 62 Military Veterans Lois Construction (Ithuteng Consultancy) - Phase 1	All	All			R 1 704 000,00		
F17040 042/1	Ventersburg 100 Mixed Development - Infrastructure	All	All			R 4 440 000,00		
F18100 003/1	Virginia 100 Units (2020/21) - Phase 1	All	All			R 12 731 936,00		
F18100 004/1	Welkom Rheederspark 100 Units - Phase 1	All	All			R 12 731 936,00		
F21080 033/1	Matjhabeng: Meloding Township Est - Phase 1	All	All			R 1 624 000,00		
F22010 014/1	Refurbishment Wastewater Plant - Odendaalsrus/Eldoire	All	All			R 52 000 000,00		

Reference	Project name		Area	Timefr	rames		Actual budget	
Number		Location	Ward	Start date	End date	2022/2023	2023/2024	2024/2025
Department	Informal Settlement Upgrading	Plan Grant (ISUP	G)					
	Matjhabeng: Selatile Moloi -	Freedom	Bronville Ext 26			5 000 000		
	Water and Sewer for 390 sites	Square & C						
	in Welkom, Thabong/Bronville	Section						
	Ext 26 (Freedom Square)					45.000.000		
	Matjhabeng: Water and Sewer for 500 sites in	Roma and DND	Mmamahabane			15 000 000		
	Mmamahabane Ext 4	DND	Ext. 4					
	Matjhabeng: Water and	Rethuseng,	Thabong Ext 25			15 000 000		
	Sewer for 800 sites in	Matlharantlhe	masong Ext 25			13 000 000		
	Thabong Ext 25 Homestead	ng (Bronville)						
		and Ext 20						
		1&2						
	Matjhabeng: Water and	Baipehing	Phomolong Ext 5			12 000 000		
	Sewer for 854 sites in							
	Hennenman, Phomolong							
	Water and Sewer for 873 sites	Phokeng block	Thabong Ext 27			4 000 000		
	in Welkom, Thabong Ext 27	1&2 and Kgotha						
	(Phokeng) Matjhabeng Mun Planning	Baipeing	Phomolong Ext 5			40 000		
	and Surveying 2011-2014 -	baipeilig	Phomological 5			40 000		
	Phomolong 500 - Bopa Lesedi							
	Matjhabeng Mun Planning &	L & Block 1,	Kutlwanong Ext. 13			40 000		
	Surveying 2011-2014 -	6&5, K6						
	Kutlwanong 2900 - Bopa	Mshenguville,						
	Lesedi	K5 and Block						
		4, K10						
	Matjhabeng: Doornpan N1	N1 Gugulethu	Farm Doornpan 772			250 000		
	Township Est (Phase)					5 000 000		
	Virginia unit 3 & 7 Water and Sewer	Units 3 & 7	Ext 4			6 000 000		
	Upgrading of informal		Ward 19 and 36			TBC		
	settlements in Nyakallong							
	and Allanridge							
	Matjhabeng Mun Planning &	Roma and	Mmamahabane			40 000		
	Surveying 2011-2014	DND and R70	Ext. 4					
	(Mmamahabane 500 - Bopa							

ITE M NO.	PROJECT NAME	WARD NO.	CURRENT STATUS	COMMENT/ NOTES	PROJECT VALUE	BUDGET 2022/23	BUDGET 2023/24	BUDGET 2024/25
	Welkom Hani Park (Thabong Ext 18)				103 950 000	18 900 000	18 900 000	66 150 000
	Welkom Thabong Ext 11 (Dichocolateng)				29 700 000	16 200 000	13 500 000	0
	Welkom Phokeng Infrastructure				22 869 000	0	11 448 000	11 421 000
	Matjhabeng: Water And Sewer Kutlwanong 2900 (k10)				43 875 000	0	21 600 000	22 275 000
	Phomolong: Finalization of Putswastene project (Hlasela)			The project was suspended before township registration, consolidation of ervens and registration of ervens could be finalized	To be verified by PDHS			

4.3.4 Department of Economic, Small Business Development, Tourism and Environmental Affairs (DESTEA)

Project name	Area	Area		Timeframes		Actual budge	Actual budget			
	Location	Ward		Start date	End date	2021/2022	2022/2023	2023/2024		
Update of Wetland Maps	Provincial	N/N	Province	01 April 2022	31 March 2023	No specific Budget, operational Budget	No specific Budget, operational Budget	No specific Budget, operational Budget		
Green Muzzle Anti- poaching Projects	Provincial	N/a	Province	01 April 2022 Monthly	31 March 2023	No specific Budget, operational Budget	No specific Budget, operational Budget	No specific Budget, operational Budget		
90 Environmental activities conducted	All	All	Provincial	01 April 2022	31 March 2024	-	R50 000	R60 000		
Capacity building activities conducted	All	All	Provincial	01 April 2022	31 March 2024	-	R30 000	R40 000		
initiatives to promote renewable energy	All	All	Provincial	01 April 2022	31 March 2024	-	R15 000	R20 000		

4.3.5 Department of Forestry, Fisheries and the Environment

NAME OF PROJECT	DISTRICT	LOCAL MUNICIPALITY TO BENEFIT	NUMBER OF CANDIDATES APPOINTED	RESOURCES PROVIDED BY DEA	KEY PERFORMANCE AREAS
Secondment Of Youth Environmental Coordinators (YCOP programme).	Lejweleputswa	All five local municipalities	Five (5)	Laptops, Transport, Cellphones, salaries for 3 years	 Coordinate ward based environmental education programme Coordinate the school based environmental education programme Focal point for DEA to ensure effective communication and coordination between DEA and the local municipality Provide support in the coordination of stakeholder engagements & events The contracts were extended by two years from April 2022 to March 2024

4.3.6 Provincial Disaster Management Centre

Project name			Coordinates/pr operty	Timefr	rames	Actual budget	
	Location	Ward	description	Start date	End date	2021/2022	2022/2023
Review Matjhabeng Local Municipality Disaster Management Plan	Matjhabeng Local Municipality (Welkom)	All Wards		04 July 2022	31 August 2022		

4.3.7 Department of Police Roads and Transport

Project name	Area		Coordinates/ property	Timef	rames	Actual budget		
	Location	Ward	description	Start date	End date	2021/2022	2022/2023	2023/2024
Non-Motorized Transport (NMT) - Evaluation	All Municipalities in the Province	All	N/A	01 June 2022	31 March 2023	0	0	0

4.3.8 Department of Water and Sanitation

Project name	Area Location Ward		Timeframes		Actual budget		
			Start date	End date	Project Stage	2022/2023	
Refurbishment of Theronia WWTW	Lejweleputswa DM	Welkom	under construction	June 2022	Construction	TBC	

4.3.9 Department of Public works

Project name	Area		Coordinates/ property	Time	frames	Actual budget		
	Location	Ward	description	Start date	End date	2021/2022	2022/2023	2023/2024
National Youth Service	All four Districts and Metro	n/a	n/a	1 April 2022	31 March 2023	5 630m	5 852m	5 852m
Skills Training	All four Districts and Metro	n/a	n/a	1 April 2022	31 March 2023	6 230m	6 652m	6 652m
Cash for Waste	Xhariep District	n/a	n/a	1 April 2022	31 March 2023	4 132m	4 132m	4 132m
Community Work Programme	All four Districts and Metro	n/a	n/a	1 April 2022	31 March 2023	11 954m	11 954m	11 954m
Cleaning and Greening	All four Districts and Metro	n/a	n/a	1 April 2022	31 March 23	5 869m	5 869m	5 869m
Allanridge	Matjhabeng	n/a	28.0015S, 26.8910E	01 July 2022	15 Dec 22	3 529m	3 529m	3 529m

4.3.10 ESKOM and Housing Development Multi Year Planning

Project Name	Current Year	Budget Year	Funding	Project Type	DMRE TOTAL Planned CAPEX Excl 15% VAT 2022/2025	DMRE TOTAL Planned CAPEX Incl 15% VAT INC ADMIN 2022/2025	TOTAL Planned Connections 2022/2025	Average Cost per Connection	Beneficiaries- Village names
				2022-20	D23 Financial Year		•		
Hennenman Rural SS 20MVA Transformer	2021- 2022	2022- 2023	DMRE	Pre- engineering	R 599 797,00	R 689 766,55	0	R -	Hennenman
Kutlwanong Ext 13 Phase 3	2021- 2022	2022- 2023	DMRE	Households	R 825 000,00	R 948 750,00	50	R 16 500,00	Kutlwanong Ext 13 Phase 3
Homestead Development East Ext 15	2021- 2022	2022- 2023	DMRE	Households	R 9 900 000,00	R11385 000,00	600	R 16 500,00	Homestead Development East Ext 15
Phomolong Ext.6 Phase 1 Electrification	2021- 2022	2022- 2023	DMRE	Households	R 3 680 000,00	R 4 232 000,00	240	R 15 333,33	Phomolong Ext.6 Phase 1
Matjhabeng Infills	2021- 2022	2022- 2023	DMRE	Infills	R 68 000,00	R 78 200,00	8	R 8 500,00	Matjhabeng LM
Matjhabeng FDH	2021- 2022	2022- 2023	DMRE	FDH	R 115 000,00	R 132 250,00	5	R 23 000,00	Matjhabeng LM
2023-2024 Financial Year		1	JI		l	1		1	-
Nyakallong	2021- 2022	2023- 2024	DMRE	Pre- Engineering	R 200 000,00	R 230 000,00	0	R -	Nayakalong
Phomolong Ext.6 Electrification Phase 2	2021- 2022	2023- 2024	DMRE	Households	R 4 080 000,00	R4 692 000,00	240	R 17 000,00	Phomolong Ext.6
Hennenman Rural SS 20MVA Transformer	2021- 2022	2023- 2024	DMRE	Infrastructure- Sub	R 16 200 000,00	R18 630000,00	0	R -	Hennenman
Matjhabeng Infills	2021- 2022	2023- 2024	DMRE	Infills	R 68 000,00	R 78 200,00	8	R 8 500,00	Matjhabeng
Matjhabeng FDH	2021- 2022	2023- 2024	DMRE	FDH	R 115 000,00	R 132 250,00	5	R 23 000,00	Matjhabeng

Project Name	Current Year	Budget Year	Funding	Project Type	DMRE TOTAL Planned CAPEX Excl 15% VAT 2022/2025	DMRE TOTAL Planned CAPEX Incl 15% VAT INC ADMIN 2022/2025	TOTAL Planned Connections 2022/2025	Average Cost per Connection	Beneficiaries- Village names
				2024-20	025 Financial Year				_
Phomolong Ext.6	2021-	2024-	DMRE	Households					Phomolong
Electrification Phase 3	2022	2025			R 6 600 000,00	R 7 590 000,00	400	R 16 500,00	Ext.6-
Nayakalong	2021-	2024-	DMRE	Households					Nayakalong
	2022	2025			R 1 650 000,00	R 1 897 500,00	100	R 16 500,00	
Hennenman Rural SS	2022-	2024-	DMRE	Infrastructure-					Hennenman
20MVA Transformer	2023	2025		Sub					
Phase 2 Electrical work					R 8 849 623,00	R10177 066,45	0	R -	
Matjhabeng Infills	2021-	2024-	DMRE	Infills					Matjhabeng
	2022	2025			R 68 000,00	R 78 200,00	8	R 8 500,00	LM
Matjhabeng FDH	2021-	2024-	DMRE	FDH					Matjhabeng
	2022	2025			R 42 500,00	R 48 875,00	5	R 8 500,00	LM
Totals					R 53 060 920,00	R 61 020 058,00	1669		

4.3.11 Other

Item No	Project Name	Implementing Agent	Project Value	Current status	COMMENTS
	Refurbishment of the Virginia way from Virginia to Meloding (6.6km)	Provincial Department of Roads and Transport	R60 000 000	Planning	To be verified if Province will support
	Upgrade of R730 Thabong Interchange	SANRAL	R800 000 000	Design Stage	Project has been suspended until funds are available
	Matjhabeng Municipality: Provide and install an Energy Efficient Street, High Mast and Building lighting Infrastructure for the Matjhabeng Municipal Area.	GIZ/ EEDSM	R18,000,000 And R5,000,000	Implementation Stage	Under execution
	Sunelex 500 MVA PV Plant Project	MLM DMRE National Treasury	R9 billion	TR 1 Stage and feasibility	TR 1 Stage and feasibility

4.4 UNFUNDED PROJECTS

	JNFONDED PROJECTS							
NO.	PROJECT NAME	WARD NO.	CURRENT STATUS	COMMENT/ NOTES	PROJECT VALUE	BUDGET 2022/23	BUDGET 2023/24	BUDGET 2024/25
				MUNICIPAL BUILDIN	IGS			
	Extension of the main Municipal Building and construction of new Council chambers	32	Planning	Current chambers and offices DMREs not address requirements of councilors and officials.	R50 000 000	R25 000 000	R25 000 000	
			MUNICIPA	L SERVICES (WATER, SEV	WER, ELECTRICITY)			
	Service 10 business stands 9520, Welkom	32	Planning		R 1 000 000			
	Service 11 light industrial stands in X39, Welkom	32	Planning	Sewer and water to be constructed to enable development of the stands	R 3 000 000			
	7 ^{de} -laan incorporation (Odendaalsrus)	36	Planning	Old Mine infrastructure.				
	Service 23 light industrial area in Thabong Constantia Road	30	Planning	Stands needed by SMME's for businesses.	R 6 000 000			
	Procure Water Pressure Reduction System (PRV) to reduce the occurrence of burst pipes	All	Planning	No PRV's in Welkom and Thabong to regulate water pressure on old water networks.	R 9 000 000			
	Data logging of bulk water meters to monitor consumption	All	Planning	Procurement of 5 Data Loggers as part of Water	R 1 500 000			

NO.	PROJECT NAME	WARD NO.	CURRENT STATUS	COMMENT/ NOTES	PROJECT VALUE	BUDGET 2022/23	BUDGET 2023/24	BUDGET 2024/25
	trends, trigger alarms and calculate losses due to pipe bursts			Demand Management.				
	Erect Boreholes in all wards	All	Not Registered	1 Borehole Per Ward to alleviate impact of water interruptions				
	Matjhabeng Release of 3000 Services Sites annually	All	Not Registered	Service and release 3000 site per year for next five years				
	,		COMM	IUNITY AND RECREATION	NAL FACILITIES			
	Fencing of Kutlwanong Park	18	Planning		R 1 500 000			
	Develop One (1) per ward	All	Not registered	Create Safe Place for recreational Spaces				
	Build a satellite Fire Station in Thabang	25	Planning	This facility should be at the Centre of Thabong to reduce response time in cases of emergences	R 25 000 000			
	Development and fencing of Fan Park	30	Planning	There is a need for a developed park in the area.	R5 000 000			
	Fencing of Central Park and building of a guard house	27	Planning		R3 000 000			
	Upgrading / Refurbishment of Kutlwanong tennis courts	18	Planning		R15 000 000			Page

NO.	PROJECT NAME	WARD NO.	CURRENT STATUS	COMMENT/ NOTES	PROJECT VALUE	BUDGET 2022/23	BUDGET 2023/24	BUDGET 2024/25
	Upgrading of Thabong Tennis courts	28	Planning		R15 000 000			
	Build an outdoor community gym	11	Planning		R10 000 00			
	Build a cricket pitch	11, 36, 7	Planning		R15 000 000			
	Build Indoor Sports Centres in Allanridge, Kutlwanong, Ventersburg and Bronville/Hani Park area	All	Not Registered					
	Refurbishment of all Municipal Halls	All	Not Registered					
	Plant 10000 trees	All	Not Registered					
			SEW	VER NETWORKS REFURE	BISHMENT			
3.6	Refurbish Brain Street sewer network and upgrade main outfall to Big Frank Pump Station	35	Planning	Regular sewer spillages due to poorly executed project.	R 8 000 000			
3.7	Refurbish Odendaalsrus outfall sewer	36	Planning	Outfall sewer about dysfunctional and sewer spillages on a regular basis.	R14 000 000			Page

NO.	PROJECT NAME	WARD NO.	CURRENT STATUS	COMMENT/ NOTES	PROJECT VALUE	BUDGET 2022/23	BUDGET 2023/24	BUDGET 2024/25
3.9	Hennenman: Replace portion of outfall sewer to eliminate pump station	3	Planning	By replacing portion of network old pump station not needed to be refurbish and eliminate operational and maintenance costs of existing pump station	R 3 000 000			
3.10	Refurbishment of collapsed sewer in Welkom Koppie Alleen Road	27, 32	Planning	If sewer network is not refurbished in time the existing road may also have to be reconstructed at very high cost.	R15 000 000			
5.4	Refurbishment of the sewer network to be functional in Thabong X15N, X18, X19 and X20 (Hani Park) (5100 stands)	11, 12, 13, 14,15, 23	Planning	Existing network not functional. About 5000 stands, most with formal RDP houses, without sewer system.	R80 000 000			
	Refurbishment of the Purified Sewer Effluent (PSE) system in Theronia WWTW	33	Planning	To reduce usage of potable water for irrigation purposes and to regulate Theronia and Flamingo pan levels.	R56 000 000			
			WA	STEWATER TREATMEN	T WORKS			
	Refurbish of	1	Planning	Cleaning of	R 5 000 000			

NO.	PROJECT NAME	WARD NO.	CURRENT STATUS	COMMENT/ NOTES	PROJECT VALUE	BUDGET 2022/23	BUDGET 2023/24	BUDGET 2024/25
	Ventersburg WWTW.			oxidation ponds and refurbish pipe system.				
	Refurbish of Hennenman WWTW as well as main pump station.	2	Planning	Need a refurbishment to ensure that effluent is according to standards	R15 000 000			
	Upgrade and refurbish of Phomolong WWTW to ensure addressing new development.	2	Planning	Current works only sized for current stands.	R20 000 000			
	Refurbish and Upgrade Odendaalsrus WWTW by addressing chlorination, drying beds, maturation ponds and humus tank to comply with Green drop standards.	36	Planning	Needs refurbishment and upgrade to ensure that effluent conform to Green Drop Standards.	R 5 000 000			
				SEWER PUMP STATIO	ONS			
	Refurbish and upgrade the following pump stations: Extension Nr 3,		Planning	Pumpstations in poor condition and spillages occur. health and safety hazard.	R22 000 000			

NO.	PROJECT NAME	WARD NO.	CURRENT STATUS	COMMENT/ NOTES	PROJECT VALUE	BUDGET 2022/23	BUDGET 2023/24	BUDGET 2024/25
	Goudrif Nr 2, Akasia, Goudrif Nr 1, Althea, Meloding, Northern, Ben Regal, Eldorie, Kitty, Gawie Theron and Henneman							
	Replace 450mm rising main line between Major pump station and Theronia sewerage works and enlarge sump of Major pump station.	33	Planning	Infrastructure old. If breakage occur major spillage of raw sewerage into Toronto pan.	R 7 000 000			
	Upgrading of the Klippan Pump station (Including upgrading of the Mostert/ Sand river canal)	32	Planning	Pump station not effective on management of water level of Witpan.	R40 000 000			
	Construct and upgrade security and alarm systems at pump stations and sewerage works to reduce theft and damage to infrastructure	All	Planning	Regular dysfunctional pump stations and WWTW due to theft and vandalism. Expensive to repair.	R15 000 000			
				WATER				
3.19	Replacement of worn-out galvanised steel pipes in	All	Planning	Reduce water loss	R50 000 000			

ITEM NO.	PROJECT NAME	WARD NO.	CURRENT STATUS	COMMENT/ NOTES	PROJECT VALUE	BUDGET 2022/23	BUDGET 2023/24	BUDGET 2024/25
	Matthebase to a							
2.20	Matjhabeng towns	All	Diam'r.	D. J	DE0 000 000			
3.20	Replacement of Asbestos water	All	Planning	Reduce water loss	R50 000 000			
	pipelines in							
	Matjhabeng towns							
	Erect/Construct	All	Not	Reduce the impact				
	Boreholes in all	7 111	registered	of unplanned water				
	wards		registered	supply disruption. 1				
				Borehole per ward				
				ROADS AND ANCILAR	RIES			
	Thabong: Formalise	All	Planning	Intersections	R6 000 000			
	10 busy intersections			operate on				
	with traffic lights			substandard levels				
	(Traffic Impact Study			during peak times				
	to be compiled)			which causing				
				unsafe conditions.				
	Thabong: Formalise	17	Planning		R12 000 000			
	1.7 km of roads							
	(THB272, THB280,							
	THB118, THB278,							
	THB290, THB294,							
	THB 246)	4.5	DI :		D 4 000 000			
	Thabong: Construct	15	Planning		R 4 000 000			
	Dr. Mnyandu							
	Crescent The bears Construct	26	Diamina		D22 000 000			
	Thabong: Construct 3.6 km of roads	26	Planning		R22 000 000			
	(Mosunkutu, Molope,							
	Dr. Makhelemele,							
	South/West,							
	Mofubetsoana,							
	James Ngake,							

NO.	PROJECT NAME	WARD NO.	CURRENT STATUS	COMMENT/ NOTES	PROJECT VALUE	BUDGET 2022/23	BUDGET 2023/24	BUDGET 2024/25
	Mmatsa and Modikeng Street							
	Thabong: Construct 2 km of roads Mmolai Street, George Mooi Street, Lebogang Street, Motshei Street, Tsotetsi Street, Bakodi Street, Mokgomo Street, Ndaki Street.	29	Planning		R 12 000 000			
	Phomolong: Formalise Radebe Road & Basil Read	2	Planning		R 9 000 000			
	Thabong: Pave Moshoeshoe Street, Mike Selloane Street, N.J Ntolo Street, Mlangeni Street, Morolong Street, Mathe Street	14	Planning		R15 000 000			
	Thabong: Dr Mnyandu_Crs, Sambo_Str, E Tshekedi_Str, Bridgeman Botes_Str, L Modimoeng_Str, S Yoyo_Str, Dn Makhethas_Str, Moshoeshoe_Drv	15	Planning		R 13 000 000			
	Mmamahabane: Upgrade roads to the	1	Planning		R 9 000 000			

NO.	PROJECT NAME	WARD NO.	CURRENT STATUS	COMMENT/ NOTES	PROJECT VALUE	BUDGET 2022/23	BUDGET 2023/24	BUDGET 2024/25
	Primary Schools and Clinics							
	Thabong Construct Road THB 192 (Constantia Road)	13	Planning		R 2 000 000			
	Virginia Way Service lanes	9	Planning	Formal high-income area with developed stands	R 3 000 000			
	Meloding: Construct roads to accommodate stormwater challenges MEL9,10,13,14,165 & 398	4,7	Planning	Stormwater challenges.	R 9 000 000			
	Thabong: Construct RP Teheli and THB 360,361,364 & 523 to address taxi routes and storm water challenges	16	Planning	Stormwater challenges.	R10 000 000			
	Thabong T15: Construction of roads to address taxi route and storm water challenges THB 341, 342 & THB350	16	Planning	Stormwater challenges.	R 6 000 000			
	Kutlwanong: K9 north portion where roads are inaccessible	10, 18	Planning	Stormwater challenges.	R 24 000 000			
	Welkom: Upgrade Arrarat and Volks	34	Planning	High occurrence of accidents. Traffic	R 5 000 000			

NO.	PROJECT NAME	WARD NO.	CURRENT STATUS	COMMENT/ NOTES	PROJECT VALUE	BUDGET 2022/23	BUDGET 2023/24	BUDGET 2024/25
	Road intersection			Department need to regulate during peak times.				
	Welkom: Upgrade Tempest and Pretorius Street intersection	27	Planning	High occurrence of accidents. Traffic Department need to regulate during peak times.	R 4 000 000			
	Riebeeckstad: Craib Avenue and Lois Str	25	Planning	High occurrence of accidents	R 3 000 000			
	Thabong: Formalize busy intersections with traffic lights (Traffic impact study to be compiled)	30,26,29	Planning	Outcome of preliminary Taxi study in CBD	R 7 000 000			
	Power and Pambili Road intersection	32	Planning	Problematic intersection	R 1 000 000			
	Rebuild Alma Road	27	Planning	Existing road in poor condition. Past expected lifetime.	R 10 000 000			
	Rebuild Stateway service lanes	27,32, 34	Planning	Roads damaged during sewer constructions.	R15 000 000			
	Rebuild Second street between Stateway and Half street and address storm water problems.	32	Planning	Existing road in poor condition. Past expected lifetime.	R 5 000 000			
	Construct un- designed Gravel roads to give	All	Planning	To address problematic roads where residents	R15 000 000			

NO.	PROJECT NAME	WARD NO.	CURRENT STATUS	COMMENT/ NOTES	PROJECT VALUE	BUDGET 2022/23	BUDGET 2023/24	BUDGET 2024/25
	residents access to stands in rainy season at 15Km per annum			cannot reach their houses during wet weather.				
	Complete the Street identification program.	All	Planning	Street naming project	R 10 000 000			
	Create a street sign asset management system, survey existing indicators and update system.	All	Planning	Was done by Market Demand. Must be verified and updated.	R 2 500 000			
	Installation/construct ion/upgrading of road sign posting to ensure safe operation of traffic.	All	Planning		R 5 000 000			
	Refurbish and upgrade overhead signage and lighting to enhance driving directions though towns and safe operation thereof.	All	Planning	Signage needs refurbishment. More than 30-year-old without any maintenance.	R10 000 000			
	<u> </u>			STORMWATER	•			
	Construct and upgrade pedestrian bridges over main storm water channels to ensure safe crossing thereof. Stateway (2),	12	Planning		R 2 600 000	R 1 000 000	R 1 600 000	

NO.	PROJECT NAME	WARD NO.	CURRENT STATUS	COMMENT/ NOTES	PROJECT VALUE	BUDGET 2022/23	BUDGET 2023/24	BUDGET 2024/25
	Togo Drive (1), Moshoeshoe railway (1), Nkoane Road (5), and Buicke Tshabalala (2)							
	Upgrade main storm water system in Geelwortel /Toronto channel (2km)	28	Planning	To manage water level of Toronto, pan lake	R 5 000 000			
	Odendaalsrus: refurbish main outfall storm water canal from Taxi Rank to the vlei area	36	Planning	Part of major system. Needs refurbishment before more damage occur.	R 6 000 000			
	Virginia: Dam wall in Sand River: Upgrade / maintenance as required by law.	2	Planning	Legislation	R 3 000 000			
	Retention dams for preventing flooding of Tana Street	32	Planning	Houses flooded regularly during rainstorms.	R 3 000 000			
	Address storm water on existing roads prone to flooding in all towns	All	Planning	Attend to stormwater challenges where water stands after rainstorms and damage road infrastructure.	R 1 000 000			
	Extend Xaluva channel north of Nkoane Road	28	Planning	Formalize canal to improve affectivity and reduce maintenance	R 2 000 000			

NO.	PROJECT NAME	WARD NO.	CURRENT STATUS	COMMENT/ NOTES	PROJECT VALUE	BUDGET 2022/23	BUDGET 2023/24	BUDGET 2024/25
				actions and costs				
	Extend Bronville X9 channel to Blesbokpan	11	Planning	Formalize canal to improve affectivity and reduce maintenance	R 3 000 000			
				actions and costs				
	Upgrade storm water in Dr Tlali Street	28	Planning	Formalize canal to improve affectivity and reduce maintenance actions and costs	R 2 500 000			
	Odendaalsrus: refurbish main outfall storm water canal from Taxi Rank to the vlei area	36	Planning	Formalize canal to improve affectivity and reduce maintenance actions and costs	R 6 000 000			
	Upgrade main storm water system in Meloding near railway crossing	4,5,6,7,9	Planning	Formalize canal to improve affectivity and reduce maintenance actions and costs	R 7 000 000			
	Phomolong: Upgrade informal canal from road PHO 146 to the main canal and on stand 10839	2	Planning	Formalize canal to improve affectivity and reduce maintenance actions and costs	R 1 500 000			
	Phomolong: construction of new canal from WWTP to spruit	3	Planning	Proper management of effluent to curb erosion.	R 5 000 000			
	Thandanani (2010): Construction of	25	Planning	Stormwater management to	R 1 000 000			

NO.	PROJECT NAME	WARD NO.	CURRENT STATUS	COMMENT/ NOTES	PROJECT VALUE	BUDGET 2022/23	BUDGET 2023/24	BUDGET 2024/25
	storm water cut off drains			prevent damage to property.				
	Finalization of Uitsig canal retention dam (Stand 8083 Thabong).	29	Planning		R 5 000 000			
	Formalizing storm water canal at school in T15	16	Planning		R 500 000			
	Formalizing storm water canal in Thuhlwane street: Thabong	29, 31	Planning		R 5 000 000			
	Formalizing storm water canal at A Phakathi near Nkoane road	16,25	Planning		R 300 000			
	Concrete Lining existing canals at 5km per annum.	All	Planning		R40 000 000			
	Virginia: Dam wall in Sand River: Upgrade / maintenance as required by law.	8, 9	Planning		R 3 000 000			
	Retention dams at Meloding (Albany)	5,9	Planning		R 3 000 000			
	Retention dams for preventing flooding of Tana Street	27	Planning		R 6 000 000			
	Relining of Stateway Canal Lindsey to Anthony	29	Planning		R 4 000 000			

NO.	PROJECT NAME	WARD NO.	CURRENT STATUS	COMMENT/ NOTES	PROJECT VALUE	BUDGET 2022/23	BUDGET 2023/24	BUDGET 2024/25				
	BUILDINGS											
	Upgrading of Industrial Park, Meloding municipal offices, Long Road flats, Welkom show grounds, Klippan Training centre, 7de Laan Odendaalsrus	5,30,32, 36	Planning		R 4 000 000							
	Upgrading of Old Public Safety building	27	Planning		R 3 000 000							

PROJECT NAME	WARD NO.	CURRENT STATUS	COMMENT/ NOTES	PROJECT VALUE	BUDGET 2022/23	BUDGET 2023/24	BUDGET 2024/25				
			ELECTRICITY								
132KV DISTRIBUTION											
WELKOM Upgrade of SCADA system	32	Planning	Ensure control over remote substations	R10,722,536	R3,668,236	R2.821,720	R4,232,580				
WELKOM Reinstatement of the 20MVA 132KV/11kV/6.6kV vandalized Urania Substation at Bronville Town Area	32	Planning	To ensure an effective and safe 132kV Distribution network	R126,837,499.90	R14,587,499.9 O	R15,000,000.0 0	R97,249,999.3 3				
		ADMII	NISTRATION AND STRATEG	GIC PLANNING							
Matjhabeng Energy Efficiency residential load	All	Planning	Council benefiting from the time of use tariffs	R 5,819,726.	R 5,819,726.						

PROJECT NAME	WARD NO.	CURRENT STATUS	COMMENT/ NOTES	PROJECT VALUE	BUDGET 2022/23	BUDGET 2023/24	BUDGET 2024/25
management							
MATJHABENG Ring fencing and Asset Evaluation of the Matjhabeng Electrical Engineering Services Department - All 6 Towns	All	Planning	To ensure effective and efficient electrical service delivery to the community of the Matjhabeng Municipality that comply to the NERSA licensing requirements.	R 5,344,337	R 5,344,337		
WELKOM Quality of supply	All	Planning	To ensure that a good quality of supply is provided to the community	R 4,384,247	R2,630,548	R1,227,589	R526,109

ITEM NO.	PROJECT NAME	WARD NO.	CURRENT STATUS	COMMENT/ NOTES	PROJECT VALUE	BUDGET 2022/23	BUDGET 2023/24	BUDGET 2024/25				
	DISTRIBUTION LOW AND MEDIUM VOLTAGE											
	VENTERSBURG Electrification 75 stands X1	1	Planning	To ensure the effectiveness of the medium voltage distribution networks	R12,884,038	R12,884,038						
	HENNENMAN Electrification 11 Stands X12	3	Planning	To ensure the effectiveness of the medium voltage distribution networks	R12,666,804	R12,104,295	R562,508					
	Welkom Re Electrification of Phomolong Rheeders Park X2 583 stands	35	Planning	To ensure the effectiveness of the medium voltage distribution networks	R 11,169,976	R 11,169,976						

Welkom Re Electrification of Naude Ville X2 330 stands	32	Planning	To ensure the effectiveness of the medium voltage distribution networks	R18,341,180	R9,170,590	R9,170,590	
WELKOM Alma development	27,10	Planning	To ensure the effectiveness of the medium voltage distribution networks	R19,131261	R6,377,087	R6,377,087	
HENNENMAN Ring electrical supply 11kV Atlas Street	3	Planning	To ensure the effectiveness of the medium voltage distribution networks	R562,508	R562,508		
HENNENMAN Ring electrical supply 11kV Goud Street	3	Planning	To ensure the effectiveness of the medium voltage distribution networks	R669,753	R669,753		

ITEM NO.	PROJECT NAME	WARD NO.	CURRENT STATUS	COMMENT/ NOTES	PROJECT VALUE	BUDGET 2022/23	BUDGET 2023/24	BUDGET 2024/25
	ODENDAALSRUS Provision and installation of a 11kV electrical main electrical supply to Hospitalpark from Sub 1A (1.7km)	35	Planning	To ensure the effectiveness of the medium voltage distribution networks	R 4,047,610	R 4,047,610		
	ODENDAALSRUS Provision and installation of a 11kV electrical ring and interconnector feeders between Hospital Park and	36	Planning	To ensure the effectiveness of the medium voltage distribution networks	R2,638,308	R2,638,308		

Eldorie (2.4km)						
ODENDAALSRUS Upgrade electrical supply to Du Plessis Single	36	Planning	To ensure the effectiveness of the medium voltage distribution networks	R 210,443	R 210,443	
ODENDAALSRUS Complete 11kV electrical ring feed in CBD Area (Odendaal Street)	36	Planning	To ensure the effectiveness of the medium voltage distribution networks	R 236,749	R 236,749	
ODENDAALSRUS Replace stolen 11kV Medium Voltage Supply cable between Sub 8 and Mini Substation MS 17B Industrial Area	35	Planning	To ensure the effectiveness of the medium voltage distribution networks	R 1,203,675	R 1,203,675	

ITEM NO.	PROJECT NAME	WARD NO.	CURRENT STATUS	COMMENT/ NOTES	PROJECT VALUE	BUDGET 2022/23	BUDGET 2023/24	BUDGET 2024/25
	ODENDAALSRUS Replace stolen 11kV Medium Voltage Supply cable between Sub 1A and Mini Substation MS5	36	Planning	To ensure the effectiveness of the medium voltage distribution networks	R 717,422	R 717,422		
	ODENDAALSRUS Replace 11kV Medium Voltage Supply ring feeder cable between Sub 18 MS 18A and MS18 Eldorie	36	Planning	To ensure the effectiveness of the medium voltage distribution networks	R2,539,548	R2,539,548		

ODENDAALSRUS Upgrading of overhead electrical networks that was damaged due theft and vandalism	35,36	Planning	To ensure the effectiveness of the medium voltage distribution networks	R19,075,277	R6,358,425	R6,358,425	R6,358,425
WELKOM Ring feed Vista & Bongani Hospital	28	Planning	To ensure the effectiveness of the medium voltage distribution networks	R 3,395,161		R 3,395,161	
WELKOM ST Helena upgrading of cable distribution network	32	Planning	To ensure the effectiveness of the medium voltage distribution networks	R2,805,918	R1,052,219	R1,052,219	R701,479

ITEM NO.	PROJECT NAME	WARD NO.	CURRENT STATUS	COMMENT/ NOTES	PROJECT VALUE	BUDGET 2022/23	BUDGET 2023/24	BUDGET 2024/25
	VIRGINIA Upgrading of electrical ring feed 11kV to Fauna Park	9	Planning	To ensure the effectiveness of the medium voltage distribution networks	R 2,200,892	R1,052,219	R1,149,672	
	VIRGINIA Upgrading of electrical ring feed 11kV to Baobab Str	9	Planning	To ensure the effectiveness of the medium voltage distribution networks	R 350,739	R35,073	R315,665	
	VIRGINIA Upgrading of electrical ring feed 11kV to Virginia and Harmony	8	Planning	To ensure the effectiveness of the medium voltage distribution networks	R 1,094,308	R526,109	R568,198	

WELKOM Upgrading of the Helena Electrica distribution network		Planning	To ensure the effectiveness of the medium voltage distribution networks	R 8,618,943	R6,865,244	R1,052,219	R701,479
WELKOM DMRE Electrification Extension X15 X Thabong Bronvil Phase 6	9	Planning	To ensure the effectiveness of the medium voltage distribution networks	R 7,316,719	R5,563,020	R1,753,698	
WELKOM Provision and Installation of a Bulk supply Overhead Line Bronville and Extension 15 Thabong	12	Planning	To ensure the effectiveness of the medium voltage distribution networks	R 3,507,397	R1,753,698	R1,753,698	

ITEM NO.	PROJECT NAME	WARD NO.	CURRENT STATUS	COMMENT/ NOTES	PROJECT VALUE	BUDGET 2022/23	BUDGET 2023/24	BUDGET 2024/25
	WELKOM Upgrading medium voltage network Flamingo Park	34	Planning	To ensure the effectiveness of the medium voltage distribution networks	R 2,104,438	R1,052,219	R1,052,219	
	WELKOM Upgrading medium voltage network Stateway new Businesses	32,33	Planning	To ensure the effectiveness of the medium voltage distribution networks	R 11,478,756	R5,579,951	R3,985,679	R1,913,126
	WELKOM Upgrading medium voltage network EXT 9 &15	12	Planning	To ensure the effectiveness of the medium voltage distribution	R 2,104,438		R1,052,219	R1,052,219

			networks				
WELKOM Upgrading medium voltage network Civic Centre	32	Planning	To ensure the effectiveness of the medium voltage distribution networks	R 7,683,203	R 7,683,203		
WELKOM Upgrading medium voltage network Industrial Area	27	Planning	To ensure the effectiveness of the medium voltage distribution networks	R5,101,669	R5,101,669		
HENNENMAN Replace overhead transmission lines in Fabriek street	3	Planning	To ensure the effectiveness of the medium voltage distribution networks	R385,813		R385,813	

ITEM NO.	PROJECT NAME	WARD NO.	CURRENT STATUS	COMMENT/ NOTES	PROJECT VALUE	BUDGET 2022/23	BUDGET 2023/24	BUDGET 2024/25
	WELKOM Rehabilitation of low voltage reticulation Phase 1 Bedelia	33	Planning	To ensure the effectiveness of the medium voltage distribution networks	R 2,893,603	R1,139,904	R1,753,698	
	WELKOM Ext 19 LT electrical reticulation upgrade	12	Planning	To ensure the effectiveness of the medium voltage distribution networks	R1,155,658	R526,109	R629,549	
	WELKOM Flamingo Park LT Electrical distribution upgrade	34	Planning	To ensure the effectiveness of the medium voltage distribution	R 1,728,485	R876,849	R851,636	Pago

			networks				
WELKOM Upgrade of SCADA system and the Control Room at CBD Substation	27,32,33 ,34,35	Planning	Ensure control over remote substations	R 18,341,180	R9,876,020	R2,821,720	R5,643,440
			STREET LIGHTS				
PHOMOLONG Provision and installation of Street Lighting for main entrance road 6013.29 meters	2,3	Planning	To ensure an effective service and adhere to road ordinances as well SANS regulations	R 1,963,163	R654,387	R654,387	R654,387
NYAKALONG Provision and installation of Street Lighting for main entrance road 1416.16 meters	36,19	Planning	To ensure an effective service and adhere to road ordinances as well SANS regulations	R482,335	R482,335		

ITEM NO.	PROJECT NAME	WARD NO.	CURRENT STATUS	COMMENT/ NOTES	PROJECT VALUE	BUDGET 2022/23	BUDGET 2023/24	BUDGET 2024/25
	MMAMAHABANE Provision and installation of Street Lighting for main entrance road 4089.42 meters	1	Planning	To ensure an effective service and adhere to road ordinances as well SANS regulations	R 1,335,079	R445,026	R445,026	
	MELODING Provision and installation of Street Lighting for main entrance road	4,5,6,7,9	Planning	To ensure an effective service and adhere to road ordinances as well SANS regulations	R 1,758,359	R586,119	R586,119	Page

5882.04 meters							
KUTLWANONG Provision and installation of Street Lighting for main entrance road 1128.54 meters	18,20,22 ,10	Planning	To ensure an effective service and adhere to road ordinances as well SANS regulations	R 368,436			R 368,436
KUTLWANONG Provision and installation of 118 Solar Street Lighting in Kutlwanong	18,20,22 ,11	Planning	To ensure an effective service and adhere to road ordinances as well SANS regulations	R 4,655,838	R 4,655,838		
THABONG: NKOANE ROAD Provision and installation of Street Lighting for main entrance road 6294.79 meters	16,17,26 ,29	Planning	To ensure an effective service and adhere to road ordinances as well SANS regulations	R 2,055,072		R 2,055,072	

ITEM NO.	PROJECT NAME	WARD NO.	CURRENT STATUS	COMMENT/ NOTES	PROJECT VALUE	BUDGET 2022/23	BUDGET 2023/24	BUDGET 2024/25
	THABONG: MANGOSUTHU BUTHELEZI ROAD Provision and installation of Street Lighting for main entrance road 1936.4 meters	14	Planning	To ensure an effective service and adhere to road ordinances as well SANS regulations	R 632,179		R 632,179	

THABONG: PHAKATI ROAD Provision and installation of Street Lighting for main entrance road 1959.05 meters	28	Planning	To ensure an effective service and adhere to road ordinances as well SANS regulations	R 639,574		R 639,574	
THABONG: NDAKI ROAD Provision and installation of Street Lighting for main entrance road 7225.81 meters	26	Planning	To ensure an effective service and adhere to road ordinances as well SANS regulations	R 2,359,042		R 2,359,042	
THABONG: MOTHUSI ROAD Provision and installation of Street Lighting for main entrance road 2124.26 meters	29,31	Planning	To ensure an effective service and adhere to road ordinances as well SANS regulations	R 693,511	R 693,511		

ITEM NO.	PROJECT NAME	WARD NO.	CURRENT STATUS	COMMENT/ NOTES	PROJECT VALUE	BUDGET 2022/23	BUDGET 2023/24	BUDGET 2024/25
	THABONG: CONSTANTIA ROAD Provision and installation of Street Lighting for main entrance road 2124.26 meters	30,12,14	Planning	To ensure an effective service and adhere to road ordinances as well SANS regulations	R1,875,627	R1,875,627		
	HENNENMAN Provision and installation of two (2) high mast lights for Phomolong	2,3	Planning	To ensure a safe living environment in the previous disadvantage areas	R1,269,774	R634,887	R634,887	
	VIRGINIA Provisioning and installation of Two(2) high mast lights in Saaiplaas	8	Planning	To ensure a safe living environment in the previous disadvantage areas	R1,269,774	R634,887	R634,887	
	VIRGINIA Provision and installation of High mast and streetlights in Virginia	4,8,9	Planning	To ensure a safe living environment in the previous disadvantage areas	R1,202,160		R526,109	R676,050
	VIRGINIA Provisioning and installation of Two (2) high mast lights Meloding	4,5,6,7,9	Planning	To ensure a safe living environment in the previous disadvantage areas	R1,269,774	R634,887	R634,887	
	VIRGINIA Provisioning and installation of Ten high mast lights Meloding Albany	7	Planning	To ensure a safe living environment in the previous disadvantage areas	R6,348,870	R1,587,217	R1,587,217	R3,174,414

ITEM NO.	PROJECT NAME	WARD NO.	CURRENT STATUS	COMMENT/ NOTES	PROJECT VALUE	BUDGET 2022/23	BUDGET 2023/24	BUDGET 2024/25
	ODENDAALSRUS Provision and installation of Ten (10) high mast lights in Odendaalsrus Ward 35	35	Planning	To ensure a safe living environment in the previous disadvantage areas	R6,348,870	R1,587,217	R1,587,217	R3,174,414
	ODENDAALSRUS Provision and installation of Thirteen (13) high mast lights in Kutlwanong	10,18,20 ,21,22	Planning	To ensure a safe living environment in the previous disadvantage areas	R8,253,531	R2,063,382	R2,063,382	R4,126,764
	ALLANRIDGE Provision and installation of Six (6) high mast lights in Nayakalong	36	Planning	To ensure a safe living environment in the previous disadvantage areas	R3,809,322	R952,330	R952,330	R1904660
	WELKOM Five (5) High mast lights Hani Park, Bronville	11,12,23	Planning	To ensure a safe living environment in the previous disadvantage areas	R3,174,435	R793,608	R793,608	R1,587,216
	WELKOM One (1) High mast lights Phomolong Ext2	35	Planning	To ensure a safe living environment in the previous disadvantage areas	R634,887		R634,887	
	WELKOM Seven (7) High mast lights Welkom Reitz Park Ward 27	27	Planning	To ensure a safe living environment in the previous disadvantage areas	R4,444,209	R1,111,052	R1,111,052	R2,222,104

ITEM NO.	PROJECT NAME	WARD NO.	CURRENT STATUS	COMMENT/ NOTES	PROJECT VALUE	BUDGET 2022/23	BUDGET 2023/24	BUDGET 2024/25
	WELKOM 26 High mast lights Thabong	11,13,12 ,14,15,1 6,17,23, 25,26,29 ,30,31,2 7	Planning	To ensure a safe living environment in the previous disadvantage areas	R16,507,062	R4,126,765	R4,126,765	R8,253,530
	VENTERSBURG Three (3) High Mast Lights in Mmamahabane	1	Planning	To ensure a safe living environment in the previous disadvantage areas	R1,904,661	R476,165	R476,165	R952,330
	VENTERSBURG Upgrading of streetlights	1	Planning	To ensure an effective service and adhere to road ordinances as well SANS regulations	R212,197		R212,197	
	HENNENMAN Upgrading of streetlights in Hennenman Town	3	Planning	To ensure an effective service and adhere to road ordinances as well SANS regulations	R231,458		R231,458	
	ODENDAALSRUS Provision and installation of streetlights Mimosa Way	36	Planning	To ensure an effective service and adhere to road ordinances as well SANS regulations	R350,739	R350,739		
	WELKOM Central Park lighting	32	Planning	To ensure an effective service and adhere to road ordinances as well SANS regulations	R210,443	R210,443		

ITEM NO.	PROJECT NAME	WARD NO.	CURRENT STATUS	COMMENT/ NOTES	PROJECT VALUE	BUDGET 2022/23	BUDGET 2023/24	BUDGET 2024/25
	WELKOM Koppie Alleen Street replacement stolen and vandalized streetlight infrastructure and the reinstallation thereof so to minimize the theft of the electrical cable installations.	33	Planning	To ensure an effective service and adhere to road ordinances as well SANS regulations	R 3,950,408	R 3,950,408		
	Matjhabeng Municipality Provide and install a streetlight management system for the Matjhabeng Municipal Area.	All wards	Planning	To ensure an effective service and adhere to road ordinances as well SANS regulations	R16,930,320	R4,232,580	R4,232,580	R8,465,160
	Matjhabeng Municipality Provide and install an Energy efficient streetlight and building project system for the Matjhabeng Municipal Area.	All wards	Planning	To ensure an effective service and adhere to road ordinances as well SANS regulations	R21,162,900	R5,643,440	R5,643,440	R11,286,880
				Electrical workshop	p			
	WELKOM Mini-Substation Replacement	12,32	Planning	Ensure sustainable infrastructure	R 1,915,565	R638,521	R638,521	R638,521

4.5 Infrastructure Asset Maintenance Programmes

ITEM NO.	PROJECT NAME	WARD NO.	CURRENT STATUS	COMMENT/ NOTES	PROJECT VALUE	BUDGET 2022/23	BUDGET 2023/24	BUDGET 2024/25
				WATER SERVICES	5			
6.4.1	Installation of water meters on areas without any and replacement of all dysfunctional water meters	All	Planning	Water Demand to reduce water loss and unaccounted-for water.	R3 000 000	R 3 000 000	R 3 000 000	R 3 000 000
	Install water meters at developed parks and communal standpipes.	All	Implementatio n	Water Demand to reduce water loss and unaccounted for water.	R 500 000	R 500 0000		
	Replacement of non-functional and worn-out Valves and hydrants	All	Planning	Water Demand to reduce water loss	R 5 000 000	R 1 000 000	R 1 000 000	R 1 000 000
	Conduct leak detection investigation and analysis to determine priority list and develop water loss monitoring database.	All	Planning	Water Demand to reduce water loss	R 4 000 000	R 4 000 000		
	Implement leak detection system and equipment	All	Planning	Water Demand to reduce water loss	R10 000 000	R 2 000 000	R 2 000 000	R 2 000 000

ITEM	PROJECT NAME	WARD	CURRENT	COMMENT/ NOTES	PROJECT	BUDGET	BUDGET	BUDGET			
NO.		NO.	STATUS		VALUE	2022/23	2023/24	2024/25			
				SANITATION SERVI	CES						
	Refurbishment of	35		Reduce sewerage	R 500 000	R 500 000					
	collapsed line in			spillages							
	Anthony Road,										
	Odendaalsrus										
	Virginia Industrial	9	Designed		R 2 000 000	R 2 000 000					
	Area outfall sewer		internal								
	upgrade										
	WASTEWATER TREATMENT PLANTS AND PUMPSTATION										
	Refurbish of	32	Construction	Construction	R10 000 000	R 2 000 000					
	Witpan Sewerage										
	works										
	Cleaning of sumps	All	O&M								
	in Pump Stations			Planning	R 5 000 000	R 1 000 000	R 1 000 000	R 1 000 000			
	as and when										
	needed										
	(Term-Contracts)										
	Erect 1 Borehole	All	Not registered	Reduce impact of							
	per ward			unplanned water cuts							
				ROADS AND STORM\	WATER						
	Repair or replace	All	O&M		R10 000 000	R 1 500 000	R 1 500 000	R 1 500 000			
	damaged and										
	stolen catch pit										
	and manhole lids										
	Upgrade catch	All	O&M		R 4 000 000	R 1 000 000	R 1 000 000	R 1 000 000			
	pits with limited										
	capacity to										
	enhance storm										
	water										
	functionality.										
	Crack sealing of	All	Planning		R 21 000 000	R 7 000 000	R 7 000 000	R 7 000 000			
	roads to prevent										
				1							

ITEM NO.	PROJECT NAME	WARD NO.	CURRENT STATUS	COMMENT/ NOTES	PROJECT VALUE	BUDGET 2022/23	BUDGET 2023/24	BUDGET 2024/25
	water seepage into base layers and extend life expectancy (Km)							
	Repair potholes in formal roads to reduce deterioration and ensure safe usage thereof (m2).	All	O&M		R25 000 000	R5 000 000	R5 000 000	R5 000 000
	Resealing of roads of roads	All	O&M		R100 000 000	R37 000 000	R37 000 000	R37 000 000
	Gravelling of Roads	All	O&M		R25 000 000	R5 000 000	R5 000 000	R5 000 000
	Cleaning of lined storm water canals in the whole of Matjhabeng once a year.	All	O&M		R 4 000 000	R 800 000	R 800 000	R 800 000
	Cleaning of unlined storm water canals in Matjhabeng twice a year.	All	O&M		R 6 000 000	R 1 200 000	R 1 200 000	R 1 200 000
	Cleaning and maintenance of existing storm water drainage pipes (Operational)	35,36	O&M		R 13 000 000	R 2 600 000	R 2 600 000	R 2 600 000
	,		•	BUILDINGS	•		•	

ITEM NO.	PROJECT NAME	WARD NO.	CURRENT STATUS	COMMENT/ NOTES	PROJECT VALUE	BUDGET 2022/23	BUDGET 2023/24	BUDGET 2024/25
	Build new Council chambers and extend Municipal offices Matjhabeng Release of	32	Planning	Current chambers and offices DMREs not address requirements of councilors and officials.	R 20m	R 700 000	R 5 000 000	R10 000 000
	Refurbishment of all Municipal Halls	All	Not Registered	Nyakallong community hall, Allanridge Community Hall, Kutlwanong Community Hall, Odendaalsrus Community Hall, Thabong Community Centre, Thabong indoor sports Centre, Bronville Community Hall, Flamingo Hall, Ferdie Meyer Hall, Meloding Community Hall, Virginia Town Hall, Ventersburg Town hall, Mmamahabane Hall, Toronto Hall, Welkom Club, Rovers Club, Ernest Oppenheimer Theatre				
	Erect Indoor Sports Centres	All	Not registered	Bronville/Hani Park Kutlwanong Allanridge Ventersbur				
	Erect Matjhabeng Youth Centres	All	Not Registered	1 Youth Centre per wards				

ITEM NO.	PROJECT NAME	WARD NO.	CURRENT STATUS	COMMENT/ NOTES	PROJECT VALUE	BUDGET 2022/23	BUDGET 2023/24	BUDGET 2024/25
				ELECTRICITY				
	WELKOM Upgrading breakers and isolators 132KV reticulation	32	Planning	To ensure an effective and safe 132kV Distribution network	R1,480,840	R878,849	R583,991	
	WELKOM Main intake test, upgrade and repairs to 132KV	32	Planning	To ensure an effective and safe 132kV Distribution network	R1,006,879	R637,708	R369,171	
			ADM	INISTRATION AND STRATE	GIC PLANNING			
	HENNENMAN Upgrading of load control	3	Planning	Council benefiting from the time of use tariffs	R1,315,274	R1,315,274		
	ODENDAALSRUS Upgrading of load control	1	Planning	Council benefiting from the time of use tariffs	R175,369	R175,369		
	VIRGINIA Upgrading of load control system Virginia	9	Planning	Council benefiting from the time of use tariffs	R360,739	R360,739		
	WELKOM Upgrading load control Welkom	32,33,	Planning	Council benefiting from the time of use tariffs	R701,479	R701,479		
	MATJHABENG Upgrading of remote meter reading software for the Matjhabeng Electrical Engineering Services Dep	All	Planning	Ensuring that use is made of the saving that will be obtained with the implementation of the time of use tariffs that was approved by the NERSA	R31,885	R31,885		

ITEM NO.	PROJECT NAME	WARD NO.	CURRENT STATUS	COMMENT/ NOTES	PROJECT VALUE	BUDGET 2022/23	BUDGET 2023/24	BUDGET 2024/25
	MATJHABENG Conduct a Risk assessment for the Electrical Engineering Services in terms of the OHS Act 85/1993	All	Planning	To ensure a safe working environment for the Electrical Engineering Services Department	R263,054	R263,054		
	WELKOM Quality of supply	All	Planning	To ensure that a good quality of supply is provided to the community	R 4,384,247	R2,630,548	R1,277,589	R525,109
	Matjhabeng Installation of Smart meters	All	Not Registered	Improve revenue collection and deal with bypass connection				
	Matjhabeng installation of Zonal meters	All	Not Registered	Early detection of burst pipes and usage patterns				
			DIST	RIBUTION LOW AND MEDI	UM VOLTAGE			
	ODENDAALSRUS Upgrade electrical distribution boxes	35,36	Planning	To ensure the effectiveness of the medium voltage distribution networks	R 158 110	R 105 406	R 52 703	
	VENTERSBURG Provision and installation protection relays	1	Planning	Insuring a safe working environment	R131,527	R131,527		
	HENNENMAN Provision and installation protection relays	3	Planning	Insuring a safe working environment	R424,395		R175,369	R249,025

ITEM NO.	PROJECT NAME	WARD NO.	CURRENT STATUS	COMMENT/ NOTES	PROJECT VALUE	BUDGET 2022/23	BUDGET 2023/24	BUDGET 2024/25
	VIRGINIA Upgrading of protection relays	4,8,9	Planning	Insuring a safe working environment	R852,297	R150,818	R350,739	R350,739
	ODENDAALSRUS Upgrading of protection relays	35,36	Planning	Insuring a safe working environment	R850,544	R526,109	R324,434	
	WELKOM Upgrading of protection relays	27,32,3 3,34,35	Planning	Insuring a safe working environment	R1,867,187	R622,395	R622,395	R622,395
	VIRGINIA Provision and installation of remote Electrical metering systems	8,9	Planning	Ensuring that use is made of the saving that will be obtained with the implementation of the time of use tariffs that was approved by NERSA	R315,655	R52,610	R263,054	
	ODENDAALSRUS Provision and installation of remote Electrical metering systems	35,36	Planning	Ensuring that use is made of the saving that will be obtained with the implementation of the time of use tariffs that was approved by NERSA	R 510,817	R324,083	R 186,733	
	WELKOM Provision and installation of remote Electrical metering systems	27,32,3 3,34,35	Planning	Ensuring that use is made of the saving that will be obtained with the implementation of the time of use tariffs that was approved by NERSA	R 3,332,024	R1,110,674	R1,110,674	R1,110,674

ITEM NO.	PROJECT NAME	WARD NO.	CURRENT STATUS	COMMENT/ NOTES	PROJECT VALUE	BUDGET 2022/23	BUDGET 2023/24	BUDGET 2024/25
	MATJHABENG Testing and verification of all large electrical consumer connections to the NRS 058 regulations in all towns by a SANAS approved authority		Planning	Ensuring that use is made of the saving that will be obtained with the implementation of the time of use tariffs that was approved by NERSA	R 6,563,218	R 2,187,739	R 2,187,739	R 2,187,739
	,			REVENUE PROTECTION	ON			
	VENTERSBURG Provision and installation of an STS pre-paid electrical meters	1	Planning	To ensure that an effective and efficient service is rendered	R192,906	R192,906		
	HENNENMAN Provision and installation of an STS pre-paid electrical meters	3	Planning	To ensure that an effective and efficient service is rendered	R192,906	R192,906		
	VIRGINIA Upgrading of STS pre-paid electrical metering system	4,8,9	Planning	To ensure that an effective and efficient service is rendered	R210,443	R210,443		
	ODENDAALSRUS Upgrading of STS pre-paid electrical metering system	35,36	Planning	To ensure that an effective and efficient service is rendered	R368,276	R157,832	R210,443	
	ALLANRIDGE Provision and installation of STS	36	Planning	To ensure that an effective and efficient service is rendered	R192,906	R149,064	R43,842	

ITEM NO.	PROJECT NAME	WARD NO.	CURRENT STATUS	COMMENT/ NOTES	PROJECT VALUE	BUDGET 2022/23	BUDGET 2023/24	BUDGET 2024/25
	pre-paid electrical metering system							
	WELKOM Pre-paid metering upgrade	27,32,3 3,34,35	Planning	To ensure that an effective and efficient service is rendered	R327,240	R327,240		
	10		Н	GHMAST LIGHTS AND STRI	EET LIGHTS			
	MATJHABENG Upgrading lighting Othello Road	32	Planning	To ensure an effective service and adhere to road ordinances as well SANS regulations	R87,684	R87,684		
	MATJHABENG Maintenance of Street Lights		O&M	To ensure an effective service and adhere to road ordinances as well SANS regulations	R5 000 000	R5 000 000		
	MATJHABENG Maintenance of High Mast Lights		O&M	To ensure an effective service and adhere to road ordinances as well SANS regulations	R8 000 000	R8 000 000		
				ELECTRICAL WORKSH	IOP			
	MATJHABENG Testing and repair all Electrical Installation that is property of the Matjhabeng Municipality in terms to the SANS10142-1 regulations		Planning	To ensure that electrical installation of Council buildings adhere to the SANS 10142 regulations	R1,227,589	R526,109	R350,739	R350,739
	HENNENMAN Provision and installation of security systems	3	Planning	To safeguard Council from theft and vandalism of property	R 87,684	R 87,684		

ITEM NO.	PROJECT NAME	WARD NO.	CURRENT STATUS	COMMENT/ NOTES	PROJECT VALUE	BUDGET 2022/23	BUDGET 2023/24	BUDGET 2024/25
	at electrical Substations							
	VENTERSBURG Provision and installation of security systems at electrical Substations	1	Planning	To safeguard Council from theft and vandalism of property	R78,916	R78,916		
	ALLANRIDGE Provision and installation of security systems at electrical Substations	36	Planning	To safeguard Council from theft and vandalism of property	R 87,684	R 87,684		
	VIRGINIA Provision and installation of security systems at electrical Substations	4,8,9	Planning	To safeguard Council from theft and vandalism of property	R178,877	R140,295	R38,581	
	ODENDAALSRUS Provision and installation of security systems at electrical Substations	35,36	Planning	To safeguard Council from theft and vandalism of property	R185,751	R 117,848	R67,903	
	WELKOM Substation security and remote-control system	27,32,3 3,34,35	Planning	To safeguard Council from theft and vandalism of property	R15,081,804	R5,027,268	R 5,027,268	R 5,027,268
	HENNENMAN	3	Planning	Ensure sustainable	R 438,424	R87,684	R350,739	

ITEM NO.	PROJECT NAME	WARD NO.	CURRENT STATUS	COMMENT/ NOTES	PROJECT VALUE	BUDGET 2022/23	BUDGET 2023/24	BUDGET 2024/25
	Upgrading of substation buildings			infrastructure				
	VIRGINIA Upgrading of substation buildings	4,8,9	Planning	Ensure sustainable infrastructure	R1,315,274	R 263,054	R526,109	R526,109
	ODENDAALSRUS Upgrading Main substation	36	Planning	Ensure sustainable infrastructure	R1,175,369	R1,175,369		
	ALLANRIDGE Upgrading Main substation	36	Planning	Ensure sustainable infrastructure	R 1,9752,043	R 1,9752,043		
	ALLANRIDGE Emergency work to be done on all substation in Allanridge	36	Planning	Ensure sustainable infrastructure	R 350,739	R 350,739	0	0
	WELKOM Revamp main-sub structures	32	Planning	Ensure sustainable infrastructure	R 263,054	R 131,527	R 131,527	
	Expansion of Police Stations	11	Not registered	Ensure Safety and security				
	Build New Police Stations	All	Not registered	Allanridge, Sunrise Ventersburg and Hani Park Area, Kutlwanong				

4.6 Mining Houses Projects

Mining Houses Programmes

The purpose of the Mineral and Petroleum Resources Development Act, 2002, Act No 28 of 2002, is amongst others to transform the mining and production industries. In order toensure effective transformation in this regard, the Act requires the submission of the Social and Labour Plan as a pre-requisite for the granting of mining or production rights. The Social and Labour Plan is a concerted effort to address the promotion of economic growth and the development of minerals and petroleum, thereby enhancing the platform for the creation of jobs, which will result in strengthening the social and economic welfare of all South Africans.

According to Sections 23, 24 and 25 of the Act, mining companies must submit a Social and Labour Plan when applying for mining rights, and the local economic development (LED) of the SLP must be aligned with the local and district municipality Integrated Development Plan (IDP). The alignment between the Social Labour Plan and Integrated Development Plan's local economic development initiatives provides a platform for investment opportunity, economic growth, poverty reduction and infrastructure development The Social and Labour Plan requires all mining companies to develop the Human Resource Development Plan, a Mine Community Development Plan, Housing and Living Conditions Plan, Employment Equity Plan the implementation of processes to manage downscaling and retrenchments and financial provisions for the implementation of the social and labour plan.

The above programmes are aimed at promoting employment and advancement of the social and economic welfare of all South Africans whilst ensuring economic growth and socio-economic development. The management of downscaling and/or closure is aimed at minimizing the impact of commodity cyclical volatility, economic turbulence, and physical depletion of the mineral or production resources on individuals, regions or local economies. This chapter in the IDP is meant specifically to respond to this requirement of the above-mentioned legislation in making sure that all player in the Mining and Quarry Extraction Industry are compliant and their Social and Labour Plans, in particular Community Development Project are geared toward Local Economic Development. This plan is five (5) year renewable based on the negotiations with a mining house, the municipality, and the Department of Mineral Resources. Other small mining and quarrying operations Social Labour Plans projects will be included in the Integrated Development Plan is reviewed annually

Integrated Development Reference Number	Company Name	Area of Operation	Project Name	Type of Project	Budget			
1	OMV Crushers Virginia (Pty) Ltd 10032 MR	Virginia and Welkom (Bronville)	Community bursaries (Local Economic Development)	Educational	200 000			
2	Seboho Trading (PTY) LTD	The remainder of the farm Petrus Hennenman 596 in the magisterial district of Hennenman in the free state	Identification of Project in process	TBC	250 000			
3	Fiona Mining Enterprise	The farms Ventersburg Dorpsgronden 354, Hmaburg 473, Wonder Heuvel 250, Pietersrust 91, and Groenpunt 96, in the administrative district of Ventersburg, Free State Province	Identification of projects in process	TBC	150 000			
4	Sibanye Gold	New SLP cycle to be developed for the 2022 to 2023						
5	TETRA 4. Virginia Gas Project	Meloding/Virginia	Renovation of the Meloding community hall including refurbishment of the community gym	Led/Community Development	R592 321,58			
			The development of sports facilities at Tikwe Primary School	Led/Educational	R1 168, 391.58			
			Infrastructure development at Adamson's Vlei Community School	Led/Educational	R 123, 397.39			
			The development od sports facilities/fields at Reatlehile Secondary school	Led/Educational	R1, 013, 705			
6	Harmony Mine	New SLP Cycle to be developed for the 2022	to 2023					
9	Taung Gold	New SLP Cycle to be developed for the 2022	New SLP Cycle to be developed for the 2022 to 2023					
10	Samada Diamond Mine	New SLP cycle to be developed for the 2022	New SLP cycle to be developed for the 2022 to 2023					

Other small mining and quarrying operations' SLP projects will be included in the IDP as and when they make applications to Department of Mineral Resources and when IDP is reviewed annually

4.7 Lejweleputswa District Municipality Projects

REF	IDP Strategic Objective	Strategies	Project Name	Location
LDM1	To provide students from outside the Matjhabeng area with accommodation to enable them to further their studies at institutions of higher learning	Engage Matjhabeng local Municipality and partner with the private sector	Student Accommodation PPP/Student Residence at CUT	Welkom
LDM2	Build International Convention Centre in Matjhabeng to enable the district to host international events and attract tourists	Use donated land in Matjhabeng local municipality	Convention Centre & Hotel (ICC)	Welkom
LDM3	Establish a Techno-Park in Welkom to attract Investors	By constructing and setting up Techno-Park	Welkom Techno-Park	Welkom
LDM4	Refurbishment of the airport to approved ACSA standards	Rework the tarmac, upgrade the tower, put lights, and fence the perimeter	Welkom Airport and Aviation School	Welkom
LDM5	Create an Industrial Park in Thabong	Turn the informal manufacturing site into a formal industrial park	Thabong Industrial Park	Thabong
LDM6	WWTW & pump stations to be fitted with solar panels	Get a buy-in from all local municipalities to install solar panels to save electricity	Solar PV to Power WWTW & Pump station	All Locals
LDM7	Install solar panels at all municipal buildings	Save local municipalities electricity	Rooftops and Car pots PV System	All Locals
LDM8	To generate energy from the decomposition of organic material	Decompose solid waste from wastewater treatment plants at LMs to generate electricity	Biogas to Energy from WWTP	All Locals
LDM9	Remove harmful bacteria from water from sewer plants	Set up recycling plants at all local municipalities	Wastewater Recycling	All
LDM10	To attract tourists in the region	Upgrade Phakisa Freeway to international standards to enable it to attract international competitions	Phakisa Freeway	Odendaalsrus
LDM11	Promote Arts, science and culture	Partner with Private sector to create film industry in	Film Studio	Welkom
		Matjhabeng local municipality	Willem Pretorius	Ventersburg
			Farmer Production Support Unit	Odendaalsrus
LDM12	Ensure effective management of waste recycle	Introduce buy back centres at the regional landfill site	Waste Management and Recycling	Welkom
LDM13	To develop mixed housing	Provide mixed housing in 5 local municipalities to address housing backlog in our district	Mixed Housing Development	All

5. Section E-Spatial Development Framework

5.1 Matjhabeng In Spatial Context

The Matjhabeng Local Municipality is located within the LejweleputswaDistrict Municipality within the Free State Province.

There are currently 36 wards within the Matjhabeng Local Municipality and the main towns have beenidentified as:

- Welkom / Thabong / Riebeeckstad
- Virginia
- Ventersburg
- Odendaalsrus
- Allanridge / Nyakalong
- Henneman / Phomolong / Whites

5.2 Policy Alignment

A Policy Alignment was completed at a National, Provincial, District and Local scale. This was completed to ensure alignment with all levels of planning and for the Municipal SDF to aim to achieve reality to the developmental proposals at a District, Provincial National scale.

5.3 Situation Analysis

The Situation Analysis provided as assessment of the current situation of the Matjhabeng Local Municipality in terms of the Socio Economic, Built Environment and Biophysical.

5.3.1 Socio Economic

Matjhabeng Local Municipality has the largest population within the Lejweleputswa District Municipality, constituting 64,8 % of the district'soverall population, with 429 113 people as per the 2016 Community Survey.

If we consider an annual growth rate of 1. 58%, the projected population by 2050 is expected to be 856 217. This population needs to be catered for in terms of employment opportunities, schools, and social infrastructure. The municipality needs to consider this increasing population.

The Social Facilities Assessment located the facilities spatially and identified the areas where social facilities are lacking.

Based on the youthful population of the municipality, it can be seen that the majority of school going children are those in primary school. There should be attention given to the schooling programmes, especially the encouragement of learners to further studies post matric.

Matjhabeng Local Municipality economy is relatively diversified with three key production sectors, mining (37,9%), government (15,9%) and trade (14,7%). These sectors also support output in other industries including construction (2,4%), manufacturing (8%) and transportation (6,2%). Notably, despite the rural nature of the region the agriculture sector accounts for only 1,1% of output. The Matjhabeng Local Municipality has a labour force consists of an official unemployment rate of 34%.

The key economic sectors of focus are:

- Plastics and pharmaceuticals, automobile products, components, medium/heavy commercial vehicles;
- Clothing, textiles, foot ware and leather; agro-processing; metalsfabrication capital and rail transport equipment;
- Forestry, timber, paper, pulp and furniture; business processingservices; creative industries in crafts, music and film;
- Green and energy saving industries; boat building; nuclear; electro-technical/ICT services;
- Aerospace and defense;
- Upstream oil and gas services and equipment as well asdownstream mineral beneficiation.

The Matjhabeng Local Municipality identified 4 (four) tourism areas which have the potential to be developed and marketed in order to promote economic growth. These tourist areas are:

- Events Tourism;
- Mining Tourism;
- · Agri-Tourism; and
- Eco-Tourism.

5.3.2 Built Environment

The households on the waiting list in 2020 is 40 637.

The Matjhabeng Local Municipality has a total of 103 189 proclaimed stand for incorporating all land uses. The bulk of the proclaimed stand is for residential, which is 96 297. Thistranslates to 93% of proclaimed stands assigned to residential and 7% percent to the other land uses. Most of the proclaimed residential stands arein Thabong (28 983), Kutlwanong (11 974) and Meloding (10 525).

Matjhabeng Local Municipality consist of the following types of roads: gravel and surfaced (tar and paved roads). The municipality has a total length of 156.13km inclusive of provincial, private and municipal road, of which 51km is gravel and 105.13 km is unsurfaced. Mostly on the MLM roads are surfaced and in townships roads are gravel but gradually township roads are now being given attention upgrading from gravel to surfaced road using internal and external resources (i.e. MIG and Public Works funds).

The state of settlements, including buildings within the main urban centres are in a state of despair and in need of refurbishment. The CBD area of Welkom is in a state of decay although the buildings are only a single story, this has direct impacts on the amount of investment that is directed towardsthe CBD area by potential developers and buyers. Certain businesses may not associate with the CBD, rather, opting to lease for business space withinshopping malls.

5.3.3 Bio-Physical

The majority of the Matjhabeng Local Municipality is rural of nature where the agricultural sector contributes 4% to the local economy. Activities causing degradation is the greatest threat to grasslands. Degradation is most likely due to overgrazing and inappropriate burning regimes. Rivers, catchments and wetlands are important in the functioning of the ecosystem as they provide water sources and cleanse the naturalenvironment. This section further highlights the importance of these systems and their functioning within the municipality. Climate change could have a profound effect on the area and suitablemitigation measures need to be in place. A decision to approve land use change should be guided by the objective of the BLMC for that particular land. Proposed developments which fall within the identified Critical Biodiversity Areas (CBAs) will have to have an Environmental Impact Assessment (EIA) completed.

5.4 Key Issues

The Key Issues that have been identified for the MLM are as follows:

- Poorly maintained roads
- Declining mining sector
- Lack of bulk infrastructure
- High unemployment rate
- Housing backlog
- Lack of promotion of tourism
- Lack of institutional capacity
- Lack of skills development

5.5 Spatial Development Strategy

The vision for the Matjhabeng Local Municipality has been identified as:

"A thriving municipality, harnessing the opportunities in both the agricultural and tourism sector to sustain its residents and develop its town."

In terms of Spatial Planning and Land Use Management, "The overall aim of the principles and norms is to achieve planning outcomes that:

- Restructure spatially inefficient settlements;
- Channel resources to areas of greatest need and development potential, thereby redressing the inequitable historical treatment of marginalized areas;
- Consider the fiscal, institutional and administrative capacities of role players, the needs of communities and the environment;
- Stimulate economic development opportunities in rural and urban areas; and
- Support an equitable protection of rights to and in land.

A total of six SPCs have been provided for land use classification at this level. The SPCs category A and B refer to the natural landscape, while categories C, D, E and F refer to the human – made environment. In addition, a number of sub-categories have been included for the purpose of refining the designation process at municipal level. (Department of Rural Development & Land Reform, 2011).

Settlement Name	Hierarchy of node
Welkom	Primary Node
Virginia	Secondary Node
Odendaalsrus	Tertiary Node
Allanridge	Tertiary Node
Hennenman	Tertiary Node
Ventersburg	Tertiary Node

In order to address spatial issues and restructure development in the municipality spatial restructuring tools are required. These tools should be used in a practical manner to ensure sustainable high-quality settlements.

The key objective of the structuring elements is as follows:

- Contain urban sprawl
- Promote urban and social integration
- Promote higher densities
- Create quality urban environments
- Promote pedestrian friendly environments and movement patterns.
- Create a sense a place
- Enhancement of investment opportunities
- Simplifying decisions-making regarding development applications.

Corridor name	Hierarchy of Corridor
N1	Primary Corridor
N5	Primary Corridor
R34	Secondary Corridor
R30	Secondary Corridor
R70	Secondary Corridor
R73	Secondary Corridor
Internal town routes	Tertiary Corridors / Linkage routes

Internationally, a sustainable approach to growth management aptly called "smart growth" is seen as the most efficient way of developing urban areas. Smart Growth is a collection of urban development strategies aimed at reducing sprawl and promoting growth that is balanced and fiscally, environmentally, and socially responsible. Smart Growth tries to promote growth and development in areas with optimal opportunity and offers an antidote to the sprawl that has resulted from unlimited low-density development further and further away from the urban centres. Rather than simply restricting development, smart growth is focused on how and wherenew development should be accommodated.

5.6 Spatial Development Framework

5.6.1 Bio Physical Framework

The urban concentrations of Matjhabeng Local Municipality are characterized by a number of river systems in close proximity to the respective towns. These systems need to be protected from pollution and encroachment by formal developments.

The main agricultural products MLM are the following:

- Crops: Wheat, maize, sorghum, groundnuts, soy
- Livestock: cattle, sheep
- Vegetables
- Horticulture
- Agri-tourism
- Agricultural equipment, Agric-professional services

Agricultural processing (including meat, wheat, vegetables, etc)The Value Chain for the Agricultural Sector is as follows:

- The primary activities are performed by farmers,
- transform produce into raw commodities.
- Thereafter, commodities are sold to agro-processors for transformation into consumer goods.
- Then sold to retailers, or exported, to be sold at consumer markets.

Agricultural Sector Developmental Opportunities are as follows:

- Resource amalgamation (voluntary cooperation of farmers, public departments and private industry stakeholders) to combine all available resources to develop sustainable industries
- Re-introduction of Emerging Farmer Training and Production Farm through the SLP/IDP Relationship with a mining group and in collaboration with Gold-fields TVET College and CUT, Mentorship Programmes
- Agro processing potential projects include Hachery, Chicken Abatttoirs and Aquaculture Farms
- Sand-Vet Irrigation Scheme as mass production area for alternative agri-products for export as well as National markets and with emphasis on emerging farmer projects

5.6.2 Built Environment Framework

In relation to Matjhabeng, there have been a few proposed roads. the following roads to be prioritized for Implementation.

- R34: With regard to the R34, the following linkages are proposed:
- The connectivity of the R34 Road through Welkom is not continuous. It is proposed that the R34 Road by way of the P4/1 and Koppie Alleen road be extended southwards to link with the R30 road from Bothaville towards Theunissan. The detail aligned need to be established. This extension will also provide a convenient alternative to the N1 national Road. Economic activities which focus a throughtraffic will also benefit.
- The linkage of the R34, south of Kutlwanong towards the R30 shouldalso be implemented. This road could become a mobility corridor.
- Flamingopark/Rheederpark linkage road to the R70: With the proposed Phakisa Development., the northward linkage (Constantiaroad extension) to the R70 and the eastward extension (Brebner Road) towards the R70 and R34 will promote the development of thesub-region.
- Based on the concept plan and Vision for Matjhabeng LM, the overall development proposals for Matjhabeng LM is the growth and development of the municipality which was previously reliant on the Mining Sector, to now prioritise and focus its energy on the other growing sectors of manufacturing, retail, tourism and agriculture.
- In order to serve the residential needs of the residents of the LM, further housing provision is needed in all towns of the MLM serving a variety of housing typologies for all income groupings.

Live, work, play communities spur economic growth, social interactions, andquality of life. Connected communities also reduce the need for private vehicles, increasingthe viability of public transport, walking, and bicycling as well as more sharedcommunity spaces like plazas, parks, and sidewalks all of which foster interaction. Public transit-friendly neighborhoods benefit local economies. Less time commuting and more walking increases support of local businesses.

It is also proposed that Densification be promoted by:

- Allowing the development of smaller residential erven. This includes the subdivision of larger erven to smaller sizes such that they would be in keeping with the surrounding densities
- Encouraging higher densities in 'low cost' housing developments.
- Encouraging development of flats and townhouses (cluster housing) and Social Housing in areas of high accessibility.
- Discouraging subdivision of agricultural land (outside of the Urban Edge) by setting a minimum subdivision size of 10ha.
- In order to promote growth in the manufacturing and agro- processing sectors, if essential for the development proposals of thetowns of MLM to allocate potential industrial sites where suchactivities could take place. These should be located away from residential activity but also have easy access to the transportation routes.

5.6.3 Socio Economic Framework

The main economic sectors within the Matjhabeng Local Municipality are as follows:

- Manufacturing
- Tourism
- Agriculture
- Gold Jewellery (training or secondary economy)
- Transportation (logistics) the centrality of Matjhabeng LM withinthe landscape of SA
- Retail

Manufacturing Developmental Opportunities include:

- Align Agroprocessing with Agri Parks
- Develop the Agroprocessing Industry
- Introduce a Science Park to the Welkom CUT Campus
- Development of an Special Economic Zone (SEZ)
- Develop Recycling Plants
- Develop Clothing and textile Factories
- Introduce New Biofuel Developments

81.7% of Matjhabeng economic output is generated from Trading sector of which 10% of this is from informal sector trading (Matjhabeng Informal Trade Policy).

Spatial development will focus on the gradual development of aesthetically inferior and poorly serviced demarcated informal trading spaces. Spatial planning requirements for the accommodation of informal trading shallapply to private property developers as well, especially if the new development displaces a present market, or has potential to attract the interest of informal traders in the long run.

Matjhabeng aims to retain, grow existing industries and support the development of new industries through maximizing knowledge, capacity and apportunities. Matjhabeng Municipality should have a business support policy and a dedicated small business development and promotion programme.

Matjhabeng should also actively and indirectly aid locally based or relocatingand establishing SME firms take advantage of international business opportunities by its support through MIC and LDA through the DTi's ExporterDevelopment Programme and Matjhabeng Community Cooperative sector support body initiatives. In addition, there is a need to raise awareness about business and entrepreneurship and facilitate greater links between educational and entrepreneurship activities.

Further economic proposals are outlined as follows:

- A strategy for the development of the informal business sector as well as the management thereof (regulations for informal trading, administration procedures, development of facilities) be prioritized
- a CBD redevelopment and re-vitalization strategy and implementation plan be developed for approval by Council
- Necessary communication structures be established between the Municipality and the private sector in order to assist problem identification, the development of strategies and implementation plans
- High potential commercial land be alienated on a continuous basis via the MFMA process of competitive bidding in support of the highpotential growth sectors, but that strong emphasis be placed on the financial feasibility of such project in the evaluation of development proposals
- In order to facilitate an enjoyable experience by tourists, it is critical that efforts are made to improve the quality of service that tourists will receive attourist attractions and products within MLM.
- In order for this growth to occur, it is essential that there are strong partnerships between the public and private sectors. Tourism investment by both these sectors should be coordinated and targeted so that returns on investment are maximized.

5.7 Land Use Management Guidelines

The Matjhabeng Local Municipality has an approved Land Use Management Scheme that guides landuse and zoning. All land use proposals within the Matjhabeng Local Municipality are subjected to compliance of the Land use Scheme applicable to municipality.

5.8 Implementation Plan

An implementation plan is a management tool designed to illustrate the critical steps in developing the various sectors within a Municipality. It is a guide that helps the municipality be proactive in developing and identifying any challenges along the way. It also allows any person to fully understand the goals of the municipality. The aim of the Implementation Plan is to assist the municipality achieve their development goals by identifying staged development processes, supporting institutional arrangements as well as defining clear and implementable projects.

The municipality is currently reviewing its Spatial Development Framework and should be able to conclude the process bythe final approval of the Integrated Development Plan. The draft will be an annexure to this document once adopted by council.

6. Section F-Financial Strategy

6.1 Introduction

This chapter reflects the three-year financial plan for Matjhabeng Local Municipality as per the requirements of section 26(h) of the Municipal Systems Act 32 of 2000 read with Regulation 2(3) of the Local Government: Planning and Performance Regulations, 2001.

The Financial Plan will reflect the budget projection for the MTREF, financial resources available for capital project developments and operational expenditure, a financial strategy that defines sound financial management and expenditure control, as well as ways and means of increasing revenues and external funding for the municipality and its development priorities and objectives. The aforementioned plan and strategies will contribute and ensure the achievement of financial viability.

6.2. Medium-Term Revenue and Expenditure Framework (Mtref)

The budget is prepared and compiled within the MTREF. MTREF sets out the economic context and assumptions that inform the compilation of the budget for the next three years. However, it is reviewed annually to ensure that each year's budget is affordable and sustainable over at least the medium term.

The National Treasury Circulars states that municipal revenues and cash flows are expected to remain under pressure in 2022/23 (MTREF) and so municipalities must adopt a conservative approach when projecting their expected revenues and cash receipts. During the tariff setting process we carefully considered affordability of tariff increases especially as itrelates to domestic consumers while considering the level of services versus the associated cost, we aimed at balancing the affordability to poorer households and other customers.

The main challenges experienced during the compilation of the MTREF can be summarized as follows:

- The ongoing difficulties in the national and local economy;
- Aging and poorly maintained water, roads and electricity infrastructure;
- The need to reprioritize projects and expenditure within the existing resource envelope given the cash flow realities and declining cash position of the municipality;
- The increased cost of bulk water and electricity (due to tariff increases from Sedibeng Water and Eskom), which is placing upward pressure on service tariffs to residents. Continuous high tariff increases are not sustainable as there will be point where services will no-longer be affordable;
- Wage increases for municipal staff that continue to exceed consumer inflation, as well as the need to fill critical vacancies;
- Affordability of capital projects from own funding.
- Availability of affordable capital/borrowing.

6.3 Budget Assumptions

The following assumptions and parameters were considered in setting out the MTREF:

- Consumer Price Index (CPIX) of approximately 4%
- The CPIX inflation is forecasted to be within the upper limit of the 3 to 6 per cent target band. (Source: Reserve Bank and National Treasury, MFMA Circular 112)
- Increase in Sedibeng Water tariffs by 6.5%
- Electricity tariff draft tariff increase of 6%
- Eskom Tariff increase of 9.61%.
- Salary increases of approximately 6%
- National Treasury MFMA Budget Circular No. 112 and 113 (Guideline from NT)

These levels are within the South African Reserve bank inflation target range of 3% - 6%. The municipality should justify all increases in excess of the upper boundary of the South African Reserve Bank's inflation target.

6.4 Operating Revenue Framework

For the municipality to achieve the set targets in terms of service delivery it needs to generate sufficient revenue. The financial state of affairs of the municipality necessitates difficult decisions to be made in terms of tariff increases, cost containment measures and balancing expenditure against planned realistic revenues. Efficient and effective revenue management is thus crucial.

The municipality's revenue strategy is built around the following key components:

- National Treasury's guidelines and macroeconomic policy;
- Growth and continued economic development;
- Electricity tariff increases as approved by the National Electricity Regulator of South Africa (NERSA);
- Achievement of full cost recovery of specific user charges especially in relation to trading services;
- Determining the tariff escalation rate by establishing/calculating the revenue requirement of each service;
- The municipality's Property Rates Policy approved in terms of the Municipal Property Rates Act, 2004 (Act 6 of 2004) (MPRA);
- Increase ability to extend new services and recover costs;
- The municipality's Indigent Policy and rendering of free basic services; and
- Tariff policies of Matjhabeng Local Municipality.

The following table is a summary of the 2022/23 MTREF (classified by main revenue source):

Description	2018/19	2 019 /20	20 20/21		Current Yo	ar 2021/22		1	ledium Term R	
									nditure Frame	
R thousand	A udited O utoom e	Audited Outcome	Audited Outcome	Original Budget	Adjusted Budget	Full Year Forecast	Pre-audit outcome	Budget Year 2022/28	+1 2028/24	+2 20 24/26
Revenue By Source										
Properly rates	376 085 166	401 981 704	424 353 31 6	423 255 274	423 255 274	423 255 274	268 868 545	440 185 484	455 595 519	494 592 41
Service charges - electricity revenue	571 939 711	645 780 710	654 193 122	890 362 742	890 362 742	890 352 742	474 178 914	943 784 506	1 000 411 576	1 0 50 4 35 27
Service charges - water revenue	327 134 979	404 897 934	412 665 563	403 577 748	403 577 748	403 577 748	287 959 117	450 993 059	495 092 375	525 857 91
Service charges - sanitation revenue	141 624 520	149 646 509	164 794 341	175 322 933	175 3 22 9 33	175 322 933	134 031 568	189 348 767	200 709 694	212 752 27
Service charges - refuse revenue	85 55 5 79 9	90 350 895	100 109 200	117 249 482	117 249 482	117 249 482	82 549 299	125 529 441	134 227 208	142 280 83
Rental of facilities and equipment	15 366 401	13 748 446	17 1 03 24 9	25 082 797	25 082 797	25 082 797	13 195 836	26 587 765	28 183 031	29 874 01
In iteres ties med in exitem all inviestmen is	1 118 760	2 105 915	814 805	4 334 438	4 3 34 4 38	4 33 4 438	383 450	4 59 4 50 4	4 870 174	5 1 62 38
In teres ties med in outsiten din olidebitins	204 821 915	229 141 420	210 548 083	229 017 753	229 017 753	229 017 753	162 345 838	242 758 818	257 324 347	272 7 63 80
Divi dend a received	20 40 0	21 445	22 84 8	24 182	24 182	24 182	29 1 92	25 633	27 171	28 80
Fines, pendites and toriets	8 877 833		5 639 146	25 172 698		25 172 698	1 447 869	25 583 050		29 981 08
Licences and permits	129 382		193 583	0		0	73 244	205 198		230 58
Agency services				·		•				
Transfers and subsidies	462 252 000	502 011 557	632 601 000	587 850 000	467 559 000	467 550 000	327 200 625	636.814.000	677 569 000	727 085 00
Oterrevenue	8 91 8 00 5	4 000 505	24 0 93 90 5		606 257 805		7 653 302	480 808 284	573 044 761	607 427 45
Gens	47 545 780		50 315 304	60 000 000		60 000 000		63 600 000		20 000 00
Total Revenue (excluding capital transfers and contributions)		2 498 014 191	2 889 447 484	8 627 818 862		8 427 218 862		8 8 8 2 8 1 8 6 0 9		4 128 478 82
Expe nature By Type Employee related costs		699 826 895	833 733 638				552 725 1 38		994 966 620	
Remuneration of councillors	31 77 0 59 9		28 671 496	38 104 520		38 104 520	12 523 254	40 39 0 79 4		45 3 83 09
Deb t imp airm ent	554 662 155		814 215 542	529 097 528		343 097 528	4 181 330	460 743 476		
Depreciation & assist impairment		253 022 920	233 600 60 6			123 001 502	0	131 153 243		158 5 63 78
Finance charges	281 765 183		108 812 105	204 411 837		139 761 837	1 118 548	134 172 259		199 737 42
Bulk purches es - electricity	450 358 536	528 574 945	544 880 225	51 6 350 463		322 352 144	-16 068 1 68	565 971 742		635 925 85
hvenbry consumed	0	0	0	742 282 272	742 282 272	742 282 272	0	785 81 9 20 8	834 028 361	884 070 05
Contacted services	425 584 397	415 820 503	533 701 677	129 170 646	305 971 711	306 971 711	227 899 605	211 540 513	133 056 363	140 832 70
Trenisters and subsidies	0	1 478 207	1 527 801	780 900	984 450	984 450	968 406	827 754	877 419	930.06
O the rexpenditure	197 992 880	283 532 219	310 305 711	282 757 943	441 845 807	441 845 807	314 444 545	301 854 171	319 976 033	339 174 58
Losse	0	0	0	0	0	0	0	0	0	
Total Bx penditure	8 1 / 8 84 8 88 6	8 178 474 467	8 409 449 902	8 49 9 848 807	3 434 5 44 5 57	8 484 644 667	1 067 862 8 66	8 6 72 180 908	2 267 667 022	4 0 89 4 46 82
Bur plus /(Defioit)	-9 26 96 2 74 4	-880 480 278	-710 002 418	27 488 646	-7 827 816	-7 827 816	882 088 9 29	80 887 80 8	19 980 476	39 0 28 00
Dis trict)	151 382 785	109 084 140	157 742 041	158 059 000	158 0 69 0 00	158 059 000	88 179 000	166 81 0 00 0	173 933 000	184 101 00
Transfers and subsidies - capital (monetary allocators) (National / Provincial										
Departmental Agencies, Households, Non-profit institutions, Private Enterprises,	0	0	0	0	0	0	0	0	0	
Trensfers and subsidies - capital (in-kind - all)	0	0	0	0	0	0	0	0	0	
Bur plus /(De fioit) after capital transfers & contributions	-774 689 969	-671 878 187	-662 280 878	18 6 687 646	160 741 186	16 0 741 186	760 212 929	227 497 90 8	198 888 476	2 28 1 29 00
Texetion										
Burplus /(Defioit) after tax ation	-774 689 969	-671 878 187	-662 280 878	186 687 646	160 741 186	16 0 741 186	760 212 929	227 497 90 8	198 888 476	228 129 00
Attributable to minorities										
Sur plus /(Defioit) attributable to municipality	-774 689 969	-671 878 187	-662 280 878	18 6 687 646	160 741 186	16 0 741 186	760 212 929	227 497 60 6	198 888 476	228 129 00
Share of surplus/ (deficit) of essociate										
	l				:				:	l

Table 2 (Table A4 Budgeted Financial Performance – revenue and expenditure) reflects the operating revenue which excludes the capital transfers and contributions which is in line with the Municipal Budget and Reporting Regulations. The inclusion of these revenue sources will distort the calculation of the operating surplus/ (deficit).

The main sources of revenue are property rates, service charges and transfers recognized as operational.

6.4.1 Property Rates

The estimated revenue from Property Rates for the 2022/23 is R440 185 484, which represents a 4% increase from the 2021/22 financial year. Property Rates represent 12% of the estimated revenue budget. The estimated collection rate is set at 90%

6.4.2 Service charges

The service charges for the 2022/23 budget are R1 710 755 783, 47% of the revenue budget represents service charges. Service Charges consist of revenue derived from the sale of electricity, water, sanitation, and refuse. Electricity revenue increases with an overall average of 6% which is informed by the guidelines from National Treasury.

The estimated revenue form electricity is R943 784 506, 25% of the revenue budget. The estimated revenue from Water is R450 993 069, 12% of the revenue budget. The estimated revenue from Sanitation and Refuse service charges are R 189 348 767 and R126 629 441, which represents 5% and 3% respectively.

6.4.3 Operational Transfers and Grant receipts

Transfers recognized as operational receipts is the second largest revenue source which is 18% of the revenue and amount to R636 814 000 for the 2022/23 financial year as per the draft Division of Revenue (DoRA) Bill 2022. The Equitable share allocation is a grant which supplement the municipality's own revenue for the provision of the necessary basic level of services to each poor household within their jurisdiction.

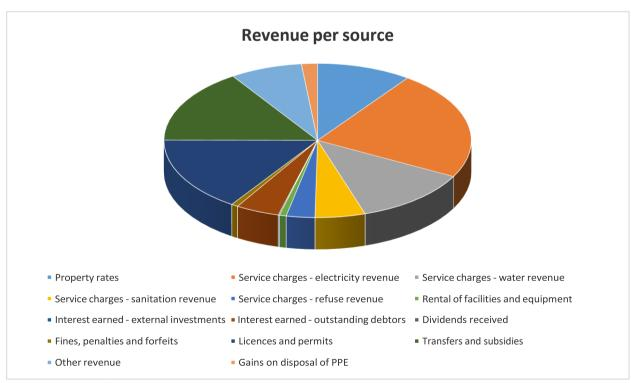
6.4.4 Other Revenue Sources

The total amount for other revenue sources is R781 462 242 and consist of:

Rental of facilities and equipment	R26 587 765	
Interest earned - external investments	R4 594 504	
Interest earned - outstanding debtors	R242 758 818	
Dividends received	R25 633	
Fines, penalties, and forfeits	R26 683 060	
Licenses and permits	R205 198	
Other revenue	R480 608 264	

6.4.5 Gains on disposal of PPE

The municipality intends to dispose of assets during the 2022/23 financial year and has already started with the process. The projected revenue from the disposal of assets is R63 600 000. This projected revenue will be utilized as a source of funding for capital projects.



6.5 Proposed Tariff Increases

Tariff setting is a pivotal and strategic part of the compilation of the budget. During the revision of the tariffs, the local economic conditions, input costs, the macro-economic forecasts as prescribed by MFMA circulars and the affordability of services were taken into account to ensure financial sustainability. The municipality also participated in a tariff setting workshop which was presented by the National and Provincial Treasury.

MFMA Circular No. 98 bears reference. The setting of cost-reflective tariffs is a requirement of Section 74(2) of the Municipal Systems Act which means to ensure that the municipalities set tariffs that enable them to recover the full cost of rendering the service.

A credible expenditure budget reflects the cost necessary to provide a service efficiently and effectively, namely:

- A budget adequate to deliver a service of the necessary quality o a sustainable basis; and
- A budget that deliver services at the lowest possible cost.

The table below provides information on the proposed tariff increases for the service charges. The average tariff increase for rates will be 6%. The estimated tariff increase for water will be 11.75% and electricity will be increased with an overall average 6%. The tariff increases for sewerage and refuse will be at 6% which is in line with the CPIX.

Tariff increases -	Revenue	2022/23
i ui iii iiici euses —	nevellue	2022/23

	,
Revenue category	Average tariff increases
Rates	6%
Water	11.75 %
Electricity	6%
Sewerage	6%
Refuse	6%

The general tariffs will be increased with 6%.

The municipality commenced with the implementation of the winter and summer tariffs for electricity in the 2014/15 financial year. A comprehensive tariff study was performed on the electricity tariff to ensure full cost recovery. The proposed overall average tariff increase for electricity will be at 6%. The municipality will continue implementing the winter, summer tariff as well as Inclining Block Tariffs (IBT) during the 2022/23 financial year as well as the outer years.

The municipality however still experience challenges in performing a fully cost reflective study on other tariffs. Therefore, in considering the drafting of the budget in the 2022/23 financial year our tariffs must be cost reflective notwithstanding the CPIX and regulations by National Treasury. This is in consideration of improving revenue collection of these facilities as well as the quality of services to be provided by the municipality. To this extent all departments of the municipality will be required to evaluate their tariffs so that they are cost reflective, and market related. The tariffs for service charges are not fully cost-reflective. The municipality will follow a phase in approach with the implementation of cost-reflective tariffs. To implement a fully cost-reflective tariff will become unaffordable to the consumers, taking into consideration the declining local economy and the Covid-19 pandemic.

6.6 Operating Expenditure Framework

The Municipality therefore has a great challenge of providing basic services to its population with limited resources.

FS184 Matjhabeng - Table A4 Budgeted Financial Performance (revenue and expenditure)

Description	2018/19	2019/20	2020/21	Current Year 2021/22				2022/23 Medium Term Revenue & Expenditure Framework		
R thousand	Audited	Audited	Audited	Original	Adjusted	Full Year	Pre-audit	Budget Year	Budget Year	Budget Year
	Outcome	Outcome	Outcome	Budget	Budget	Forecast	outcome	2022/23	+1 2023/24	+2 2024/25
Expenditure By Type										
Employ ee related costs	707 492 378	699 826 895	833 733 638	886 219 623	886 132 896	886 132 896	552 725 138	938 647 743	994 966 620	1 054 664 629
Remuneration of councillors	31 770 599	30 274 209	28 671 496	38 104 520	38 104 520	38 104 520	12 623 264	40 390 794	42 814 240	45 383 099
Debt impairment	554 662 155	684 012 154	814 216 642	529 097 528	343 097 528	343 097 528	4 181 330	460 743 476	594 493 983	630 163 621
Depreciation & asset impairment	528 737 269	253 022 920	233 600 606	170 672 575	123 001 502	123 001 502	0	131 153 243	159 022 438	158 563 784
Finance charges	281 765 183	281 932 415	108 812 105	204 411 837	139 761 837	139 761 837	1 118 648	134 172 259	188 431 529	199 737 421
Bulk purchases - electricity	450 358 536	528 574 945	544 880 225	516 350 463	322 362 144	322 362 144	-16 068 168	565 971 742	599 930 047	635 925 850
Inventory consumed	0	0	0	742 282 272	742 282 272	742 282 272	0	786 819 208	834 028 361	884 070 063
Contracted services	425 564 397	415 820 503	533 701 677	129 170 646	396 971 711	396 971 711	227 899 605	211 540 513	133 056 363	140 832 704
Transfers and subsidies	0	1 478 207	1 527 801	780 900	984 450	984 450	968 406	827 754	877 419	930 065
Other ex penditure	197 992 880	283 532 219	310 305 711	282 757 943	441 845 807	441 845 807	314 444 646	301 864 171	319 976 033	339 174 587
Losses	0	0	0	0	0	0	0	0	0	0
Total Expenditure	3 178 343 396	3 178 474 467	3 409 449 902	3 499 848 307	3 434 544 667	3 434 544 667	1 097 892 869	3 572 130 903	3 867 597 033	4 089 445 823

6.6.1 Employee Related Cost & Councillor Remuneration

The budgeted employee related cost is R938 647 743 which is 26% of the total expenditure budget. Councillor Remuneration is budgeted at R40 390 794.

6.6.2 Bulk Purchases

Budgeted amount for bulk purchases for electricity is R565 971 742 which is 16% of the total expenditure budget. Eskom is increasing the bulk municipal tariff with 9.61%. Please note that the matter NERSA and Eskom matter is still in court.

6.6.3 Water Inventory

As from 2021/22 financial year municipalities are advised to budget and account for bulk water purchases as inventory as per GRAP 12. Municipalities must budget for water as inventory in the 2021/22 MTREF, hence water will no longer form part of bulk purchases.

The budgeted amount for water inventory is R719 845 591 for the 2022/23 financial year and is 20% of the expenditure budget. The total inventory consumed budget amount is R786 819 208, 22% of the total expenditure budget.

Inventory Consumed										
Inventory Consumed - Water	-	-	-	679 100	679 100	679 100	-	719 846	763 036	808 819
Inventory Consumed - Other	-	-	-	63 183	63 183	63 183	-	66 974	70 992	75 252
Total Inventory Consumed & Other Material	-	-	-	742 282	742 282	742 282	-	786 819	834 028	884 070

6.6.4 Contracted Services

Contracted services consist out of outsourced services, consultants and professions, and contractors. Included in contractors is repair and maintenance. The total budget for contracted services is R211 540 513.

6.6.5 Other Expenditure

Other General Expenditure relate to operational costs of the municipality. The budgeted amount is R301 864 171.

6.6.6 Depreciation and Debt Impairment

The amount budgeted for debt impairment and depreciation amounts are R460 743 476 and R131 153 243 for the 2022/23 financial year.

6.6.7 Repairs and Maintenance

Repairs and Maintenance expenditure is budgeted for under inventory and contractors. The total budgeted amount is R305 857 273 which represents 27.9% as a percentage of expenditure and 7.9% as percentage of Property, Plant and Equipment.

Repairs and Maintenance 8										
Employee related costs										
Inventory Consumed (Project Maintenance)	31	30	53	2 065	85	85	65	166 787	10 695	11 336
Contracted Services	31 437	22 704	31 309	5 986	20 677	20 677	13 608	136 072	59 436	63 002
Other Expenditure	-	-	-	-	-	-	-	2 999	3 179	3 369
Total Repairs and Maintenance Expenditure 9	31 467	22 734	31 362	8 051	20 763	20 763	13 674	305 857	73 309	77 708

The Municipality therefore has a great challenge of providing basic services to its population with limited resources.

6.7 Capital Budget

The Capital Budget for the 2022/23 financial year is R166 809 00 and is entirely funded by grants. The sources of funds for the capital budget are as follow:

Municipal Infrastructure Grant R 136 629 000
Water Services Infrastructure Grant R 25 800 000
Integrated National Electrification Programme R 4 380 000

6.8 Financial Resources for Capital Projects and Operating Expenditure

Section 18 (1) of the Municipal Finance Management Act 56 of 2003 states that an annual budget may only be funded from realistically anticipated revenues to be collected; cash-backed accumulated funds from previous years' surpluses not committed for other purposes; borrowed funds, but only for the capital budget.

The capital projects are funded from grants. The main source of funding are grants such as the Municipal Infrastructure grant. The capital budget is funded by grants and own funding. The municipality's capital replacement reserve must reflect the accumulated provision of internally generated funds designated to replace aging assets.

The operating expenditure is funded form operating income which consist of assessment rates, trading services, grant income and other income e.g. rental income and fines

6.9 Financial Strategy

The revenue collection rate of the municipality for the past financial years varied between 55% and 60% which resulted in a negative cash flow position. The current ratio of the municipality is presently at 0.32:1, which indicates that the current assets of the municipality are insufficient to cover its current liabilities. A current ratio in the excess of 2:1 is considered healthy.

During the 2016/201 financial year the municipality received an unqualified audit opinion. The municipality developed an audit query action plan to address the issues raised in the audit report and to also ensure that the issues do not re-occur in the future. The following strategies have been employed to improve the financial management efficiency and the financial position of the municipality.

6.10 Budget Funding Plan

The principle objective of the BFP is to ensure financial viability and sustainability of the municipality, a funded budget and to subsequently ensure its ability to meet its obligations in terms of the SDBIP and IDP. Implementation of the Revenue Enhancement Strategy by increasing the revenue base of the municipality.

Revenue Enhancement Committee (REC)

Installation of new meters in unmetered areas and replacement of faulty meters.

Implementation and installation of Automated meter reading (AMR) meters.

Review of municipal by-laws

Review of budget related policies

Indigent Management

Implementation of the Supplementary Valuation Roll

Bulk Service management

Expenditure Management

6.11 Revenue Raising Strategy

In order for Matjhabeng Local Municipality to improve the quality of the services provided it will have to generate the required revenue. The municipality's anticipated revenue is based on a collection rate of 75%. The municipality aspires to improve their collection rate to 80% - 85%. A revenue strategy has been developed to ensure the improved collection rate is achieved.

The municipality's revenue strategy is built around the following key components:

- National Treasury's guidelines and macroeconomic policy;
- Growth in the municipality and continued economic development;
- Efficient revenue management, which aims to ensure a 80 85 per cent annual collection rate for property rates and other key service charges;
- Electricity tariff increases as approved by the National Electricity Regulator of South Africa (NERSA);
- Achievement of full cost recovery of specific user charges especially in relation to trading services;
- Determining the tariff escalation rate by establishing/calculating the revenue requirement of each service;
- The municipality's Property Rates Policy approved in terms of the Municipal Property Rates Act, 2004 (Act 6 of 2004) (MPRA);
- · Increase ability to extend new services and recover costs;
- · The municipality's Indigent Policy and rendering of free basic services; and
- · Tariff policies of the municipality.

6.12 Asset Management Strategy

An asset management strategy was identified to maintain the audit. The strategy will involve the identification and verification of all assets, capturing of all the assets onto an integrated asset management system, maintenance of the system and the production of an asset register which is GRAP compliant.

6.13 Financial Management Strategy

The following are more of the significant programmes identified to address the financial management strategy.

- Develop and implement budget as per legislative framework
- Review finance policies
- Review of finance structure
- Training and development of finance staff as well as the rest of the municipality
- Unqualified audit report
- Improve debt collection
- Data purification
- Accurate billing

7 Section G-Institutional Capacity and Performance Management System

7.1 Introduction

Performance Monitoring and evaluation (PM&E) provides decision makers with the ability to draw on causal linkages between the choice of policy priorities, resourcing, programmes, the services actually delivered and the ultimate impact on communities. PM&E provides answers to the "so what" question, thus addressing the accountability concerns of stakeholders and give unit or sectional managers information on progress toward achieving stated targets and goals. It also provides substantial evidence as the basis for any necessary corrections in policies, programmes, or projects. Its main aim is to helpimprove performance and achieve the desired results, by measuring and assessing performance to effectively manage the outcomes and associated outputs known as development results.

Section 19 (1) of the Municipal Structures Act states that a municipal council must strive within its capacity to achieve the objectives set out in Section 152 of the Constitution. Section 19 (2) of the sameAct stipulates that a municipal council must annually review its overall performance in achieving the objectives referred to in subsection 19(1). The Performance Management System (PMS) is one of themechanisms through which Matjhabeng Local Municipality aims to improve organisational and individual performance to enhance service delivery. The performance management framework for Matjhabeng Local Municipality comprises of two components, namely:

- Organisational Performance Management and
- Individual Performance Management for Section 57 employees

The Organisational PMS is a tool used to measure the performance of the municipality with regard to development priorities and objectives outlined in the IDP. Once the municipality starts to implement itsIDP, it is important to monitor that:

- the delivery is happening as planned in the SDBIP;
- the municipality is using its resources most efficiently;
- it is producing the quality of delivery envisaged;

The PMS Framework is currently being developed and the municipality's Monitoring and Evaluation Framework (*PMS will be part of the Framework*) will be produced to ensure that the following areas areaddressed through monitoring:

- Early warning reports are produced;
- Quarterly analysis reports are produced;
- Municipal Evaluations plan is developed;
- Evaluations are conducted;
- Projects verification is conducted;
- Excellence Awards are bestowed to the best performing Department/ section.

7.2 Legislative Framework for Performance Management

Legislation that governs performance management in local government includes Local Government: Municipal Systems Act, 2000 (Act 32 of 2000), Local Government: Municipal Planning and Performance Management Regulations, 2001, Local Government: Municipal Finance Management Act 53 of 2003 and Local Government: Municipal Performance Regulations for Municipal Managers and Managers Directly Accountable to Municipal Managers, 2006, Provincial Monitoring and Evaluation Framework 2009, National Evaluation Policy 2011.

7.2.1 Municipal Systems Act, 2000 (Act 32 of 2000)

Chapter 6 of the MSA requires all municipalities to promote a culture of performance through the following:

- Developing a performance management system;
- Setting targets, monitor and review performance based on indicators linked to the IDP;
- Publish an annual report on performance management for the Councilors, staff, the public andother spheres of government;
- Incorporate and report on a set of general indicators prescribed nationally by the Ministerresponsible for Local Government;
- Conduct an internal audit on performance before tabling the report;
 - Have the annual performance report audited by the Auditor-General;
- Involve the community in setting indicators and targets and reviewing municipal performance.

7.2.2 Municipal Planning and Performance Management Regulations, 2001(MPPMR)

The MPPMR, published by the then Department of Provincial and Local Government (DPLG), which requires a municipality to ensure that its PMS complies with the requirements of the MSA, demonstrate operation and management of the PMS; clarify financial year roles and responsibilities, as well as ensure alignment with employee performance management and the IDP processes.

7.2.3 Municipal Finance Management Act, 2003 (Act 56 of 2003)

The MFMA requires a municipality to develop a Service Delivery and Budget Implementation Plan (SDBIP) based on specific targets and performance indicators derived from the IDP, thus linking the IDP, the performance management system and the budget. Section 67 of the MSA regards the monitoring, measuring, and evaluating of performance of staff as a platform to develop human resources and to develop an efficient and effective culture. The MFMA further requires the Executive Mayor to ensure that the performance agreements of Section 57 employees comply with the requirements of the MSA to promote sound financial management and are linked to measurable performance objectives, approved with the budget and included in the Service Delivery and Budget Implementation Plan (SDBIP).

7.2.4 Local Government: Municipal Performance Regulations for Municipal Managers and Managers Directly Accountable to Municipal Managers, 2006

The then DPLG now Cooperative Governance and Traditional Affairs, in August 2006, promulgated Regulations for Section 57 Managers on how the performance of municipal managers, should preparereports, review, improve and reward performance. The regulations provide for the conclusion of performance agreements and personal development plans.

7.2.5 Implementation and Reporting on the Organisational PerformanceManagement System

Performance Management System (PMS) is a tool that reflects the level of the implementation of IDP and the role played by individual staff members in the process. It involves the translation of the IDP and sector plans, into the Service Delivery and Budget Implementation Plan (SDBIP). The SDBIP further translate the IDP into the municipal or corporate score cards with quarterly targets. The Municipal Manager is the custodian of the SDBIP Score Cards and agrees with the Executive Mayor, as representative of the Employer, on the delivery aspects of the scorecard.

7.2.6 Provincial Monitoring and Evaluation Framework

The Provincial M&E Framework is a guiding document to ensure that all public institutions in the province develop M&E Framework and establish M&E Units that will monitor the performance of the institution and produce early warning reports.

7.2.7 National Evaluation Policy Framework: November 2011

The Policy Framework seeks to:

- Foreground the importance of Evaluation;
- Provide for an institutionalized system across government linking to planning and budget;
- Provide common language and conceptual base for evaluation in government;
- Indicate clear roles and responsibilities related to evaluations;
- Improve the quality of evaluations;
- Ensure the utilization of evaluation findings to improve performance.

The purpose underlying is:

- Improving policy programme **performance**, providing feedback to managers;
- Improving accountability for where public spending is going and the difference it make;
- Improving decision-making, e.g., on what is working or not working;
- Increasing knowledge about what works and what does not with regards to a public policy, plan,programme, or project.

7.3 Role Players In The Management Of Performance Management

The roles players that manage the performance management system of the municipality include the following:

7.3.1 Internal Audit

The Internal Audit Services plays an internal performance auditing role, which includes monitoring the functioning of the PMS and compliance to legislative requirements. Its role is also to assist the municipality in validating the evidence provided by the Executive Directors in support of their performance achievements.

7.3.2 Performance Audit Committee

The committee monitors the quality and integrity of the Performance Management System, to ensure equity and consistency in the application of evaluating norms and standards. The committee further provides impartial recommendations on performance ratings to the Mayoral Committee, following the completion of objective appraisals.

7.3.3 Evaluation Panel

The Evaluation Panel evaluates the performance of Section 57 employees, including the Municipal Manager's performance, through approval of their final performance ratings.

7.3.4 Executive Mayor and Members of the Mayoral Committee

The Executive Mayor and the Members of the Mayoral Committee manage the development of the municipal PMS and oversee the performance of the Municipal Manager and the Executive Directors.

7.3.5 Council and Section 79 Committees

Section 79 Committees play an oversight role and consider reports from Council on the functioning of different portfolios and the impact on the overall objectives and performance of the municipality.

7.3.6 Community

The community plays a role in the PMS through the annual IDP consultation processes, which are managed by the Office of the Speaker, working in close collaboration with the IDP and PublicParticipation Unit.

7.4 REPORTS

The legislative framework requires that the municipality should develop reports at particular intervals that must be submitted to various institutions for validation and monitoring. The table below outlines a summary of the reports that should be developed in the municipality.

Report Type	Description			
Monthly reports	Section 71 of the MFMA requires that reports be prepared. A financial report isprepared based on municipal programmes and projects.			
Quarterly SDBIP reporting	The SDBIP is a key management, implementation, and monitoring tool, which providesoperational content to the end-of-year service delivery targets, set in the budget and IDP. It determines the performance agreements for the municipal Manager, Top Managers and other levels of staff, whose performance can then be monitored through Section 71 monthly reports and evaluated through the annual report process. The SDBIP information on revenue will be monitored and reported monthly by the Municipal Manager in terms of Section 71(1) (a) and (e). For example, if there is lowerthan anticipated revenue and an overall cash shortage in a particular month the municipality may have to revise its spending downwards to ensure that it does not borrow more than anticipated. More importantly, such information requires the municipality to take urgent remedial steps to ensure it improves on its revenue collection capacity if the municipality wants to maintain its levels of service delivery and expenditure. Section 1 of the MFMA states that the SDBIPs is a detailed plan approved by the Executive Mayor of a municipality in terms of service delivery and should make projections for each month revenue to be collected, by source, as well as the operational and capital expenditure, by vote. The service delivery targets, and performance indicators need to be reported on quarterly (MFMA, 2003).			
Mid-year budget andPerformance	Section 72 of the MFMA requires the Accounting Officer to prepare and submit a reporton the performance of the municipality during the first half of the financial year. The report must be submitted to the Executive			
report	Mayor, National Treasury as well as the relevant Provincial Treasury and COGTA. As with all other reports this is a crucial report for the Council to consider mid-year performance and what adjustments should be made, if necessary.			
Annual Performancereport (Section 46)	Section 46 of the MSA states that a municipality must prepare for each financial year, a performance report that reflects the following:			
	The performance of the municipality and each external service providedduring that financial year;			

- A comparison of the performances referred to in the above paragraph withtargets set for and performances in the previous financial year; and
- Measures to be taken to improve on the performance.

The performance report must be submitted at the end of the financial year and will bemade public as part of the annual report in terms of Chapter 12 of the MFMA.

The publication thereof will also afford the public an opportunity to judge the performance of the municipality against the targets set in the various planning instruments.

Annual report

Every municipality and every municipal entity under the municipality's control is required by Section 121 to prepare an annual report for each financial year, which mustinclude:

- the annual financial statements of the municipality or municipal entity as submitted to the Auditor-General for audit (and, if applicable, consolidatedannual financial statements);
- the Auditor-General's audit report on the financial statements;
- an assessment by the Accounting Officer of any arrears on municipal taxes and service charges;
- particulars of any corrective action taken or to be taken in response to issuesraised in the audit reports;
- any explanations that may be necessary to clarify financial year issues inconnection with the financial statements;
- any information as determined by the municipality, or, in the case of a municipal entity, the entity or its parent municipality;
- any recommendations of the municipality's audit committee, or, in the case of a municipal entity, the audit committee of the entity or of its parent municipality;
- an assessment by the Accounting Officer of the municipality's performance against the
 measurable performance objectives for revenue collection and foreach vote in the municipality's
 approved budget for the relevant financial year;
- an assessment by the Accounting Officer of the municipality's performance against any
 measurable performance objectives set in terms the service delivery agreement or other
 agreement between the entity and its parent municipality;
- the annual performance report prepared by a municipality;
- Any other information as may be prescribed.

Section 127 prescribes the submission and tabling of annual reports. This section alsogives provision for the following:

- The Accounting Officer of a municipal entity must, within six months after theend of a financial year, submit the entity's annual report for that financial year to the Municipal Manager of its parent municipality;
- 2. The Executive Mayor of a municipality must, within seven months after the end of a financial year, table in the municipal council the annual report of the municipality and of any municipal entity under the municipality's sole or shared control;
- 3. If the Executive Mayor, for whatever reason, is unable to table in the council the annual report of the municipality, or the annual report of any municipal entity under the municipality's sole or shared control, within seven months after the end ofthe financial year to which the report relates, the mayor must:
- a. submit to the Council a written explanation setting out the reasons for the delay, together with any components of the annual report that are ready;
- b. submit to the Council the outstanding annual report or the outstanding components of the annual report as soon as may be possible.

Oversight report

The Council of a municipality must consider the municipality's annual report (and that of any municipal entity under the municipality's control), and in terms of Section 129, within two months from the date of tabling of the annual report, must adopt an oversightreport containing the Council's comments, which must include a statement whether the Council:

- a) has approved the annual report with or without reservations;
- b) has rejected the annual report; or
- c) has referred the annual report back for revision of those components that canbe revised.

In terms of Section 132, the following documents must be submitted by the AccountingOfficer to the provincial legislature within seven days after the municipal council has adopted the relevant oversight report:

- a) the annual report (or any components thereof) of each municipality andeach municipal entity in the province; and
- b) all oversight reports adopted on those annual reports. It is important to note that the Oversight Committee working with these reports should be chaired by the opposition party.

7.5 CONCLUSION

The performance management system links both the organisational and individual performancemanagement to ensure that there is seamless integration with the performance of the municipality and performance of section 57 Managers.

8 Section H-Integration and Consolidation

8.1 Integrated Sector Involvement

One of the challenges identified during the assessment of the Integrated Development Plans was a lack of integration of various programmes in the Integrated Development Plan. This lack of integrating could be attributed to many factors-one of them is an inability to identify and demonstrate relationships among various sector plans. This is because in most instances sector plansare normally developed as a standalone plan independent from one another. This results to fragmented programmes and projects that are not aligned or contributing to the vision of a municipality.

At the core of the system of local government is the ability of a municipality to coordinate and integrate programmes of other government spheres and sectors implemented in their space. This role is very critical given that all government programmes and services are delivered in municipal space. In this regard, the integrated development planning process becomes a vehicle to facilitate integrated development and ensure that local government outcomes contained in the White Paper on Local Government are attained.

The approaches and plans to achieve these outcomes are contained in various national and provincial legislations and policy frameworks. National departments, through legislation and policies, express government priorities, strategies, plans and programmes. The legislation and policies also require municipalities to develop sector-specific plans to guide the rendering of certain services. For the purpose of this framework these sector plans are grouped into two main categories, namely sector plans providing overall development vision of the municipality and sector plans that are service oriented.

8.2 Sector Plans providing for overall development of the municipality

Most of these sector plans provide socio-economic vision and transformation vision of the municipality-they are mandatoryas required by the Municipal Systems Act 32 of 2000. In terms of the Municipal Systems Act, 32 of 2000 the following sector plans must be part of the Integrated Development Plan:

- Spatial Development Framework;
- Local Economic Development Plan;
- Disaster Management Plan;
- Institutional Plan; and
- Financial Plan.

Although the Municipal systems act, 32 of 2000 mandates the inclusion of these plans in the Integrated Development Plan, one of the challenges is that the relationship among these plans is not clearly defined. This has resulted to some municipalities viewing them as attachments to the Integrated Development Plans as opposed to being an integral component of the Integrated Development Plans.

8.3 Sector Plans provided for and regulated by Sector Specific Legislation and Policies

Various national legislations and policies provide for the development of service delivery related sector plans to regulate and guide the delivery of certain services in municipalities. These plans include amongst others:

- Water Services Development Plan;
- Spatial Development Framework;
- Land Use Scheme;
- Precinct Plan;
- Integrated Waste Management Plan;
- Integrated Transport Plan;
- Integrated Human Settlement Plan;
- Integrated Energy Plan;
- Sport and Recreation Plan;
- Integrated HIV/AIDS Plan;
- Integrated Gender Equity Plan;
- Migration Integrated Development Plan; and
- Covid-19 Impact Management Plan

- Environmental Management Plan
- Sport & Recreation Facilities Management Plan
- Tree Management Policy
- Air Quality Management Plan
- Disaster Plan
- Security Master Plan

During this phase of the Integrated Development Plan formulation, true meaning is given to the process of integrated development planning. With the designed projects for implementation in mind, the integration phase aims to align these different project proposals firstly with specific deliverables from the Integrated Development Plan formulation and secondly with certain legal requirements. More specifically, the projects must be aligned with the agreed objectives and strategies to ensure transparency as well as with the available financial and institutional resources to ensure implementation.

Furthermore, the projects also need to be aligned with national and provincial legal requirements to ensure uniformity and compatibility with government strategies and programmes. The National and Provincial Planning and Development Fora played a crucial role in aligning the IDP's and the National and Provincial development plans and strategies

Instead of arriving at a simplified "to do" list for the next financial year, the aim is to formulate a set of consolidated and integrated programmes for implementation, specifically focusing on contents, location, timing, and responsibilities of key activities. The integration requirements are divided into three broad categories namely:

- Integrated sector programmes;
- Internal planning programmes; and
- External policy guideline requirements

Integrated sector programmes form the basis for preparing of budgets and future sectoral business plans. From the project planning and design sheets it was possible to compile a list of sector specific projects from the multi-sectoral Integrated Development Plan projects. The sectoral programmes to projects representing both sector components as well as the following directorates are within the municipality:

- (a) Office of the Office of the Municipal
- (b) Directorate Strategic Support Services
- (c) Directorate Infrastructure
- (d) Directorate Corporate Services
- (e) Directorate Local Economic Development and Support Services
- (f) Directorate Finance Services
- (g) Directorate Community Services

It is important to note that these programmes do not only make provision for Integrated Development Plan related projects but also other project costs and activities to create a comprehensive picture for budgeting purposes.

8.4 Current Status of Internal Planning Programmes

To set up close links between planning and budgeting as well as between planning and implementation, several internal planning programmes are required. These plans, however, do not only serve as a framework for managing finances, but it also sets the groundwork for regular management information in respect of monitoring progress and performance. Finally, it also demonstrates compliance of the Integrated Development Plan with spatial principles and strategies, and which serves as a basis for spatial coordination of activities and for land use management decisions. The status and annexure numbers of the relevant internal planning programmes is indicated in the table below:

8.4.1 Current status of internal planning programmes

Below is the status of all the sector plans in the municipality

Plans	Current Status	
Long-Term Planning		
Water and Sanitation Master Plan	Draft needs to be updated (Developed by Housing Development Agency)	
Energy Master Plan	Currently being developed by HDA	
Roads and Transport Master Plan	Rural Roads Asset Management System reports developed by the district need to be adopted, item for section 80 is currently being drafted	
Land Use Scheme	Up to date	
Climate Change Adaptation Plan	Not in place	
Stormwater Master Plan	Not in place	
Open Space Master Plan	Not in place	
Environmental Management Plan	Draft ready to serve before council	
Solid Waste Master Plan	Need to be developed	
Facility Master Plan	Not in place	

Plans	Current Status
Infrastructure Asset Management Plan	Not in place
Air Quality Management Plan	Needs to be developed
Medium-Term Planning	
Spatial Development Framework	Under review and is 90% complete
Water Services Development Plan	Needs to be reviewed
Integrated Transport Plan	Developed by province and need approval by council
Integrated Waste Management Plan	Draft ready to serve before Council
Integrated Human Settlement Plan	Up to date
Energy Conservation Strategy	Not in place
Water Demand Strategy	Not in place
Workplace Skills Plan	Updated copy annexed to IDP
Employment Equity Plan	Not in place
Financial Plan	Updated and integrated in this document
Capital Investment Plan	Integrated onto the document
Institutional Plan	Not in place
Pavement Management Plan	Not in place
Rural Roads Assets Management Systems	Draft Developed by district
Operational Plan	Being developed
Procurement Plans	Not in place
Precinct Plans	Available for Masimong/Bronville area, Merrriespruit hostel area and Virginia
	core area
HIV/Aids Plan	Not in place
Performance Management Framework	Needs to be Reviewed
Fleet Management Plan	Needs to be developed
Fraud Response Plan	Needs to be developed

8.5 External Policy Guidelines requirements

To complete the integration phase of the Integrated Development Plan, it is necessary to check consistency with policy guidelines of certain cross-cutting dimensions. This requires the formulation of several programmes which assess the effect or impact of project proposals in relation to poverty reduction and gender equity, environmental practices, economic development, and employment generation, the prevention and spreading of HIV / AIDS as well as the prevention of the scourge of the COVID-19 Pandemic. The status and annexure numbers of the relevant external policy and guideline programmes is indicated in the table below.

8.5.1 Current Status of External Policy Guidelines Programmes

External Policy Guideline Requirements	Current Status
Not in place, need to be developed and approved by council	

9 Section I-Approval, Adoption and Publication

9.1 Introduction

This document contains the draft Integrated Development Plan 2022/2023 of the municipality and was formulated over a period of nine months, taking into consideration the views and aspirations of the entire community. The draft Integrated Development Plan provides the foundation for development and will form the basis of the planning process for the next two years until 2024.

9.2 Adoption

The draft Integrated Development Plan must by law be adopted by a municipal council within ninety days before the start of the new financial year. The adoption must be resolved by a full council in a meeting which is open for the public and the media.

9.3 Invitation for Comments

To ensure transparency of the integrated development plan process everybody is given the chance to raise concerns regarding the contents of the draft Integrated Development Plan 2022/2023 for a period of twenty-one days. All national and provincial departments are firstly given a chance to assess the viability and feasibility of project proposals from a technical perspective. More specifically, the spheres of government are responsible for checking the compliance of the draft IntegratedDevelopment Plan in relation to legal and policy requirements, as well as to ensure vertical coordination and sector.

Since the operational activities of the local municipality will have a certain effect and possible impact on surrounding areas, adjacent local and district municipalities are also given the opportunity to raise any concerns in respect of possible contradicting types of development and to ensure the alignment of Integrated Development Plans. This exercise will be conducted through the district IDP forum

Finally, all residents and stakeholders will also be given the opportunity to comment on the contents of the draft Integrated Development Plan 2022/2023, as they are directly affected. The approved draft IDP 2022/2023 will be advertised in local newspapers and all concerned parties will be given a period of 21 days in which inputs can be made and integrated into the document

9.4 Approval

After all the comments are incorporated in the final Integrated Development Plan 2022/2023 document, the Council would approve the document. The approved document will be submitted to the Member of the Executive Council: Corporate Governance and Traditional Affairs in the Free State, as required by the Municipal Systems Act, 32 of 2000. The final Integrated Development Plan 2022/2023, together with all the appendices, annexures, and the Budget 2022/2023-2024/2025, as required by legislation will be adopted by Council on the 31/05/2022.

ANNEXURES

Local Economic Development Strategy
Spatial Development Framework
Human Settlement Plan
Work Skills Plan
Communication and Media Policy
Communication Strategy
Water and Sanitation Infrastructure Master Plan
Integrated Waste Management Plan
Environmental Management Plan

CONTACT DETAILS

OFFICE OF THE MUNICIPAL MANAGER
STRATEGIC SUPPORT SERVICES DIRECTORATE
INTEGRATED DEVELOPMENT PLAN DIVISION
ROOM NUMBER 312
MATJHABENG LOCAL MUNICIPALITY
MAIN BUILDING
CNR-STATE WAY AND RYK STREETS
WELKOM
9460